
Generic Process

Document







Copyright 2020 Kaniklides Scanning Services. All rights reserved.

REPUBLIC OF CYPRUS

MINISTRY OF AGRICULTURE AND NATURAL RESOURCES

ANNUAL REPORT

OF THE

DEPARTMENT OF WATER DEVELOPMENT

FOR THE YEAR

1969

Ву

C.A.C. KONTEATIS
Director
of the Department of Water Development

CONVERSION TABLE

One Meter = 3,281 feet

One Kilometer = 3281 feet or

0,621 Statute mile

One Millimeter = 0.039 Inches

One Square Kilometer = 0.386 Square Statute

mile

One cubic meter per second = 35.315 cubic feet per second

One Liter = 0.224 gallon


TABLE OF CONTENTS

		Page
	Conversion Table	2
	Photographs	7
I.	GENERAL	9
	Departmental Organization	9
	Organization Chart	10
	Organization Chart W D.D.	11
	Appointments	. 12
	Resignations	13
	Scholarships - Fellowships	13
	Participation to Conferences	13
	Foreign Experts and Technical Assistance	14
	Water Resources and Utilization Special Fund Project (C.W.P.P.)	15
	British Technical Assistance	16
	Cyprus National Inter-Departmental/ Departmental Committees:-	
	International Hydrological Decade	17
	International Commission on large dams	18
	Information on Dams	19
	International Commission on Irrigation and Drainage	21
	International Water Supply Association	22

	Page
Inter-Departmental Co-Ordination Committee	23
Water Resources	23
Planning and Design of Projects	24
Construction of Projects	25
	2)
Operation and Maintenance of Projects	27
Finance and Expenditure	28
List of Senior Technical Staff	30
Technical Staff of W.D.D.	4
on 31.12.69	32
Publications	52
Photographs	54
II, DIVISION OF WATER RESOURCES	
by C.S. Lytras, Asst Director & D. Kypris Head of Division	55
Prospecting Drilling	55
Drilling Costs	55
Surface Hydrology Work:	(3
Meteorological Notes	61
Isohyetal Map of Rainfall 1/10/68 - 30/9/69	62
Incidence of Rainfall	63
Annual Average Rainfall of Cyprus 1916 - 1969	64
Flood Discharges	65
Stream (River) Discharges	71

	Page
Spring Discharges	73
Chemical Analyses	73
Bacteriological Analyses	74
Photographs	76
Ground Hydrology Work	77
Map showing the Hydrological Survey areas	78
Map showing the Water Conservation Areas	80
Special Hydrological Studies	82
Engineering Geology	82
Photographs	84
III, DIVISION OF PLANNING	90
by C.C. Artemis, Mond of Tivision	85
General investigations	85
Soils laboratory	90
Concrete laboratory	90
Photographs	93
IV. DIVISION OF DESIGN by K.C. Hassabis, Head of Division	94
Design Work	94
Drawing office work	98
	107
Topography Branch	
Photographs	109

		Page
V	DIVISION OF CONSTRUCTION by H P. Karakannas, Head of Division	. 110
	Domestic Water Supply Schemes	114
	Irrigation Schemes	119
	Recharge Schemes	120
	Restoration of Flood damages	124
	Major Projects	126
	Workshop	128
	Photographs	132
	Special Construction Report on Famagusta Water Supply Project.	
	by C. Andreou, Resident Engineer	133
VI.	DIVISION OF MAINTENANCE AND OPERATION	
	by K.C. Hassabis, Head of Division	139
	Maintenance of Major Irrigation Projects	139
	Domestic Water Supply Branch-	
	Management of Domestic Water Supplies under the provisions of Law cap. 350	151
/IΙ.	DIVISION OF SMALL PROJECTS PLANNING	
	by P. Pantelides, Head of Division	154
	Minor Irrigation Schemes	156
	Recharge and river draining schemes	165



Famagusta Water Supply Project
Unloading of Asbestos Cement pipes to be used for the main conveyor from Vasilikos Area to Famagusta.



Famagusta Water Supply Project
Inauguration of the Khirokitia Phrenaros pipeline by the Minister of Agriculture and Natural Resources Mr. G. Tombazos on the 30th December 1969.

I. GENERAL

1.1 Introduction

The Department of Water Development is one of the Departments of the Ministry of Agriculture and Natural Resources and is responsible for the Government's overall-policy water resources, planning, design and construction including all engineering hydrological and geological aspects of all types of water development projects on the Island. It also contributes towards the management of water resources and water development projects together with other interested Ministries and Departments. Such water development projects include domestic water supplies, irrigation and drainage projects, flood protection works, protection works against pollution of water resources, groundwater recharge works and other relevant works. Soil Conservation and agricultural problems involved in the economic use of water are responsibilities of the Department of Agriculture. The Government institutional set up for water resources conservation and development and the role of the Department of Water Development is shown on page: 10. This institutional set up and the water legislation are being reviewed through the studies of the United Nations Special Fund Project (CWPP), and it is hoped that a report will be submitted in 1970. A basis for this study will be the already submitted report by FAO on Cyprus Water Legislation dated October 1962.

1.2 Departmental Organization

The Departmental organization is shown on page 11 and is made up of :-

1.2.1 Division of Water Resources

This Division groups together all services required for the collection of hydrological and hydrogeological data whether groundwater or surface water, drilling works, control of groundwater extraction and engineering geology problems as connected with the planning and execution of water work projects.

1.2.2 Division of Planning

This Division deals with the preparation of reconnaissance and feasibility studies prior to the detailed design of such projects. The works for planning include field investigations for hydraulic structures, laboratory testing for these structures, water use studies, hydrological evaluations, evaluation of benefits, techno-economic studies, as well as, engineering geology problems, as connected with foundations.

1.2.3 Division of Design

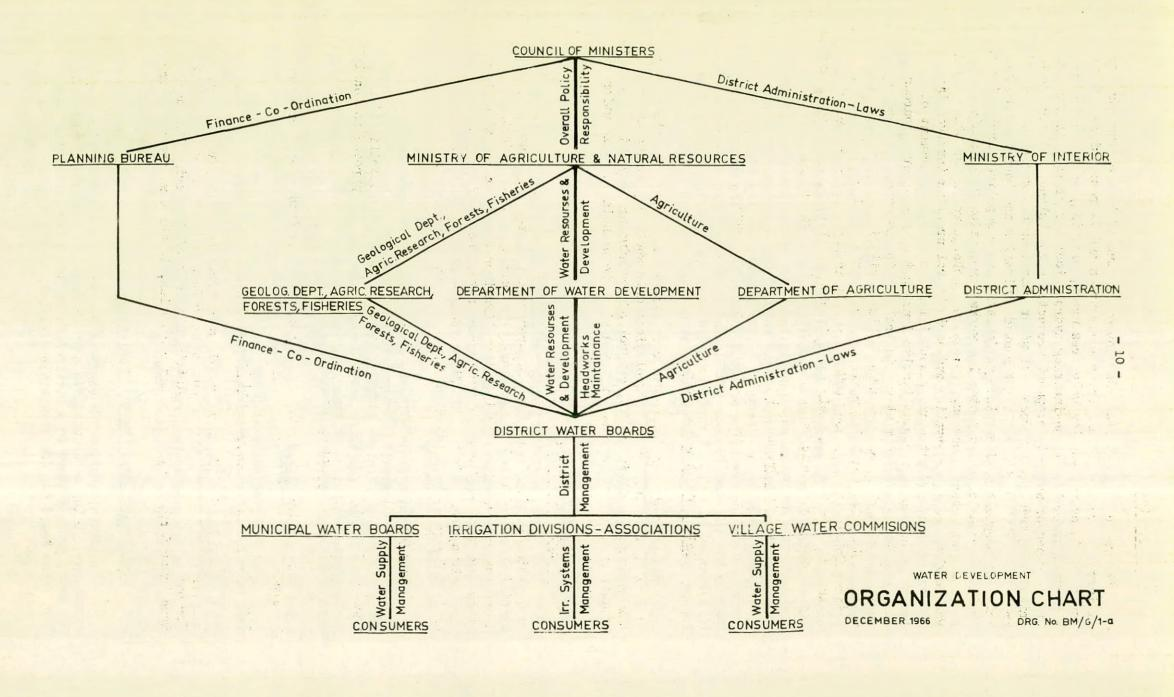
This Division deals with the detailed design and specification work required for major projects after they have been approved as feasible.

1.2.4 Division of Construction

This Division deals with all construction work whether carried out by direct labour or through contract.

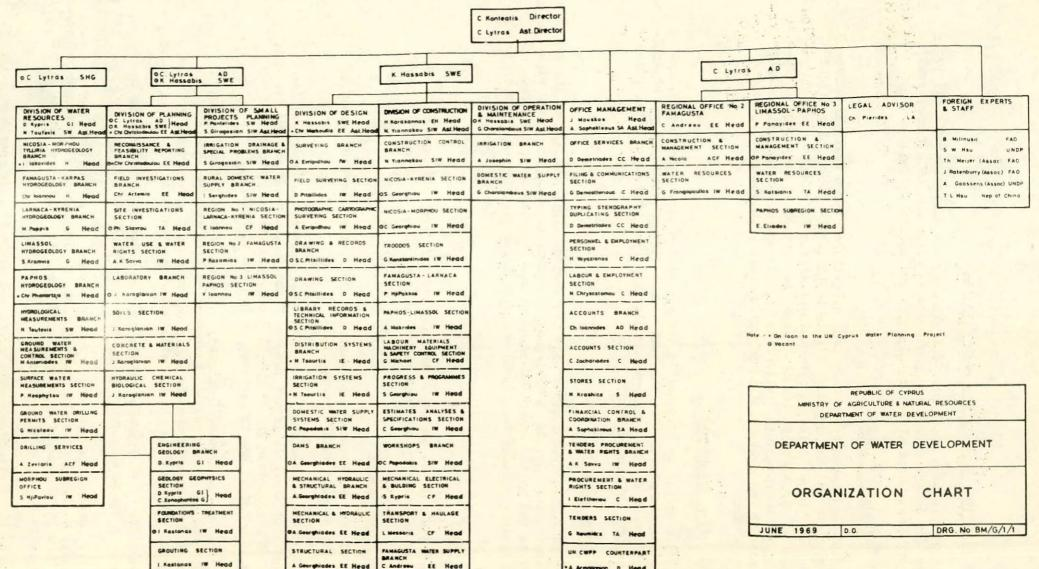
1.2. Division of Operation and Maintenance

This division gives the services required for the operation and maintenance of the major projects such as dems and town water supplies. For every project there is a District Water Board for Irrigation or a Town Water Board for domestic water supplies, to which we are a member.



- 2

3



1.2.6 Division of Small Projects Planning

This Division deals with the planning and designing of small irrigation and domestic water supply projects which are of a rather routine nature and do not need elaborate planning and design procedures.

1.2.7 Regional Offices

Two regional offices have been established: one regional office in Famagusta and one regional office in Limassol with a sub-regional office in Paphos. Also, a sub-regional office in Morphou has been established. In these regional offices the mainwork carried out is hydrological measurements, collection of data operation and maintenance of projects and control of construction work from the administrative point of view.

1.2.8 Office Management

This office is responsible for the office services, accounts, labour personnel and stores. At the same time a financial control and co-ordination branch is included which deals with financial aspects including the control of expenditure.

1.2.9 Legal Advisor

The Legal Advisor deals with the various legal problems of the Department which include water legislation, contractors, and water right problems and at the same time prepares new legislation as required. He also deals with important legal matters of the Ministry as a whole.

1.3 Staff

A list of the Senior Technical Staff is given on page 30. The numbers of staff by post are given on page 32.

1.3.1 Appointments

- 1.3.1.1 Mr. C. Lytras, Geologist 1st Grade, was appointed Assistant Director as from 1st February, 1969.
- 1.3.1.2 The contract of Mr. J. Mouscos, ex-Director-General of the Ministry of Agriculture and Natural Resources, who was engaged for Special Administrative and Financial duties for one year, expired on 15.9.1969 and it was not renewed at his own request.
- 1.3.1.3 Mr. D. Kypris, Geologist, attached to the Geological Survey Department as a counterpart in connection with the GroundWater and Mineral Resources Survey Projects, returned to the Department in July and took over as Head of the Water Resources Division.
- 1.3.1.4 Mr. S.C. Kramvis who was appointed Geologist in May was seconded to the Geological Survey Department as from June.
- 1.3.1.5 During the year under review Messrs. P.G. Panayides, Chr. Artemis, C. Nicolaides, Vl. Partassides, N. Stylianou, N. Demetriou and Miss St. HjiPavlou were appointed Executive Engineers and Mr. D. Patsalides was appointed Topographer Engineer.
- 1.3.1.6 Mr. S. Theodosiou was appointed Mechanical Engineer during the same year and took over charge of the Workshop of the Department.

1.3.2 Resignations, termination of engagement and transfers

The following staff resigned from the Department during the year.

- 1.3.2.1 Mr. N. Ioannides, Senior Water Engineer, gave his resignation for personal reasons and went to Denver Colorado, U.S.A. where he settled. Mr. Ioannides worked with us usefully for about nine years and he had specialized in Engineering Geological problems. He was the Head of the Division of Planning and his departure left a vacancy.
- 1.3.2.2 Miss St. HjiPavlou Ex-Engineer to take private consulting work in Nicosia.
- 1.3.2.3 Mr. A. Georghiou Ex-Engineer to take up work in the U.K.
- 1.3.2.4 Mr. A. Tymvios Ex-Engineer to take up work with Joannou and Paraskevaides Contractors in Libya.
- 1.3.2.5 Mr. A. Bayada Ex-Engineer to take up private work in Nicosia.
- 1.3.2.6 Mr. P. Panayides was transferred to Limassol and took over charge of the Limassol Regional Office in June.
- 1.3.2.7 Mr. Tieh Liang Hsu, Expert Engineer Geologist under bilateral agreement with the Republic of China since September 1967, left Cyprus, his contract having expired in September, 1969.
- 1.3.2.8 Mr. Theodor Meyer, United Nations Associate Expert Engineer, left in November 1969 at the expiration of his contract

1.3.3 Scholarships - Fellowships

- 1.3.3.1 Mr. A.P. Georghiades, Executive Engineer who was granted a 12 months scholarship by the British Government to attenda M.Sc. Course in Materials and Construction Management at Birmingham University left Cyprus in September 1969.
- 1.3.3.2 Mr. P. Makkoulas, Technical Assistant left Cyprus for the United Kingdom in August 1969 having been granted a 9 months scholar-ship under the British Government's Technical Assistance Programme in Soil Testing, to be carried out in the Laboratories of the Contractor George Wimpey & Co.
- 1.3.3.3 Mr. P. Alexandrou, Technical Assistant, has been offered a 6 months fellowship by the United Nations Food and Agriculture Organization in Hydrometeorology tenable in Israel and left Cyprus in December.

1.3.4 Participation to Conferences and Seminars - Visits abroad

- 1.3.4.1 Mr. C. Konteatis, Director, participated in the 37th Executive Council Meeting of the International Commission on Large Dams which was held in Warsaw Poland between the 8th and 10th of September 1969 and during which Cyprus was elected as a Member of this Organization.
- 1.3.4.2 Mr. K. Hassabis, Senior Engineer, participated in the Inter Regional Seminar on Flood Damage Prevention Measures and Management held in Tbilisi, Georgia Russia, between the 25th September and 18th October 1969.
- 1.3.4.3 Mr. Konteatis and Mr. Karakannas, Engineer Hydrologist, visited the Italit Asbestos cement pressure pipe factory in Naples between the 15th and the 18th May to inspect the manufacturing and supply procedures for the Famagusta Water Supply scheme.

- 1.3.4.4. Mr. Hassabis, Senior Engineer and Mr. Andreou, Executive Engineer, visited the Dalmajia Asbestos Cement pressure pipe factory in Split Yogoslavia between the 23rd and the 28th June in connection with the Famagusta Water Supply pipes, manufacturing and supply.
- 1.3.4.5 Mr. Hassabis visited the Italit Asbestos Cement pressure pipe factories in Naples and Genova between the 29th June and the 3rd of July in connection with the Famagusta Water Supply pipes manufacturing and supply.

1.4 Foreign Experts and Technical Assistance

1.4.1 Foreign Staff ---

- 1.4.1.1 Mr. B. Millinusic FAO Senior Irrigation Engineer continued his useful work with us through the year. He helped in major construction work such as the Famagusta Water Supply Scheme. Furthermore he spent a lot of his time in planning work in connection with the studies of the CWPP, being given special duties for this work from FAO Rome.
- 1.4.1.2 Mr. S. Hsu UNDP Dams Expert continued his services with us throughout the year being mainly occupied with Dam Design work such as, the Lefkara Dam for Famagusta Water Supply, the Massari and Palechori proposed Dams and dams maintenance works.
- 1.4.1.3 Mr. A.H. Goossens from Belgium Associate Expert UNDP worked with us doing mainly investigation works for major projects.
- 1.4.1.4 Mr. Rattenbury from the U.K. Associate Expert UNDP worked with us on the Famagusta Water Supply construction works.

1.4.2 Technical Assistance

The following technical assistance from abroad continued throughout the year as follows:-

1.4.2.1 United Nations Special Fund Project for Groundwater and Mineral Resources (GWMRP)

This Project which started in December 1962 has been completed during 1969, that is to say after 7 years of work. According to the communique issued on 21st November 1962, "the main purpose of this survey was to assess the mineral reserves and groundwater resources in different areas, by means of geological and geophysical exploration while strengthening the Geological Survey Department, and the drilling section of the W.D.D. through the training of local staff in the use of modern investigation techniques".

The groundwater investigation would have covered selected zones covering 1250 sq. miles extending mainly over the eastern and more populated part of the Island where the water supply was difficult.

The main hydrogeological work was sub-contracted to TAHAL consulting engineers of Israel, who submitted their final report in April 1969. Together with the final report, 13 other reports were prepared by TAHAL for 13 different aquifers of the Island. It has been estimated by TAHAL that the average annual water crop of Cyprus is about 1300 mil.cu.m. of which about 350 are groundwater and 950 are surface water. It is stated, however that the question of the amount that could ultimately be made available for use is subject to physical, technical and economical constraints. These quantities are far in excess of what we think could be possibly exploited

at present. It is also estimated that 30% of the total groundwater replenishment goes to recharge the 3 main aquifers, that of western Nesaoria that of south eastern Mesaoria and that of the Akrotiri peninsula, all of which are over exploited. In the report recommendations are given for additional prospecting for groundwater, for the utilization of surface flows through the construction of dams, for model studies to be made of groundwater management schemes, for the application of isotope methods in determining the parameters of the groundwater flow, systematic data collection and record keeping.

1.4.2.2 Water Resources and Utilization Special Fund Project (CWPP)

This Project which was scheduled to be completed by December 1969 has been extended due to many unforeseen difficulties which cropped up for completion in 1970. Work has been continued on all fields such as hydrology, agriculture, engineering and economics. During the year the services of a Project Manager and Deputy Project Manager, a senior engineer, senior hydrologist, an assistant hydrologist, an irrigation expert, an agricultural economist an economist and two associate experts were provided by FAO. At the same time the Government contributed at least one counterpart for each of the experts as well as a big number of technical and clerical staff and other services. The sub-contractor for the Paphos Feasibility Study, T. Ingledow of Canada continued their work through the year. Many damsites in Paphos have been studied and all the site investigations and laboratory tests were carried out by the Department's equipment and staff. A lot of work was done using computers. The new computer centre C.C. Ltd., has been proved to be more suitable for our work than that of the Bank of Cyprus. Furthermore, two electronic calculating machines were sent to us from FAO for expediting calculation works. rious special consultants came from FAO during the year for supervising the work in the fields of engineering, geology, farm management, land tenure, hydrology and computer studies. Furthermore, a FAO/IBRD mission came to Cyprus to assess the progress of the Paphos Feasibility Study.

In the course of the year a request was drawn up to the UNDP for Feasibility Studies in the 2 regions, the Morphou/Tylliria and the Limassol/Akrotiri. This report which was prepared in May 1969 and was sent to the UNDP for approval, was drawn up in accordance with the requirements of the CWPP for indicating the important areas for Feasibility Studies to be undertaken, similar to that of the Paphos Feasibility.

In the case of the Morphou/Tylliria Project this will include the study for the water utilization in the local catchments involved and the conveyance of the surplus water towards the Morphou plains, in order to satisfy the deficiency from pumpage and for future extensions in irrigation and the domestic water supply of Nicosia.

In the case of the Limassol/Akrotiri proposed project this involves the study for the utilization of the water resources of the Kouris river, the inter-connection of the proposed Kouris dam with the existing Polemidhia dam distribution systems and the integration with the grounwater resources of the region for the irrigation of the Akrotiri peninsula. Such studies will also reveal the possibility for any surplus of water from this region to be diverted towards Famagusta. Such surplus may be due to land, labour and farmer's interest constraints. Later on in the year it was considered with the consent of the UNDP and the Ministry of Overseas Development that we could more readily get assistance for the Limassol/Akrotiri project under the British Technical Assistance scheme and a request was made to the Fritish High Commissioner.

1.4.2.3. British Technical Assistance

Assistance was given by the Ministry of Overseas Development for 4 main projects:

1.4.2.3.1 Famagusta water supply, Hydrological and drilling explorations

For this study the consultant geologist Dr. Dixey paid two visits in connection with the hydrological and drilling explorations in the Vasili-kos, Psematismenos and Khirokitia aquifers. Dr. Dixey submitted his final report on the investigations in July 1969. During the investigations 14 production boreholes were drilled. The main supplies for yielding good quality water for domestic purposes have been obtained from the Pakhna sandstone aquifer and from the Vasilikos river alluvial aquifers. The Pakhna sandstone which is mostly exposed in a narrow zone along the Maroni river bed near Khirokitia has an area of about 10 sq. km and has been estimated that the aquifer is recharged by approximately 3 million cu.m. per year for the year 1967-69, and has a storage of 20 million cu.m. The quality of the water from this sandstone is quite satisfactory with chlorine and sulphate contents of 100-110 p.p.m. and 165 - 290 p.p.m. respectively.

The Vasilikos alluvial aquifer is estimated to have an annual recharge of about ½ million cu.m. and a storage of about 1 million cu.m. The investigations covered also the gypsum aquifers of the Pakhna Formation and the chalks of the Lapithos Formation. However, the former yields hard water and the latter contains quantities of salts which are unacceptable for drinking purposes.

1.4.2.3.2 Famagusta Water Supply Engineering Works

Throughout the year we received advice from time to time from Howard Humphreys of the U.K. in connection with the engineering works for Famagusta, such as for the pumping installations the main coveyor pipeline, storage reservoirs investigations on the proposed dams and for the water treatment plant. The main advice of the firm was their final outline of the report on the Famagusta Water Supply, Lefkara dam dated December 1969. This involves a major rockfill dam which will be of the order of 60 metres high above riverbed of 800 000 cu.m. fill, and would have a storage capacity of about 17 mill.cu.m. which under multi-annual operation will be capable of maintaining a supply to Famagusta of 5.2. mill.cu.m. of water annually. This dam when built will be the largest in Cyprus both in capacity, volume of fill and in height.

1.4.2.3.3 Sandeman-Kennard and Partners inspection and reporting on the special problems of some of our dams

A visit was paid in May 1969 by professor N.R. Morgenstern and Mr. M.F. Kennard, for inspection of the problems on the Yermasoyia, Polemidhia, Mavrokolymbos and Kalopanayiotis dams. The inspection on Yermasoyia revealed a satisfactory completion of both the chemicals grouted alluvial river bed and the grouting of the sandstone abutments on either side: Regarding the Polemidhia dam a decision was taken to go ahead with the extension of the grout curtain as completed by Soil Mechanics Ltd., under the main Mowlem and Ridgeways contract. The extension decided started in 1969 under direct control and supervision of the Department. The observation of Mavrokolymbos dam regarding the movement of the clay and superficial deposits in the reservoir area was done through the numerous piezometers previously established. It was obvious that during the year movements of all the slip masses have been generated, but these movements are generally selfstabilising and do not constitute a threat to the capacity of the reservoir. It was considered that no further remedial measures were necessary at present, but that it was necessary to continue

the observations on the piezometric levels and on the horizontal and vertical displacements of the markers. Regarding the big crack which appeared above the Kalopanayiotis dam reservoir it was concluded that in order to maintain the stability of the hillside the dam should be empty during winter time so that the hill side could freely drain during the rainy season. The surface drainage to divert as much as possible of the runoff reaching the affected hillside has been completed. The observation for displacement of the hillside and the dam are being continued.

1.4.2.3.4 Kyrenia limestone, Hydrological Studies and Drilling Explorations

During the year we started a new project with the help of Dr. Dixey in respect of hydrogeological and drilling works on the Kyrenia limestone. This region has in the past been studied by a German hydrogeological team and by the Ground Water and Mineral Resources Project. However, due to the importance of this aquifer it was decided to go ahead with supplementing those studies and drilling production boreholes for specific domestic water supply schemes in this region. 5 drilling rigs have been provided for this project in order to expedite the work. Some of these boreholes would reach a depth of 1000 ft. and the water may be struck as deep as 600 ft from the ground level taking up to 6 months for completion and could cost up to £4 000 each. A big number of boreholes is envisaged starting from Vasilia in the west, to Kantara on the east and the whole project may be of a duration of 2 - 3 years.

1,424 Water Use Project for Morphou and Akrotiri

In 1969 an IBRD team came to Cyprus to discuss with us the possibility of IBRD financing for the establishment of Irrigation Divisions, the application of efficient distribution systems in Morphou, and for the distribution of the Yermasoyia dam as well as for efficient irrigation systems to be applied in the Akrotiri peninsula. During these discussions the basis was laid for the preparation by the Government of a Feasibility Study for these two Projects to be submitted in 1970 to IBRD for financing purposes.

1.5 Cyprus National Inter-Departmental/Departmental Committees

1.5.1 International Hydrological Decade:-

This committee which was established on 19th August, 1969, for U.N.E.S.C.O.'s Hydrological Decade (1965-1974) and which is made up of :-

Chairman Mr. C.A.C. Konteatis

Director

Water Development Department

Secretary Mr. N Chr. Toufexis

Asst Head of Water Resources Division

Members Mr. Y HjiStavrinou

Director

Geological Survey Department

Mr. A. Papasolomondos

Director

Agricultural Department

Dr. Th. Christou Director Agricultural Research Institute.

Mr. A. Polykarpou Director Forest Department

Mr. Cl. Philaniotis Asst Meteorologist Meteorological Office.

met on the 4th July, 1969, in the Library of the Water Development Department and prepared the following Programme for the second part of the Decade 1970-1974:-

- 1.5.1.1 Use of electronic computers in analysing and processing of hydrological data. Purchase of a fluorometer for the measurement of discharge using the dye dilution method.
- 1.5.1.2 Establishment of a second network in the Vasilikos river basin to study both Surface Water and groundwater and the interactions between the two.
- 1.5.1.3 Research on hydrological systems.
- 1.5.1.4 Undertake research in two small neighbouring basins, one forested and the other bare, with similar geologic conditions on water yield and its distribution in time.
- 1.5,1.5 Research on specific Hydrological problems
- 1.5.1.6 Research on deep percolation of precipitation and irrigation water.
- 1.5.1.7 Sediment (Suspended and bed load) transportation by Streams especially during floods of exceptional magnitude and duration.
- 1.5.1.8 Artificial recharge

1.5.2 International Commission on Large Dams

The Cyprus National Committee on Large Dams was unanimously elected a member of the International Commission at the 37th Executive Council Meeting of the ICOLD held in Warsaw, Poland on September, 8th-10th 1969.

The National Committee was represented at the 37th Executive Council meeting by its Chairman, Mr. C.A.C. Konteatis and by Civil Engineer Mr. A. Papadopoulos of Limassol ex-Minister of Communications and Works.

The Committee is at present composed of the following members :-

Chairman Mr. C.A.C. Konteatis

Director of the Water Development Department

Secretary Mr. C.C. Artemis

Executive Engineer
Division of Planning

Members Mr. K. Hassabis

Head of the Division of

Design, Water Development Department.

	(1) FILE RO.	(5)	(3)	(4)	(5) LOCATION	(6)	(7)	(8)	. (9) E 1 3 3 1	(10)	(11)	(15)	(15) CAPACITY	(14)	(15)	(16)	(;7)	(18)	(:5)	
	10.	MARK OF DAN	COMP-	RIVER	KEARES*	STATE CRAINT (R BRAITVALLE ST	TITE	ARCVE LOWEST POUNDATION	PO NO- ATION TO CUT-CUT	ANGVS GROUND LEVEL	OF	OF DAM	NUSERVOIR	362	CAPACITY	OVER	ENGINEEZRING BY	COMPANY ST	REWARS	
			+1 0	elete catto whi	ch are not bein	& used :-		PERT	PEET	71301	PER	CURIC YARDS	CUBIC FEET	94	TO VO					T
1		YERMASOYIA	1968	YERMASOYL	LIMASSOL	LIMASSOL	E	162	51	110	965	650,000	480	1		GOVERNMENT	ENERGOPROJECT OF YUGCSLAVIA	CYBARCO OF CYPRUS		T
2		KALOPANAYIOTIS	1966	MARATHASA	NICOSIA	NICOSIA	E	129	44	85	450	200,000	14	1		GOVERNMENT	HOWARD HUMPHREYS	DEPARTMENT OF WATER DEVELOPMENT		1
3		MAVROKOLYMBOS	1966	MAYROKO- -LYMBOS	KTIMA	PAPHOS DISTRICT	E	153		133	600	350,000	77	1		GOVERNMENT	ENERGOPROJECT OF YUGOSLAVIA	CYBARCO OF CYPRUS		1
4		POMOS	1966	LIVADHI	KTIMA	PAPHOS DISTRICT	ER	126		106	560	200,000	30	1		POMOS IRRIGATION DIVISION	ENERGOPROJECT OF YUGOSLAVIA	MEDITERRANEAN CONSTRUCTORS GREECE G. P. ZACHARIADES CYPRUS		
5		AYIA MARINA	1965	XEROS	KTIMA	PAPHOS	R	108		100	380	80,000	11	1		AYIA MARINA IRRIGATION DIVISION	ENERGOPROJECT OF YUGOSLAVIA	MEDITERRANEAN CONSTRUCTORS GREECE G. P. ZACHARIADES CYPRUS		
6		POLEMIDHIA	1965	GARYLLIS	LIMASSOL	LIMASSOL	E	147	1	124	650	281,000	138	1		GOVERNMENT	ENERGOPROJECT OF YUGOSLAVIA	MOWLEM & RIDGWAY OF U.K.		1
7		AGROS	1964	KOURRIS	LIMASSOL	LIMASSOL DISTRICT	Ε	86		56	570	8 0,000	3.5	1		AGROS IRRIGATION DIVISION	DEPARTMENT OF WATER DEVELOPMENT	DEPARTMENT OF WATER DEVELOPMENT		
8		ARGAKA	1964	MAGOUNDA	KTIMA	PAPHOS DISTRICT	R	135		100	560	180,000	40	1		GOVERNMENT	HOWARD HUMPHREYS	MOWLEM & RIDGWAY OF U.K.		
9		LIOPETRI	1964	POTAMOS	FAMAGUSTA	FAMAGUSTA DISTRICT	Ε	60		48	1,800	65,000	12			LIOPETRI IRRIGATION DIVISION	DEPARTMENT OF WATER DEVELOPMENT	DEPARTMENT OF WATER DEVELOPMENT	GROUND WATER RECHARG	35
10		MIA MILIA	1964	PEDIEOS	NICOSIA	NICOSIA DISTRICT	E	71		50	415	70,000	12	I		MIA MILIA IRRIGATION DIVISION	DEPARTMENT OF WATER DEVELOPMEN	DEPARTMENT OF TWATER DEVELOPMENT		
::		OVGOS	1964	SERAKHIS	NICOSIA	NICOSIA DISTRICT	E	52		46	2,400	170,000	30	I		MORPHOU IRRIGATION DIVISION	DEPARTMENT OF WATER DEVELOPMENT	DEPARTMENT OF		
12		KITI	1964	TREMITHIOS	LARNACA	LARNACA	E	74		52	3 2 4 8	230000	57	1		GOVERNMENT	IL NUOVO CASTORO OF ITALY	DEPARTMENT OF WATER DEVELOPMENT		
		KANLI KEUY	1963	PEDIEOS	NICOSIA	NICOSIA	E	65		40	700	62,000	39	1		KANLI KEUY IRRIGATION DIVISION	DEPARTMENT OF WATER DEVELOPMENT	DEPARTMENT		
14		ATHALASSA	1962	PEDIEOS	NICOSIA	NICOSIA DISTRICT	Ε	60		42	1,370	135,000	28	F,1		GOVERNMENT	DEPARTMENT OF WATER DEVELOPMENT	DEPARTMENT		Section 1
15		GEUNYELI	1962	PEDIEOS	NICOSIA	NIC OSIA DISTRICT	Ε	59		53	655	66,000	37	1		GEUNYELI IRRIGATION DIVISION	DEPARTMENT OF WATER DEVELOPMENT	DEPARTMENT		
16		LEFKA	1962	MARATHAS	NICOSIA	NICOSIA DISTRICT	G	113		89	490	15,000	13	I		LEFKA IRRIGATION DIVISION	DEPARTMENT OF WATER DEVELOPMEN	DEPARTMENT		
17		MORPHOU	1962	SERAKHIS	NICOSIA	NICOSIA DISTRICT	E	51		39	4,500	197,000	61	I		MORPHOU IRRIGATION DIVISION	DEPARTMENT OF WATER DEVELOPMEN	DEPARTMENT	ALSO GROUND WATER RECHARGE	
18		PRODHROMOS	1962	DHIARIZOS	LIMASSOL	LIMASSOL DISTRICT	Ε	34		20	1,400	96,000	4	1		PRODHROMOS IRRIGATION DIVISION	DEPARTMENT OF WATER DEVELOPMENT	DEPARTMENT OF WATER DEVELOPMENT	RECTANGULAR RESERVOIL	R
19		TRIMIKLINI	1958	KOURRIS	LIMASSOL	LIMAS SOL DISTRICT	G	109		95	250	8,000	12	I		TRIMIKLINI IRRIGATION DIVISION	DEPARTMENT OF WATER DEVELOPMENT	DEPARTMENT OF WATER DEVELOPMENT		
20		PYRGOS	1957	KATOURIS	NICOSIA	NICOSIA DISTRICT	G	73		67	215	10,000	10	I		PYRGOS IRRIGATION DIVISION	DEPARTMENT OF WATER DEVELOPMENT	DEPARTMENT OF WATER DEVELOPMENT		
21		KANDOU	1956	KOURRIS	LIMASSOL	LIMASSOL DISTRICT	G	46		43	175	4,000	1.2	1		KANDOU IRRIGATION DIVISION	DEPARTMENT	DEPARTMENT OF TWATER DEVELOPMENT	MASONRY	1
22		PERAPEDHI	1956	KOURRIS	LIMASSOL	LIMASSOL DISTRICT	G	71		64	215	6,000	2	I		PERAPEDHI IRRIGATION DIVISION	DEPARTMENT OF WATER DEVELOPMENT	DEPARTMENT		
23	1	KAFIZES	1953	XEROS MORPHOL	NICOSIA	NICOSIA DISTRICT	G	77		54	90	9,000	4	I		LEFKA IRRIGATION DIVISION	DEPARTMENT	DEPARTMENT OF WATER DEVELOPMENT	MASONRY	

Mr. Y Zambarloukos Representative of the Association of Civil Engineers and Architects

Mr G Paraskevaides Representative of the Association of Contractors.

Since its election as a full member of the ICOLD the Cyprus National Committee has held two meetings at which matters of organization were mainly discussed but no technical sessions have yet been held. Once the Cyprus Section has been fully organized and a constitution adopted, it is intended to organize technical activities such as lectures by engineers, visits to construction sites etc

A comprehensive report on dams and associated works in Cyprus is at present being prepared by the Chairman of the National Committee, Mr. C.A.C. Konteatis, and it is hoped that it will be ready in 1971.

The table on page 19 gives important data of our main dams as compiled for the use of the ICOLD:

High the tracker of the spirit again to the first species against the

the mineral of a rest of the transactive to the content of Congress to a content of the content

The strong with a give to are at our or are the damp me

1.5 3 International Commission on Irrigation and Brainage

This Commission was set up in June 1950 with its headquarters in India (New Delhi). Cyprus became a participating country since 1954 and a National Committee was established in 1964. At present the Cyprus National Committee is composed of the following:-

Chairman Mr. C. A. C. Konteatis

Director, Water Development Department

Secretary Nr. N. Tsiourtis

Topographer Irrigation Engineer

Design Division.

Members Mr A. Papasolomontos

Director, Department of Agriculture.

Mr. A. Polykarpou

Director, Department of Forestry.

Mr Th Christou

Director, Agricultural Research Institute

In August 1969 a meeting of the committee was held at the Chairman's office. In that meeting all members were represented and the following decisions were taken:

- 1.5.3.1 To reorganize the committee so as to be able to be more active.
- 1.5 3.2 Mr. N. Tsiourtis was appointed as secretary of the committee.
- 1.5.3.3 Annual bulletin and publications of the I.C.I.D. of interest shall be distributed or circulated to the members.
- 1.5.3.4 It was finally decided, if that was approved by the Government, to be represented at the Twenty First Meeting of the International Executive Council to be held in Ankara, June 24 27 1970. Unfortunately this was turned down by the Government.

The main activities of the Cyprus National Committee are summarized below:-

- 1.5.3.5 A "Brief Note on the I.C.I.D." was prepared and circulated to its members. This presents the objectives and constitutional status of the Commission.
- 1.5.3.6 A paper of the "Objects and Activities of the I.C.I.D. from 1950 1969" was prepared and circulated to the members.
- 1.5.3.7 A list of all books bulletins and Reports related to the I.C.I.D. (all available in the library of the W.D.D.) was prepared and circulated to all members for their reference.
- 1.5.3.8 Finally the committee decided to invite the Minister of Agriculture and Natural Resources to address, through a written message to be published, the Twentieth anniversary of the I.C.I.D. and the Twenty fifth anniversary of the United Nations. The invitation was accepted by the Minister.

I.C.I.D. Activities.

In April, 1969, the Seventh Congress of the I.C.I D. was held, in Mexico City. During that meeting four questions were discussed. Cyprus was not represented in that meeting.

1.5 4 International Water Supply Associations

The first move towards the formation of the Association was made in 1949 and the constitution was adopted at the first meeting of the General Assembly held in Amsterdam on 22nd September 1949.

There are four categories of membership in the Association :-

- a) Corporate
- b) Associate
- c) Individual
- d) Honourary

The object of the Association is to establish an International body concerned with the public supply of water through pipes for domestic agricultural and industrial purposes.

To secure concentrated action in improving the knowledge of public water supplies, technical, legal and administrative:-

To secure a maximum exchange of information on research, methods of supply of water and to encourage intercourse and better understanding between men engaged in the public supply of water:

Until 1969, the Department of Water Development was an "Associate" member of the I.W.S.A.

At a meeting held on 18th December 1969, a National Committee was established and an application was lodged to the effect that Cyprus becomes a "Corporate" member of the Association.

The National Committee is made up of :-

Chairman Mr. C.A.C. Konteatis

Director of the Water Development Department.

Secretary Mr. G Haralambous Supt of Works,

Water Development Department.

Members Ministry of Interior

Water Board of Nicosia " " Limassol

" Famagusta

" Larnaca

The application will be placed before the meeting of the Executive Board of the Association to be held in Copenhagen on 9th April 1970 and if accepted the decision will then be placed before the next General Assembly of the Association which is to be held in September 1972 for formal notification:

So far it is known that the application for Cyprus becoming a "Corporate" member of the I.W.S.A. has been welcomed by the Secretary-General of the Association.

1.5.5 The Inter-Departmental Co-Or lination Committee

This committee is made up of the Director of Water Development as Chairman and of the Directors of the Departments of Agriculture, Forests and Geological Surveys as Members, and its task is to co-ordinate work in connection with the planning of major irrigation projects. The Committee met in February to discuss the Karavas proposed Dam which was finally decided to be abandoned for the time being as being uneconomic.

1.5.6 There are two Departmental Committees :-

1.5.6.1 Head of Divisions meetings

Four such meetings were held under the Chairmanship of the Director during the year to discuss problems related to the works, staff equipment and other matters

1.5.6.2 Engineers and Hydro-Geologists meetings

One meeting under the chairmanship of the Director was held in November and inaugurated these meetings which will be held from time to time to discuss problems of the qualified staff and the progress of the works undertaken by them.

1.6 Water Resources

During the year the rainfall throughout the Island was higher than normal having reached 760 mm on the average which is by 260 mm more than the last 50 years average which was 500 mm. This figure is by 50 mm higher than the second highest rainfall record since 1916 and which occured in 1929-30 hydrological year. River flows were also in general well above average, a lot of their flows having discharged to the sea, and our aquifers have been plentifully replenished. In spite of this abundance of rainfall last year the water table continued to decline especially in the aquifer of south-eastern Famagusta. The good rainfall of 1969 contributed in making the borehole owners more reluctant to accept the application of the special measures law and at the same time farmers increased the rate of illegal boring especially in the district of Famagusta. We regret to observe that the progress of the application of water meters in the main aquifers that of Morphou, and that of Akrotiri under the special measures law has not been at all satisfactory. A comparison with the previous, year 1968 in the 3 regions shows that :-

- (a) in Famagusta/Larnaca 364 water meters were installed in 1968 and 104 in 1969 having still another 2000 water meters to be installed;
- (b) in Morphou 199 water meters were installed in 1968, 198 in 1969, leaving 218 still to be installed;
- (c) in Akrotiri 322 were installed in 1968 and 33 in 1969, leaving 154 still to be installed.

It can be seen that although a good start has been made in 1968 the progress in 1969 cannot be considered satistactory especially in Famagusta and Akrotiri.

Futhermore the application of efficient systems of irrigation in these 3 areas in connection with the provision of the special measures law has not been satisfactory. The reasons are that :-

- (a) The Government did not take strong measures for the implimentation of the Law.
- (b) The farmers argue about the type of irrigation systems proposed to them.
- (c) The method of financing the irrigation systems and the provision for mortgaging land for the loan does not promote the application of these systems.

Once more I have to refer to the illegal drilling which has become a normal feature in the Famagusta district. This year occasionally illegal drilling has been observed in Morphou. Here I must put on record that in spite of the fact that members of the staff of the Department had twice after many days and nights watching for illegal drilling in Famagusta helped the Police to arrest two illegal drillers yet when they were brought before the Court they were sentenced in my opinion to an insignificant fine.

The hydrological observations on the numerous boreholes, springs and rivers on the Island is continued as usual and reports have been written about the flactuations of the water table quality of the aquifer and the river and spring flows. During the year another 4 measuring weirs with automatic recorders were built for measuring riverflows.

34 boreholes were drilled for finding water for domestic water supply and for irrigation purposes. Such boreholes were drilled in all districts and included boreholes for Famagusta water supply, boreholes on the Kyrenia limestone and in many other parts of the Island. Finally the Water Resources Division has been contributing to the work of the CWPP through the provision of counterpart staff and hydrological data.

1.7 Planning and Design of Projects

Our planning work this year was mainly for the CWPP as our counterpart contribution to the master plan studies and for the Paphos Feasibility work. Detailed investigations have been going on for the foundation conditions on several damsites especially in the Paphos rivers for work required for the Feasibility study. Important investigation works were also carried out for the building of the Hotel and Catering Institute, of the Ministry of Labour.

The detailed design work for the Famagusta water supply project was completed this year and enabled an early start for the construction.

Regarding the Palekhori dam for which investigations were carried out at the Sklidros site on the main river and at the Kambi site about a mile upstream in a tributary, it was concluded that the former site presents many engineering and geological problems such as a major fault zone which exists on the western abutment and badly weathered rock on both abutments reaching depths up to 12 meters. Furthermore, this site presents major problems on land slides and problems of leakage especially near the village of Apliki. Therefore, it was decided to build the dam on the Kambi site where sound diabase rock is exposed on all the site.

The final design for the Massari dam was completed last year.

This dam which is similar to that of Morphou is scheduled to be built on the permeable alluvial river bed of the Serakhis river upstream of the Massari bridge and has the main purpose of groundwater

replenishment through the reservoir base or through spreading grounds which are designed to be built along the river bed from the proposed dam reaching as far as the existing Morphou dam. Furthermore, this dam is required to supply water to the existing irrigation intakes of the beneficiaries downstream of the proposed dam. This dam with the relevant spreading grounds is considered to give a very important contribution to the replenishment of the Morphou aquifer. However, certain water rights problems involved, may take time to solve.

The investigation for Karavas dam has been completed and it was finally concluded that this dam would be un-economic to build, for it provides limited storage and on the other hand considerable expenditure is required because of adverse geological conditions such as the eastern abutment which is formed of conglomeratic material which could be too costly to make water tight.

Our recommendations for Yermasoyia distribution system have been right from the beginning to convey water from the Yermasoyia dam to the Akrotiri peninsula where there is a great potential of land resources for the use of this water. However, the Department was requested to supply many alternative solutions, which in the course of the year has been done, and it is hoped that it will be possible for the Government to approve the scheme for the distribution of the Yermasoyia Dam water next year.

Other design work for major projects has been done during the year such as for a typical earth reservoir at Kyperounda, for an extension of the distribution system of Kiti dam, and for the design of the distribution system of the Argaka-Magounda dam.

1.8 Construction of Projects

During the year, 198 schemes were under construction for irrigation, domestic water supply and flood protection purposes.

By far the largest project was the Famagusta Water Supply on which an amount of £869 000 was spent during the year. The construction of this project started early in 1969, and included:-

- 1.8.1 The Pumping installations on the Khirokitia and Vasilikos boro-holes.
- 1.8.2 The construction of the storage reservoir at Klirokitia and the necessary chlorination house.
- 1.8.3 The construction of the storage reservoir at Phrenaros.
- 1.8.4 The 305 mm diameter, 7300 meters long steel pipeline from the Vasilikos boreholes to the Khirokitia reservoir.
- 1.8.5 The 500 mm, 600 mm and 650 mm, asbestos cement pressure pipeline from the Khirokitia reservoir to the Phrenaros reservoir of a total length of 63 500 meters.
- 1.8.6 The break pressure tank at Alethriko.

This work which according to the original programme drawn up in 1966 were scheduled to be completed in 1969 and makes up the first phase for Famagusta Water Supply, was substantially completed by the end of the year and water was delivered to Famagusta as scheduled. An inauguration coremony of these works was held at Phrenaros on the 30th

December when the Minister of Agriculture opened the valve and connected the new supply to the existing town supply. This is considered to be a record in construction works in Cyprus for any single project constructed within one year.

Many other smaller schemes were constructed during the year such as:-

The Kythrea lower villages water supply scheme, supplying water to 7 villages in the area.

The Ayios Georgios - Klepini water supply scheme, supplying water to these two villages.

The Bellapais - Kazaphani water supply scheme, supplying water to these two villages.

The Vasillia regional village water supply scheme, supplying water to 9 regional villages in Kyrenia district.

The Morphou water supply.

During 1969, 86 small irrigation schemes were constructed at a total cost of about £300 000. The main projects were:-

Lining of canals in the Morphou area. Groundwater recharge projects in Morphou, Famagusta and Kyrenia, in the form of small dams.

Lining of canals in Kakopetria and other Solea villages.

A special feature of construction works during the year was the restoration of flood damages which resulted in many parts of the Island due to the heavy rainfall of the year. One of the most heavily affected areas was Kythrea whose water supply including that of the neighbouring villages was damaged. About £38 000 were made available by the Government to repair 41 affected irrigation schemes and 19 village water supply schemes all over the Island.

The grouting of the esstern soutment of the Polemidhia dam was started by the Department in autumn 1969 in order to complete the grout curtain undertaken by the contractors Mowlem and Richways some years ago.

The Morphou dam was raised by 4 ft. in 1969 in order to increase the capacity of the spillway.

The average number of labourers employed in the Department during 1969 was 1 438 as compared with 1 173 in 1968. 24.82% were classed as regulars whilst approximately 38.32% were skilled employees, 0.91% semi-skilled and 60.77% unskilled. 12.29% of the labourers employed were Turks.

The approximate monthly average of labourers engaged was as follows:-

January	1	178
February	1	249
March	1	316
April	1	407
May	1	503
June	1	634
July	1	788
August	1	706

 September
 1 503

 October
 1 367

 November
 1 416

 December
 1 193

 Average
 1 438

1.9 Operation and Maintenance of Projects

The difficulties with the satisfactory management of the major projects continued throughout the year

The water from the Polemidhia dam was not readily sold because the farmers at Akrotiri were reluctant to buy water mainly due to the availability of sufficient groundwater supply during the year due to the good rainfall.

No decision could be taken by the Government for the distribution of the Yermasoyia dam water.

Difficulties with the selling of the water of the Mavrokolymbos dam were encountered because of not having completed the distribution system due to the expectations for land consolidation in the village.

At Argaka dam the water was not sold satisfactorily because the people were unwilling to agree on the water rights they claimed from this river,

A hetter result was achieved in selling of the water from the Pomos and Ayia Marina dams in Tylliria.

At Kiti dam there is a good interest for purchase of the water but more lined canals should be made in order to save more water for selling.

Kalopanayiotis dam functions very satisfactorily and no problems have been encountered in selling the water.

The Syngrasi dam was very usefull this year in supplying water by pumping to the Lapathos aquifer for replenishment of the sand stone aquifer through borehole recharge. The records taken showed a good recovery of the water table due to the recharge.

Routine maintenance works were carried out by the Department on many of the dams.

The most important maintenance work was on the Trimiklini dam which was heavily silted up during the heavy floods of the year. The silt was mainly from the Asbestos Mines' fine wastes which were washed out from the Mine into the dam. The silt accumulated reached up to 60 ft. above river bed. Considerable efforts were made during the year which eventually were successful in washing this silt through the gallery of the dam.

Our contribution for the management of the Water Boards continued throughout the year by giving our advice and technical contribution to the various Water Boards. Furthermore, we have been running the Greater Nicosia Water Supply Scheme as previously. A report has been submitted to the Water Board and to the Government for the smalgamation of the Greater Nicosia Water Supply Scheme with that of the Nicosia Water Board. The idea of this analgamation is that the Government will keep

the ownership of the sources and main conveyor, thus selling the water to the Water Board at the storage tanks. The Water Board would take up ownership and administration of storage tanks and town distribution system for selling water to the private water consumers.

1,10 Finance and Expenditure

As it can be seen on page 33 the total expenditure during the year reached £2 073 692 which represents a new record of expenditure in the Department history. £248,058 out of this amount represents administration costs. The largest item of expenditure was the Town Water Supplies, the expenditure of which reached £869 557.

The monthly statement of Development Expenditure for the Department during the year 1969 is shown on page 34.

From this statement it will be observed that the monthly expenditure for the year is uneven, especially during the first part of the year. This is attributed to the time which the various formalities take for the applications of lowns to go through the various stages to the Loan Commissioners, the process thereafter and more particularly the delay which is invariably observed in cases where the beneficiaries have arrears for previous loans which makes the decision of the Loan Commissioners very difficult indeed.

The Loan Commissioners considered the applications for loans towards the end of 1968 in anticipation of the approval of the 1969 Budget, So that an early start could be made on the projects in 1969.

It is hoped that with the assistance of the various Government Departments and particularly District Officers, the starting of the schemes earlier in each year will ensure as far as possible the completion of the schemes which are budgeted for that year.

In Table 3 on page 35 shows the expenditure of various budgetary items since the establishment of the Department in 1939. On this Table an effort is made to show the relationship of expenditure between items which can be considered as over-head and administration costs as compared with actual works expenditure. From this Table we can see that the maximum expenditure in the history of the Department was realized during the year 1969 and reached £2 073 692 whilst the minimum during 1939 was £19 752. The percentage of overheads to works expenditure vary over the years from 6.6 in 1950 to 56.8 in 1939.

With the present organization, the amount of investigation, planning, design and supervision required, it appears from the last few years that this percentage should be of the order of 20%. A case was presented to the Government about the possibility of charging some of these overheads, especially items which are included in the Development Estimates to the actual works, and the Government is still considering the matter.

For the first time we included in this Report detailed statements of expenditure for Major Irrigation Works, Minor Irrigation Works and Village Water Supplies which were carried out during the year 1969.

As a result of the exceptional high rainfall during the year 1969, we had heavy floods, which caused damages to various Irrigation Works and Village Water Supplies in several places in the Island. The Government has made available the sum of £38 330 for their restoration and during 1969 the sum of £25 643 was spent and the balance of £12 687 will be spent during 1970. Some of the interested communities contributed in cash or free labour towards this effort.

	ŧ
(
(C

Name	Post	Qualifications
Christos A, Konteatis	Director	B.Sc. (Civil Eng.) University of London, F.I.C.E., F.I.W.E.
Constantinos Lytras	Assistant Director	Dipl. (Natural Science) University of Athens, M.Sc. (Geology) University of London, D.T.C.
Kyprianos C. Hassabis	Senior Water Engineer	B.Sc. (Civil Eng.) University of London, M.E., N.S.T.C. (Concrete Design Technology), M.I.C.E., A.S.C.E.
Nicos Ioannides	Senior Water Engineer	B.Sc. (Civil Eng.) University of London
Haralambos Karakannas	Engineer Hydrologist	M. A. S. C. E., M. I. P. H. E., F. R. S. H.
Christodoulos Christodoulou	Executive Engineer Class I	Dipl. (Civil Eng.) National Technical University of Athens
Christos Marcoullis	Executive Engineer Class I	Dipl. (Civil Eng.) National Technical University of Athens
Andreas P. Georghiades	Executive Engineer Class I	Dip. Tech. (Civil Eng.) University of London, M. Sc. University of Birmingham, M. I. C. E.
Costakis Andrecu	Executive Engineer Class I	Dipl. (Civil Eng.) University of Dresden
Charis Lapas	Executive Engineer Class II	B.Sc. (Civil Eng.) University of Glasgow
Polyvios G. Panayides	Executive Engineer Class II	B.Sc. (Civil Eng.) University of London, M.Sc. (Civil Eng.) University of Houston.
Christodoulos Artemis	Executive Engineer Class II	B. Sc. (Civil Eng.) University of London, M. Sc. (Soil Mechanics D. I. C., A. C. G. I.
Eleftherios Gavrielides	Executive Engineer Class II	B. Sc. (Civil Eng.) University of London
Vasilios G. Georghiades	Executive Engineer Class II	Dipl. (Civil Eng.) National Technical University of Athens
Markos Dhymiotis	Executive Engineer Class II	Dipl. (Civil Eng.) National Technical University of Athens
Neophytos Demetriou	Executive Engineer Class II	B.Sc. (Civil Eng.) University of London
Theocharis Thrassou	Executive Engineer Class II	Dipl. (Civil Eng.) University of Moscow, M.Sc. (Hydrotechnical Construction) University of Moscow.
Vlasis Partassides	Executive Engineer Class II	Dipl. (Civil Eng.) University of Moscow, M.Sc. (Civil and Industrial Eng.) University of Moscow

Name	Post	Qualifications
Costakis Nicolaides	Executive Engineer Class II	Dipl. (Civil Eng.) University of Moscow, M.Sc. (Civil and Industrial Eng.) University of Moscow.
Nicos Stylianou	Executive Engineer Class II	Dipl. (Civil Eng.) The Polytechnic, London, M.Sc. (Foundation Eng.). University of Birmingham, A.M.I.C.E.
Savvas Theodosiou	Mechanical Engineer Class II	B.Sc. (Mechanical Eng.) University of Manchester.
Dedalos Kypris	Geologist Class I	Dipl. (Natural Science) University of Athens, D.I.C. Applied Geophysics.
Michalakis Peppis	Geologist Class II	B.Sc. (Geology) American University of Beirut, M.Sc. (Geology) American University of Beirut.
Sotiris C. Kramvis	Geologist Class II	B.Sc. (Geology) University of Birmingham, M.Sc. (Geophysics) University of Birmingham.
Christos Phanartzis	Hydrologist Class II	B.Sc. (Hydrology) University of Arizona, A.M.A.G.U.
Iacovos Iacovides	Hydrologist Class II	B.Sc. (Hydrology) University of Arizona
Christos Ioannou	Hydrologist Class II	Dipl. (Natural Science) University of Salonica, Dipl. (Hydrology University of London.
Nicos Tsiourtis	Topographer/Irrigation Eng.	B Sc. (Agricultural Eng.) Technion Israel Institute of Technology, A.E.A.I.
Demosthenis M. Patsalides	Topographer/Irrigation Eng.	B. Sc. (Agricultural Eng.) Technion Israel Institute of Technology, A.E.A.I.
Elias Kambourides	Topographer/Irrigation Eng.	B. Sc. (Agricultural Eng.) Technion Israel Institute of Technology, A. E. A. I.
Panos Pantelides	Superintendent of Works	
Nicos Toufexis	Superintendent of Works	

F 5

1)

TECHNICAL STAFF OF W.D.D. ON 31.12.69

			TEC	mi	ALC	A	-	21	AI	,	U	1 3	**	. 0	. U		014		01	. 12	0	5				4 95		
	MONTHLY AND	AILY	PAID TECHNICAL STAFF	D	A D	SWE	SH	ЕН	EE	ME	Geo	н	TIE	LA	ADM	sw	SIW	IW-	ĊF	EDR	ACF	TA	DR	F	Ехр	Total Nos		REFERENCE
1	Permanent sto	aff		1.	1	2	1	1	8		2					3	5.	12	3		4	24		39		106	D	Director
2	Temporary st	af f							80	1	1	2	3	1	1		, 1	9	1	1	8	106	3	14		162	AD.	Assistant Director Senior Water Engineer
		(i)	U.N.D.P.					14				of section in													2	1	SH	Senior Hydrogeologist
3	Foreign Experts	(ii)	U N. (F. A.O.)								17		1												1	3.	EH	Engineer Hydrologist
3	TOTA	L	NUMBERS	1	1	2	1	1	⊗ 18	1	3	2	3	1	1	3	6	21	4	1	12	130	3	53	3	⊗ ₂₇₁	EE	Executive Engineer
			D I	5 1	R	I B	U	_	_	_	0	F	5 1	A	FF	ш							-				M E Geo	Mechanical Engineer Geologist
4	UNSEP Cyprus	Wa	ter Planning Project(On loan)	_			1	Г	5			1	3				П	1			1	24	T			33	Н	Hydrologist
5		-	round Water Surveys (on loan)	-	-			-	-		1											6		1		8	TIE	Topographer /Irrigation Engineer monthly & daily paid
			Water Resources				+	-									-	-				+	+				LA	Legal Adviser (on contract)
		-					1	-	+	-	2				2.00	1 .		5			1	46	1	3		60	ADM	Administrative Officer
W 11	Make a series	ij	Planning			1			+1		1		1			150		3			1	8		1	3	17	SW	Superintendent of Works
		iii	Design			1			4+2									2		+1		14	3	2		29		Senior Inspector of Works
6	Divisions	iv	Construction					1	1	+							2	6	3		9	6	1	40		69	CF	Inspector of Works Chief Foreman
		٧	Small Projects Planning				-									1	2	4	1		1	4	1			13	EDR	Engineering Draughtsman
		vi	Operation & Maintenance	ÿ.			-										2	1			1	3		2		9		Assistant Chief Foreman Technical Assistant monthly
7	Administration			1	1				W P					1									1			3	TA DR	& daily paid Draughtsman
8	Turkish Office	rs	absent from duty						1									1				9		2		12	F	Foreman
9	On scholarshi	p							1			1				7.54		1		1		2	1	1		4	Ехр	Foreign Experts
10	Vacancies								1			3270 3 71			1	1					1	8	1	2		13		One post frozen
	101	A L	NUMBERS	1	1	2	1	1	⊗ 17.	,	3	2	3	1	1	3	6	21	,	,	+	30	+	+	3	⊗ ₂₇₀		Posts held by daily paid staff Vacancies in daily paid posts

Table 1 - 1969 Expenditure - Water Development Department

Details	Government funds £	Contribution by Beneficiaries £	Total
1. Administration	248,058	_	248,058
2. Irrigation, Drainage & Dams	377,889	91,064	468,953
3. Town Water Supplies	838,962	30,595	869,557
4. Village Water Supplies	120,746	131,059	251,805 22,938
5. Drilling & Prospecting	22,938		22,365
6. Hydr. Obs. Res. & Weirs	22,365		25,690
7. Workshops (Maintenance)	25,690	-	2)10)
8. Purchase of machinery tools			16,910
and compment	16,910	-	5,021
9. Consultants' Fees	5,021	-	2,163
10. Govt. Water Supplies	2,163	-	002
11. Major Projects Investigations	25,083		25,083
and Surveys	65,605		65,605
12. Greater Nicosia Scheme	09,009		116
13. Water Supply - Special measures Law	116	- 1	36,850
14.Flood Damages	29,499	7,351	6,276
15.Erection of Buildings	6,276		6,302
16.Stores	6,302	-	-
Include Ordinary & Development Expenditure	1,813,623	260,069	2,073,692
			- 1/0
Breakdown of Administration	139,149		139,149
1. Personal Emoluments	11,953	_	11,953
2. Casual Assistance	37,538	_	37,53 ⁸
3. Technical Assistance	22,858	_	22,858 20,561
4. Travelling 5. M'ce 'Oper, of M. Transport	20,561		20,501
6. Office Expenses	2,434	_	13,565
7. Leave Pay to R.E.	13,565	-	The state of the s
TOTAL	248,058	-	248,058

Table 2 - Monthly Statement of Development Expenditure for 1969

1969 Approved

£2,460,924

Add. S/Warrants 19/69, 67/69

€ 310,412

Total ...

£2,771,336

	1			
Month	Monthly	Expenditure up-to-date	Balance £	% to-date expended
January	14,528	14,528	2,756,808	0,52
February	34,522	49,050	2,722,286	1.77
March	43,953	93,003	2,678,333	3.35
April	297,963	390,966	2,380,370	14.11
May	122,121	513,087	2,258,249	18.51
June	246,317	759,404	2,011,932	27.40
July	91,131	850,535	1,920,801	30,69
August	62,023	912,558	1,858,778	32.93
September	226, 282	1,138,840	1,632,496	41.10
October	142,541	1,281,381	1,489,955	46.24
November	141,157	1,422,538	1,348,798	51.33
December	194,108	1,616,646	1,154,690	58.33

Summart

Approved amount

£2,771,336 (100%)

Less Actual Expenditure

£1,616,646 (58.33%)

Unspent Balance

£1,154,690 (41.67%)

Table 3 - Statement of Expenditure as from 1939

Ser. No.	Details	1939	1940	1941	1942	1943	194:4	1945	1946	1947	1948
1.	Administration	4,716	5,652	4,322	4,111	5,157	8,586	9,245	15,974	15,974	19,033
2.	W/Shops & M'ce of Plant	467	587	500	398	254	284	414-		350	-
3.	Purchase of Machinery, tools etc.	1,970	224	199		184	105	196	_	420	
4.	Hydrological Observations										
5.	Consultants' Fees				an edit						
6.	Major Project invertigations									1 1	
	Sub-total "A"	£ 7,153	6,463	5,021	4,509	5,595	8,975	9,855	15,974	15,848	19,033
7.	Drilling of water	680	952	527	486	6.12	2,700	3,180	660	360	25,171
8.	Water Maters for Wells & Boreholes							: h-1-			
9.	Town Water Supplies	1,169	925	908	1,043	1,169	1,827	2,448			
10.	Village Water Supplies	8,980	1,613	5,560	4,956	6,887	5,730	3,413	19,000	31,871	42,190
11.	Small Irrigation Projects	2,770	7,979	10,252	35,809	74,134	116,334	100,470	166,493	177,144	120,278
12.	Major Irrigation Projects		1								
	Sub-total "B"	£12,599	19,469	17,247	42,294	82,832	126 , 591	109,511	186,153	209,375	187,639
1	Grand total	£19,752	25,932	22,268	46,803	88,427	135,566	119,366	202,127	225,223	206,672
	% of A to B	56.8	33-2	29.1	10.6	6.7	7.0	8.9	8.5	7.5	10.1

Ser. No.	Details	1949	1950	1951	1952	1953	1954	1955	1956	1957	1958
1.	Administration	18,156	19,146	26,270	29,991	38,050	52,950	54,350	61,699		A Marine Control of
2.	W/Shops & M'ce of Plant	1-1		39,111	10,826	14,150	13,000	A DOLLAR	15,688	25,960	20,995
3.	Purchase of Machinery, tools etc.		211-1015	3,339	2,840	17,000	10,050	10,800	91,989	16,700	15,950
4.	Hydrological Observations	- 4	E 102 100	Thurston	1,066	1,000	1,500		19,626	13,000	4,450
5.	Consultants' Fees		STOLL ST	rideren i	a Jones	History.	TENT LOT	1907/100	380-13	Trul High	Ofto Jednes
6.	Major Projects Investigations	+26 (b)	AND THE REAL PROPERTY.	Han grib	ling a			· babia	SUMMER	to perion will	lies .
o mala	Sub-Total "A"	€ 18,156	19,146	68,720	44,723	70,200	77,500	82,150	189,000	136,450	136,651
7.	Drilling of Water	27,349	30,666	26,719	24,712	41,100	48,600	58,350	78,641	75,750	45,824
8.	Water Meters for Wells & B/Hs		DETTER	155,116	119,481	025,000	202 000	ball	eaber Fra	117 600	648,350
9.	Town Water Supplies Village Water Supplies	53,410	106,370	100,137	214,732	235,000	303,900 255,000	A bragament is to	152,476 280,955	WINT LESS IN	87,225
11.	Small Irrigation Projects	111,352		172,154	166,493	154,500	116,900	- I district the same	And the Control of th		
12.	Major Irrigation Projects		G = 1.2	19.1 - COD	15,000	15,000	20,000	30,000	35,000	The state of the s	50,000
1197	Sub-Total "B"	£192,111	288,016	454,126	540,418	701,600	744,400	529,250	663,172	-	201000
6 3	Grand Total	€ 210, 267		522,846	585,141	771,800	821,900		TROUTA:	927,550	912,474
	% of A to B	9.4	6.6	15.1	8,2	10.0	10.4	15.5	28.4	14.7	1,049,125
-			a parameter					- International		14.7	14.9

Table 3 - Managers of Expenditure and the second se

.

			7	-				-				
Ser No	Details	1959	1960	1961	1962	1963	1964	1965	1966	1967	1968	1969
1	Administration	81677	64255	70527	81983	151580	130164	135410	145389	183927	228902	248058
2	W/Shops & M'ce of Plant and Stores	20441	28979	30238	31789	14000	16150	15500	14147	14848	25594	38268
3	Purchase of Machinery tools etc.,	,960		-	31712	120000	46030	16875	10973	12927	5918	16910
4	Hydrological Observations	7090	6059	10640	40520	40500	43223	28200	18863	20538	19768	22365
5	Consultant's Fees	-	N 10 30	-	ir sho	Con Hust	39378	45065	51297	32040	14676	5021
6	Major Projects Investigations	-		-		g s	10202	15290	7733	20880	34801	25083
	Sub-total "A"	£110168	99293	111405	186004	326080	285147	256340	248402	285160	329659	355705
7 :	Drilling of water	45084	48837	83608	82151	63700	47588	40200	24253	35029	49095	22938
8	Water Meters for wells & B/Hs		_		24				983	2672	86	116
9	Town water supplies	113853	220370	88282	97724	70900	197871	178010	138390	68782	171190	937325
10	Village Water Supplies	113493	137825	602436	602537	486600	507679	404600	108926	130340	. 232253	251805
11	Small Irrigation Projects	68274	49288	141712	253817	383052	400046	95002	113636	221169	174065	237594
12	Major Irrigation Projects	50000	50000	120000	150000	414948	369420	691349	689010	941131	493045	263209
	Sub-total "B"	£390704	506320	1036037	1204229	1418600	1522604	1409160	1075198	1399123	1119734	1717987
	Grand Total	€500872	605613	1147442	1390233	1744680	1807751	1665500	1323600	1684283	1449393	2073692
	% of A to B	28, 2	19.6	10.7	15.4	22.9	18.7	18.1	23.1	20.3	20.3	17.2

4 . 1

	the first to be to be the best of the best	mated Cost		A	Actual Expenditure				
Scheme	Government Dedaggered £ mils	Village £ mils	Total £ mils	Government	Village	Total			
Ovgos Saline Water	150.000	56.937	261,299	26,040	& mils 8,680	£ · mils · · · · · · · · · · · · · · · · · · ·			
Agros "Blanket"	260.000	151.869	454.612	n 37.702	18,851	56.553			
Morphou Recharge "Prot".	8,670.000	5,643.539	14,313.977	6,845.939	4,429.724	11,275.663			
Ovgos Dam "Compens."	595,000	1,525.447	6,101.788	305.920	128.743	514.971			
Syrianokhori P. House	13,533.000	6,767.000	20,300.000	2,665.966	1,332.982	3,998.943			
Morphou "Serrakhis"	4,100.000	900,000	5,000.000	3,356.382 1,768.141	736.767 589.380	4,093.149			
Morphou Serr. Compens.	2,649.000	883.254	3,532,011	5, 289. 550	1,161.120	2.357.521			
Morphou "Serr, "P. House"	3,133.000	1,567,000	4,700.000	3,041.292	1,520.646	4,561.938			
Morphou "Raising of Dam"	10,125.000	3,375.000	13,500.000	8,140,859	2,713.620	10,854.479			
Morphou "Ser." Spr Grounds	13,533.000	6,767.000	20,300.000	-	_	-			
Syrianokhori "Kokkinogi" Channels	13,850.000	13,850.000	27,700.000	-	-	-			
Agros Diversional Water	4,923.000	-	4,923.000		-	_			
Kalopanayiotis	11,452.000	_	11,452.000	3,032,220	-	3,032.220			
Polemidhia Expl. Holes	110,000	-	110,000	45.239	-	45.239			
Polemidhia Compensation	907,000	-	907.000	906.395		906.395			
Polemidhia Grouting I	650,000	-	650.000	263.013	- :-	263,013			
Polemidhia Grouting II	13,000,000	-	13,000.000	5,540.794		5,540,794			
Polemidhia Grouting III	550.000	-	550.000	532.843	_	532.843			
C/F a	2 102,190.000	41,487.046	147,755.687	36,673.772	11,314.366	48,068.446			

38

1
39
ı

.

	E	Stimated Cost		Actual Expenditure					
Scheme	Government Dedaggered £ mils	Village £ mils	Total £ mils.	Government £ mils	Village .A mils.	Total .£ mils			
B/F	102,190.000	41,487.046	147,755.687	36,673,772	11,314.366	48,068.446			
Polemidhia Grouting IV	11,000.000	_	11,000.000	4,901.920	-	4,901.920			
Polemidhia Grouting V	2,800,000	_	2,800.000	1,463.000		1,463.370			
Polemidhia Old Scheme	366,000	-	366.000	343.345	-	343.345			
Polemidhia Promisory Notes	138,000.000	-	138.000.000	138,000.000	-	138,000.000			
Mavrokolymbos	8,054.000	-	8,054.000	278.278	-	278.278			
Mavrokolymbos Remedial Works	8,894.000		8,894.000	1,933.055	-	1,933.055			
Yermasoyia	39,549.000	- 1	39,549.000	22,624.370	-	22,624.370			
Lapathos Recharge	814.000		814.000	569.795	-	569.795			
Pomos	504.000		504.000	50.950	-	50.950			
Distributions									
Kalopanayiotis	3,598,000	-	3,598.000	2,217.007	- 1	2,217.007			
Polemidhia Works	1,860.000	-	1,860,000	1,388.664	1	1,388.664			
Polemidhia Flood Damage	4,000.000	To	4,000.000	3,943.802		3,943.802			
Polemidhia Compensation	3,663,000		3,663,000	1,610.408	-	1,610.408			
Mavrokolymbos	78,832,000		78,832.000	26,511.536	-	26,511.536			
Yermasoyia	2,000.000	-	2,000.000	1,095.072	-	1,095.072			
Mia Milia	9,225.000	3,075.000	12,300.000	-	-	-			
Kiti	13,881.000	-	13,881.000	13,209.049		13,209.049			
Total	£429,230.000	44,562.046	477,870.687	256,814.393	11,314.356	268, 209. 067			

+ 4

A - 1

Statement of Expenditure for the year 1969
Contributory Schemes

Minor Irrigation Works (2D-11)

Scheme	and the state of t	Estimated Cos		Acti	al Expenditure	9
	Government E mils	Village £ mils	Total mils	Government mils	Village mils	Total f mils.
Agros "Dikhalorotsos"	540,000	390.000	930,000	513.320	371.715	885.035
Agros "Dhikhalorotsos"	672.000	528,000	1,200.000	36.219	26.226	62.445
Akhyritou - Vrysoulles	3,447 081	1,724.040	5,171.121	2,385.497	1,192.751	3,578.248
Akanthou	1,043.592	522.797	1,566.389	562.918	281.475	844.393
Akhna	1,213.697	607.848	1,821.545	260.618	130.309	390.927
Agridhia "Kaouras"	49.100	24.550	73.650	8.594	4.296	12.890
Agridhia "Vrysi-tou-Khoriou"	141.494	111.173	252.667	82.891	65.129	148.020
Agridhia "Pario Enetiko"	1,064.341	532.170	1,596.511	985.602	492.801	1,478.403
Ay. Ioannis "Peroyia"	163.141	81,571	244.712	157.030	78.515	235.545
Arakapas	927.071	461.035	1,388,106	909.240	454.620	1,363.860
Avgorou	1,103.435	551.715	1,655.150	55.542	27.771	83.313
Ay. Epiktitos	821, 284	411.642	1,232,926	733.240	366.620	1,099.860
Evrykhou	245.573	122.787	368.360	234.136	117.068	351.204
Famagusta-Dherenia	12,666,000	6,334.000	19,000.000	8,822.687	4,411.343	13,234.030
Galata-Sina Oros Phase I	2,086,921	1,043.961	3,130.882	2,072.342	1,036.669	3,109.011
Galata-Sina Oros Phase II	2,666,000	1,334.000	4,000.000	2,193.127	1,096.712	3,290.139
Galata-Esso (Old Scheme)	649.471	324.237	973.708	649.171	324.237	973.708
Gypsos	873.637	436.819	[1,310.456	690.928	345.463	1,036.391
Kalo-Khorio Klirou M/ce of Dam	100.000	50.000	150.000	96.120	37.330	133.450
Khirokitia Phase I	1,066.500	534. 250	1,600.750	891.302	412,276	1,303.578
C/F	€31,540.338	16,126.595	47,666.933	22,341.124	11,273.326	33,614.450

40 -

The state of the s						
S a h a m a	and a second	imated Cost		Actu	al Expenditur	e in
Scheme	Government	Village	Total	Government	Village	Total
B/F	& mils	£ mils	The same of the sa	£ mils	£ mils	
Khirokitia Phase II	31, 540,338 4,050,000	16,126.595	47,666.933 5,400.000	22,341.124	11,273.326	33,614.450
Katokopia	3,262,103	3,263.102	6,525,205	3,306.924	1,124.558	4,431.482
Kakopetria	5,337.861	2,668.931	8,006.792	3,024.891	3,024.892	6,049,783
Kalokhorio L'ssol	373.634	187.816		4,842.324	2,421.162	7,263.486
Kyra	2,846.746	2,236.729	561.450	330.075	165.037	495.112
Kato Amiantos "Kardana"	279.928		5,083.475	2,602.009	2,044.435	4,646.414
Lythrodontas M'ce of Dam	200.000	140.464	420.392	44 867	22.433	67.300
Ovgos Morphou		100,000	300,000	99.659	49.829	149.488
	3,662.164	3,661.165	7,323.329	1,435.396	1,435.395	2,870.751
Meniko-Akaki Antiflood	188.000	62.000	250.000	100.371	33.457	133.828
Morphou "Teratsia"	7,500.000	7,500.000	15,000.000	7,388.735	7,388.735	14,777.479
Panayia "Sarka"	317.252	211.502	528.754			
Petra	367.396	184.698		213.955	142.637	356.592
Potami	2,646.525	1,324.262	552.094	321.373	160.687	432,060
Potamitissa "Pano Potami"	109.842		3,970.787	762.626	381.313	1,143.939
Potamitissa "Kato Potami"		54.921	164.763	75.570	37.784	113.354
Pelendri "Kountourides"	18 660	9.330	27.990	18.520	9.260	27.780
	206,101	103.505	309.606	22.489	11.244	33.733
Peristerona) Astromeritis)	2 355 000	1,569.670			1,403.764	
Tembria	2,355.009	785.335	4,710.014	2,105.645	701.881	4,211.290
Xylotymbou	865.929 3,667.000	432.465	1,298.394	775.622	387.810	1,163.432
Trimiklini M'ce of Dam	300000	1,833.000	5,500.000	1,883.770	941.874	2,825.644
Trimiklini M'ce of Dam Antiflood	16,000	-	450.000 16.000	295.436 16.000	147.716	443.152 16.000
C/F	£ 70,110.488	43,955.490	114,065.978	52,007.381	33,309.229	85,316.610

.

4

the second secon

Scheme	Est	imated Cost		Act	ual Expenditu	re
	Government	Village	Total mils	Government	Village	Total
B/F	70,110,488	43,955.490	114,065.978	52,007.381	33,309.229	85,316 810
Arakapas "Angoulos" Antiflood	46 000	24.000	70.000	46 667	23.333	70.000
Ay Pavlos "Yiannitsis Antiflood"	70.000	20,000	90.000	38.676	11.049	49.725
Ay Theodoros L'ca	4,166,000	2,084.000	6,250.000	3,860.704	1,930.352	5,791.056
Amargetis "Ziripilli" Antiflood	750.000	250.000	1,000.000	643.930	214.644	858.574
Ay. Demetris "kaloyiros" Antiflood	94.000	46.000	140,000	78.915	39.457	118.372
Ay. Therapon Antiflood	4,570.000	600,000	5,170.000	3,004.176	394.213	3,398.389
Ay. Pavlos "Dhomes" Antiflood	250.000	50.000	300.000	203.000	40.599	243.599
Agros "Mylos Lambada" Antifl.	90.000	45.000	135.000	113.595	56.788	170.383
Agros "Kokkires Antiflood"	50.000	25.000	75.000	41.302	20.651	61.953
Dhymes "Livadhi Antiflood"	66.000	34.000	100,000	63.545	31.773	95.318
Dhymes "Kambos Kardhana Antifl."	40.000	20,000	60,000	40.000	20,000	60.000
Dhymes "Kambos" Antiflood	36,000	19.000	55.000	33.689	16.845	50.534
Dhymes "Hj Pelendros" Antifl	66,000	34.000	100,000	64.430	32, 215	96.645
Dhierona "Kamaroudhia"	200.000	100.000	300,000	25. 430	12.715	38.145
Galini	4,000.000	2,000,000	6,000.000	3,726.607	1,863,303	5,589.910
Kalopanayiotis	2,200,000	1,100.000		1,464.297	732.147	2,196.444
Kelokedhara "Ziripilli" Antiflood	877.000	223.000		879.250	219 812	1,099.062
Kato Amiantos Pelendri Antiflood	894.000	446 0,00		. 862.493	431.246	1,293.739
C/F	£88,575.488	51,075 490	139, 650.978	67,198:087	39,400.371	106,598.458

4 1

30

	Es	timated Cost		Actua	al Expenditure	
Scheme	Government mils	Village mils	Total mils	Government' mils	Village £ mils	Total £ mils
B/F	88.575.488	51,075.490	139.650.978	67,198.087	39,400.371	106,598.458
Kilani Antiflood	2,006.000	1,004.000	3,010.000	1,638.700	819.350	2,458.050
Kapilio Antiflood	610.000	50.000	660.000	76.124	6.344	82.468
Lyssi Recharge-Akhna	916.627	459.315	1,375.942	482: 598	241.298	723.896
Lemythou Antiflood	160,000	80,000	240.000	127.503	62.751	191.254
Moutoullas	3,000,000	1,500.000	4,500.000	2,207.738	1,103.870	3,311.608
Karavas "Motides"	616,000	484.000	1,100.000	584.452	459.212	1,043.664
Nata Kholetria - Antiflood	1,500,000	500.000	2,000.000	1,494.051	493.019	1,992.073
Nikoklia Antiflood	1,238.000	412,000	1,650.000	1,221.655	407.218	1,628.873
Ormidhia	4,705.624	2,352.814	7,058.438	494.507	217.254	741.761
Phrenaros	242.940	121.470	364.410	87.333	43.667	131.000
Pharmakas "Dexameni tou-Khoriou	227.000	113.000	340.000	176.781	88.391	265.172
Philia	3,466,000	1,734.000	5,200.000	3,062,921	1,531.462	4,594.383
Psevdas	700,000	350,000	1,050.000	644.740	322.370	967.110
Pano Zodhia	2,500.000	2,500.000	5,000.000	2,434.016	2,434.017	1,868.033
Prodromos "Kyparissi" Antiflood	74.000	36.000	110,000	67.272	33.635	100.907
Paleomylos "Hardji" Antiflood	133.000	67.000	200.000	103.478	51.738	155.216
Pera - Pedhi Antiflood	320.000	160.000	480,000	310.374	155.186	465.560
Syrianokhori	7,500.000	7,500.000	15,000.000	7,472.206	7,472,206	14,944.412
Tripimeni	2,933.000	1,467.000	4,400.000	2,284.710		3,427.065
Tris Elies "Drakontas" Antiflood	166.000	84.000	250,000	165.809	1,142.355	248.713
Trimiklini	605.234	302.117	907.351	0.334	2.166	0.500
C/F	£122,194.913	72,352.206	194,547.119	92.335.392	56,601.784	148.940.176

		Estimated Co	st	Actual Expenditure		
Scheme	Government mils	Village Mils	Total mils	Government & mils	Village mils	£ Total mils
B/F	122.194.913	72,352,206.	194.547.119	92,335.392		148,940.176
Ashia-Strongylos	666,000	334.000	1,000.000	661.409	330.704	992.113
Ayios Pavlos "Yiannitsis"	340,000	170.000	510.000	297,425	130.714	428.139
Astromeritis	2,500.000	2,500.000	5,000.000	2,437.041	2,437.042	4,874.083
Agros M'ce of Dam	400.000	200,000	600,000	379.028	189.513	568.541
Agridhia "Kaminadja" Antiflood	60.,000	30,000	90.000	45,463	22.731	68.194
Agros "K. Erimos"	420.000	330.000	750.000	320, 251	251.626	571.877
Agros "P. Yitonia" Antiflood	26,000	14.000	40,000	20.328	10,164	30.492
Ay, Ioannis "K, Akros"	930.000	570.000	1,500.000	781.512	478.991	1,263.533
Agros "Paleomylos"	333.000	167.000	500.000	284.758	142.379	427.137
Agros "Kamara-Omirides"Antiflood	13.000	7.000	20.000	13.333	6.667	20.003
Dhymes "Hj. Phisouni" Antiflood	60.000	30.000	90,000	54.535	27.267	31.802
Elia "Chiflik"	1,508.000	1,092.000	2,600.000	1,435.364	1,039.400	2,174.764
Eftagonia "Pothos"	1,624.000	1,176.000	2,800.000	1,269.745	919.470	2,189.215
Kato Platres-Antiflood	123.000	62.000	185.000	81.533	40.767	122.300
Kato Amiantos-Palendri "Appis"	883.000	442.000	1,325.000	607.307	303.652	910.959
Kholetria	96.039	47.519	143.558	94.256	47.129	141.385
Katydhata-Antiflood	637.000	213.000	850.000	630,597	210.200	840.797
Karavas "Platani"	375,000	375.000	750.000	373.704	373.704	747.408
K. Koutraphas Antiflood	697.000	233.000	930.000	697.240	232.413	\$29.653
Mandria L'ssol Antiflood	30,000	15,000	45.000	24.968	12.484	37-452
Moniatis Antiflood	33.000	17.000	50,000	33.333	16.667	50.000
Milikouri	301.195	151.097	452,292	273.729	136.864	410.593

44 -

C/F £ 134,250.147 80,527 822 214,777.969 103,152.251 63,965.332 167,117.583

Scheme	1	Estimated Cos	t	Act	ual Expendit	ture
A O II O III O	Government mils	Village € mils	Total mils	Government £ mils	Village & mils 63,965.332 29.101 627.002 33.764 13.180 8.676 2,951.392 1,495.788 553.048 325.263 2,729.162 147.239 384.613 2,170.381 891.763 4.300 21.281 24.730 32.292 245.606 616.190 316.515	Total € mils
B/F	134,250.147	80,527.822	The second secon	103, 152, 251		167,117.583
Mathikoloni Antiflood	63,000	32,000	95.000	58, 201		87.302
Maroni	2,867,000	1,433.000	4 300.000	1,255.005		1,382.007
Phini Antiflood	86,000	44.000	130,000	67.528		101.292
Potamitissa "Arsoulou"Antiflood	30,000	15.000	45.000	26.360		39.510
Potamitissa "Hassanis"Antiflood	20,000	10.000	30.000	17.351		26.027
Pyrgos "Katouris"	6,666.000	3,334.000	10,000.000	5,902.786		8,854.178
Psomolophou	4,000,000	2,000.000	6,000.000	2,991.576		4,487.364
Potamiou	1,533.000	767.000	2,300.000	1,106.095		1,659.1/3
Prodromos "Plat, Antonides"	2,900,000	1,450.000	4,350.000	650.524		975.787
Prastio-Morphou	7,500,000	7,500,000	15,000.000	2,729.159	2,729.162	5,458.321
Ay. Georghios Kyr. M'ce of Dam	300,000	150,000	450.000	294.477	147.239	411.726
Arsos Limassol	2,132.000	1,068.000	3,200,000	769.224	384.613	1,153.837
Arghaki	2,500,000	2,500.000	5,000,000	2,170.382	2,170.381	4,340.763
Anglissides	4,267.000	2,133.000	6,400.000	1,783.525	891.763	2,675.288
Ay. Theodhoros"Ag. Gerghios" Antiflood	26,000	14.000	40,000	8.602	4.300	12.902
Arsos L'ssol Antiflood	160,000	80,000	240.000	42.564	21, 281	63.845
Ay. Theodhoros Agrou "Vas Pinak!"Antiflood	54,000	28,000	82,000	49.460	24.730	74.190
Ay. Theodhoros Agrou Antiflood	100,000	50,000	150.000	64.584	32.292	96.876
Gastria	33.071	245.606	278.677	33.071		278.677
K. Amiantos-Pelendri"K. Phylagra"	1,733.000	867.000	2,600.000	1,232.379	616.190	1,848.569
K. Amiantos-Pelendri "P. Phylagra"	884.000	816,000	1,700.000	342.891		659.406
Limnia-Ay, Serghios "Plakos " Antiflood	133.000	67,000	200.000	129.551	64.775	194.326
C/F	€ 172,237.218	105,131,428	277,368.646	124,877.546	77,651.393	202,528.93

*

-

and the second of the second

S o h o m o	E	stimated Cost		A	Actual Expenditure			
Soheme	Government mils	Village £ mils	Total mils	Government mils	Village £ mils	fotal mils		
B/F	172,237.218	105,131.428	277,368.646	124,877.546	77,651.393	202,528.939		
Limnia-Ay, Serghios"Kourouklas" Antiflood	166,000	84 000	250.000	162.835	81.417	244.252		
Pera-Pedhi M'ce of Dam	65.000	65.000	130.000	86,862	43.431	130.293		
Pelendri "Pervoloudhia"	690,000	460,000	1,150.000	619,107	412.736	1,031.843		
Tymbou Antiflood	850,000	425.000	1,275.000	414.813	207.407	522, 220		
Vitsada Antiflood	100.000	50,000	150.000	86.777	43.383	130.165		
Ziyi-Tokhni	5,667.000	2,833.000	8,500,000	2,107.874	1,053.937	3,161.311		
Karavas "Mezeres"	306,000	294.000	600.000	266.090	255.656	521.746		
Total Irrigation	£180,081.218	109,342.428	289,423.646	128,621.904	79,749.365	208,371.269		

4 2

Statement of Expenditure for the year 1969 Contributory Schemes

Village Water Supply Schemes (2D/20)		Contributor	y Schemes			
		Estimated (Cost	Ac	tual Expendi	ture
Scheme	Government	Village	Total	Government	Village	Total
Ayia Kebir	1 452.633	7 218 311	8 670 944	1 112 840	5.530.934	6 643 324
Bella-Pais) Kazaphani)	1 108 191	368 731 739 460	2,216 382	1,031 890	343,964 687 928	2 063.782
Bella-Pais	417 543	417 542	835. 085	379 633	379.634	759.267
Ay Khariton-Vitsadha-Psillatos	800 000		800,000	786 419	-	786.419
Asomatos L'ssol	1.059 987	1 200 876	2 260 863	266 3454	302,041	568 495
Ay Epiktitos) Klepini)	2 657 967	2 233 055 211 958	5 102 980	2 519 083	2 116 029 201 526	4 836 638
Petra tou Dhigeni Khodhara Pyrga Angastina Marathovounos Tsiattos Mousoulita Kourou-Monastiri Mora Ashia Aphania Yenagra Ornithi	79 289 171 646 - 237 573 2 969 660 59 394 207 876 - 16 332	158 283 267 270 590 666 85 823 673 222 217 677 204 610	5 939 321	58 924 127 561 - 176 555 2 206 916 44 139 154 483 - 12 139	117 ·628 198 ·622 438 ·556 63 ·779 500 ·309 161 ·766 152 ·057	4 413 834
Exo Metochi	2 929 913	2 929 911	5 859 824	2 322 590	2,322 592	4 545.182

	Estimated Cost			Actual Expenditure			
Scheme	Government £ mils	Village £ mils	Total mils	Government mils	Village mils	Total £ mils	
B/F	14,168.004	17.517.395	31,685.399	11,199.626	13,517.815	24,717.441	
Kalokhorio Klirou	2,586.276	2,586,272	5,172.548	160.985	160.986	321.971	
Kalokhorio L'ssol	1,284.548	1,284.548	2,569.096	53.894	53, 895	137.789	
Kazaphani	1,983.799	1,983.798	3,967.597	1,938.070	1,938,070	3,876.140	
Kalopanayiotis	2,456.395	2,456.392	4 912,787	40,540	40.540	81.080	
Kato Pyrgos Phase I	1,215.627	1,215.626	2,431.253	2,796.363	2,796.365	5,592.728	
Kato Pyrgos Phase II	4,550,000	8,550.000	13,100.000	3,376.987	6,346.555	9,723.542	
Kornos	235.733	235.733	471.466	155.255	155.256	310.511	
Lythrodontas	1,330.999	1,355.996	2,686.995	747.569	762.061	1,509.630	
Mouttayiaka	66,086	101.612	167.698	10.734	16.454	27.188	
Kato Dhikomo	1,418.705	4,256.111	5,674.816	1,360.225	4,080.678	5,440.903	
Neo Khorio Kythreas	1,574.984	1,574.984	3,149.968	1,397.033	1,397.035	2,794.068	
Pentayia	1,498.795	2,574.585	4,073.380	1,455.051	2,503.194	3,958.245	
Phlamoudi	867.799	511.313	1,379.112	320.976	189.239	510.215	
Palekythro	4,862.707	4,862.708	9,725.415	4,735.999	4,736.002	9,472.001	
Pano Dhikomo	265.705	619.976	885.681	188.209	439.155	627.364	
Pano Kyvidhes	719.924	1,199.923	1,919.847	352,126	436.687	788,813	
Polemi	195.111	894.595	1,089.706	0,357	1.643	2.000	
Pano Dhikomo) Kato Dhikomo) Vasilia Agridhakia) Part I Sysklipos) Ay Ermolaos)	971.759	262, 375 709, 383 763, 805 381, 401 458, 682 407, 138	1,943.517	905.377	241.452 660.927 476,224 238,227 285.780 254.136	1,810.756	

C/F £ 42,252,956 - 56,764.351 97,006 281 31,195.376 41,731.376 71,672.385

1
3
-
1

			Estimated Co	ost	A	ctual Expend	iture
Scheme		Government mils	Village £ mils_	Total € mils	Government mils	Village £ mil	Total mils
	B/F	42, 252, 956	56,764.351	97,006,281	31,195.376	41,731.376	71,672.385
Ay Marina) Asomatos) Panagra) Orga) Livera	A CONTRACTOR OF THE PARTY OF TH	4,520.446	228,841 305,122 37,641 113,921 113,921	7,330.918	2,817.886	142.391 190.520 23.926 71.446 71.446	1,572.482
Agridhaki) Sysklipos) Ay, Ermolaes) Part II Ay, Marina)) Asomatos)		4,330.519	560.541 671.651 597.241 336.325 448.434	6,944.711	3,384.893	437.739 525.124 467.137 262.662 350.032	5,427.637
Agridhakia) Sysklipos) Ay Ermolaos) Ay Marina) Part III		3,675.076	599, 143 718, 972 638, 753 359, 486	5,991.430	2,680.953	437.147 524.575 466.209 262.487	4,371.451
Agridhaki Part IV		1,550.000	1,550.000	3,100.000	771.983	771.984	1,543.967
Sysklipos) Ay Ermolaos) Part V Ay Marina)		2,053.000	480.000 427.000 240.000	3,200,000	1,964.708	459.282 408.250 229.641	3,061.881
Sysklipos Part VI		1,800,000	1,800.000	3,600,000	1,595.162	1,595.164	3,190.326
Ay. Ermolaos Part VII		1,866.000	2,134.000	4,000.000	2,370.902		3,556.354
Ay Marina Part VIII		6,150.000	2,050.000	8,200,000	5,041.256	1,680.418	6,721.674
Asomatos Part IX		3,200,000	1,600.000	4,800.000	2,120.837	1,060.419	3,181.256
Vasilia Part X		772.090	772.089	1,544,179	301.993	301.995	603.988
* -	C/F	£72,170.087	73,547.432	144,327.519	54,245.949	53,657:452	167,903.401

* -- --- +0


Seheme		Es	timated cost		Actual expenditure		
Senew.		Government mils	Village £ mils	Total mils	Government mils	Village £ mils	Total mils
Panagra)	B/F	72,170.087	73,547,432	145,717,519	54, 245, 949	53, 657.452 106.601	107,903.401
Orga (Part XI Livera)		3,000.000	4 29, 000 429, 000	4,000.000	2,239.527	319.954 319.954	2,986.036
Panagra Part XII		1,275.000	425 000	1,700,000	1,090.063	363.353	1,453.416
Orga) Livera(Part XIII		3,976 000	662,000 662,000	5,300,000	3,392,528	565 421 565 421	4,523.370
Orga Part XIV		1,566 922	522: 308	2,0 89 , 230	1,342.648	447.549	1,790.197
Livera Part XV		5,700.000	1,900:000	7,600.000	4,661.215	1,553.739	6,214.954
Trakhoni		2,547 646	2,547 644	5,095.290	2,233.368	2,233.370	4,466.738
\vec{v}oni		2,410,273	2,410.272	4,820.545	2,216.750	2,216.752	4,433.502
Angastina		2,900.000	3,900.000	6,800.000	2,894.674	3,892.367	6,787.041
Ashia		8,500.000	11,000.000	19,500.000	7,311.783.	9,462.207	16,773.990
Arminou		1,200.000	1,900.000	3,100.000	1,163.237	1,841.773	3,005.010
Dhiorios		767.000	766.000	1,533,000	444.811	444.811	889.622
Evrykhou Antiflood		350.000	350.000	700.000	221.118	221.119	442.237
Kolossi Antiflood		400.000	400.000	800.000	386.573	386,573	773.146
Klepini		57-932	28.964	86.896	12.490	6.245	18.735
Lymbia		4,550.000	7,050.000	11,600.000	4,141.336	6,415.216	10,556.552
Kissoussa Antiflood		450,000	50,000	500.000	283705	31,523	315.228
Mathiatis	4.1	2,186.695	728,897	2,915,592	1,518.750(R.)	506.250(R.)	2,025,000(R.)
Mousoulita		475.000	855 000	1,330.000	463.249	833.642	1,296.891
Marathovounos	İ	3,910,000	6,410.000	10,320.000	3,654.937	6,122.849	9,777.786
Nikitari		2,400.000	3,000.000	5,400.000	1,409.144	1,761.034	3,170.178
	C/F	€ 120,792,555	120,115.517	240,908.072	92,290.355	93,262.675	185,553.030

		Estimated cos	t		ctual Expendi	+
Scheme	Government	Village	Total	Government	Village	Total
B/F	120 792 555	120 115 517	240 908 072	92 290 355	93 262 675	185 553 030
Patriki	3,514.000	2.17	7 310 000	3 064 678	3 310 771	6 375 449
Palekhori	1,550 000	3,650.000	5 200 000	1 532 611	3.608 654	5 141 265
Pyrga	1,450 000	2 450 000	3,900 000	1 435 968	2 426 237	3 862 205
Trimiklini Reg Scheme Antiflood	290 000	->0 000	580 000	277 136	277. 136	554 272
Yenagra	1,850 000	2 500 000	4 350 000	1 820 666	2.467 160	4 287 826
Ypsonas P. & K. Polemidhia Antiflood	400 000	400 000	800 000	397 242	397 213	794 485
Aphania	2 750 000	3,930 000	6 680 000	2,570 051	3 672 433	6 212 534
Ay Amvrosios L'ssol Antiflood	300 000	100 000	400 000	273 414	91 138	364 552
Morphou	44 000 000	67 000 100	111,000 000	7.010 814	10.675.397	17 686 211
Pakhna Antiflood	150 000	150 000	300 000	122 356	122 356	244 712
Phrenaros	2 000 000	2 000 000	4 000.000	1,930 543	1 930 544	3 861 087
Sotira Antiflood	300 000	100 000	400 000	49 141	16 381	65 522
Komi-Kebir	5,550 000	7 050 000	12,600 000	3 170 202	4,026 626	7 196 828
Kissonerga Antiflood	720 000	180 000	900 000	0 040	0 010	0 050
Polis Prodromi Antiflood	733 000	367 000	1 100 000	94 328	47 164	141 492
Kathikas) Phiti) Polemi) Papaloucas Lassa) Ay Demetrianos) Reg. Psathi) Scheme	5 000 000	1 891 000 1 154 000 898 000 512 000 481 000 64 000	10,000 000	3 968 516	1 500 892 915 934 712 349 406 773 381 770 50 797	7 937 031
Zoopiyi) Louvaras) Louvaras	7 798 000 3 533 000	3 808,000 1 994 000 1 767 000	13 600 000 5,300 000	601 033 622 847	293 527 153 752 311 423	1 048 312 534 270
Total	202 680 555	226 647 517	429 328 072	121 231 941	131 059 192	252 291 133


1.11 Publications of the Water Development Department during 1969

Library Reg. No.	Title	Author	Date	9
4577	Foundation Investigations for) Cyprus Grain Commisssion at) Famagusta Grain Silo Site) Report No. F/5.	Ioannides N.C	January	1969
4589	Dam Design and Construction) Progress Report No 19	Hsu S.W.	January	1969
4195	Preliminary Estimating Data) Instructions Manual No. S/6)	Konteatis C.A.C., Yiannakou N., Milinusic Br, Hsu S.W.	February	1969
4220 4221	Maintenance of Dams) Instructions Manual No S/7	Konteatis C.A.C., Hsu S.W.	March	1969
4227 4228	Annual Report of the Drawing) Office Branch for the year) 1968	Pitsillides S.C.	March	1969
4297	Stability Analyses of Earth Dam on Pervious Foundation Massari Dam Project	Hsu S.W.	March	1969
4303	Yermasoyia Dam Calibration of Automatic Radial Gates	Thrassou Th.	March	. 1969
4562	Report No. 17 (Revised). Land Reclamation of the Salt Lake of Akrotiri (Preliminary Study)) Milinusic B.M.	April	1969
4579	Argaka-Magounda. Irrigation Scheme Revisions.	Meijer Theo.	April -	1969
4266	Dam Design and Construction Progress Report No. 20	Hsu S.W.	May	1969
4578	Kythrea Flood of 2-3 Dec. 1968. Report No. H/2	Phanartzis Chr.	May	1969
4176 4581	Massari Dam Vcl.I Design Report Vol II Estimates Quantities and Specifications. Vol. III Drawings Report No D/1)) Georghiades A.P.)	June	1969
4354	Report on the Hydrogeology and Safe Yield of Nissou- Dhali - Potamia Area, Report No. H/4	Jacovides J.	July	1969
4360 4361 4362	Kalopanayiotis Dam Comple- tion Report Report No. C/2)) Marcoullis Chr)	Augu s t	1969
4372	Xeropotamos River. Asprokrem-) mos Dam. Material Investiga- tions. Report No. F/2) Artemis C.	August	1969/
4349	Geological Reconnaissance of Evretou Damsite Stavros tis Psokas River-Polis Area. Report No. G/3	Hsu T.L.	August	1969

Library Reg No.	Title	Author	Date
4350	Geological Reconnaissance of) Sarama Damsite Stavros tis) Psokas River-Polis Area.) Report No. G/2	Hsu T.L.	August 1969
4588	Lefkara Dam Project-Planning) Report.	Hsu S.W.	September 1969
4346	A Sunnary of Goological Reconnaissance of Damsite in Cyprus. Report No. G/1	Hsu T.L.	September 1969
4351	Dam Design and Construction) Progress Report No.21) 1 May - 31 August 1969)	Hsu S.W	September 1969
43 52	Ezuza River, Morokambos Dam.) Material Investigations) Report No. F/4	Artemis C.	September 1969
4353	Evaporation Control Experi- ment at Yermasoyia Dam Report No. H/3	Phanartzis Chr.	September 1969
4355	Report on the Water-Balance) of Morphou Aquifer for 1960-) 1968 and Safe-Yield Apraisal) for 1967-1968. Report No. H/5)	Jacovides J.	September 1969
4393 4416 4417 4438	Famagusta Water Supply. Khirokitia Project Phrenaros Reservoir Geological and Foundation Investigations. Report No. F/6	Xenophontos C., & Artemis C	October 1969
4394 4434	Serrakhis River. Morphou Earth Dam. Raising of Embankment. Report No. F/7	Artemis C.	October 1969
4395 4418 4436 4437	Palia Vrysi River. Karavas Dam. Foundation & Material Investigations. Report No.F/8)) Christodoulou C.A	October 1969
4562	Report No.19. Famagusta Water (Supply, Pipeline Yermasoyia) Dam - Khirokitia Reservoir. (Preliminary Study).) Milinusic B.M. 	October 1969
4498 4499	Electrical Analogy Models for Seepage Investigations. (Application: Lefkara Dam) Report No. D/3) Thrassou Th.	November 1969
4562	Report No. 20. Yermasoyia Dam Project Preliminary Study of Distribution System 1. Parekklisha, 2. Moutayiaka 3. Ayios Tykhonas 4. Trakhoni) Milinusic B.M.)	Novermber 1969
4489 4490	Hydropower Development at Lefkara Dam. Report No P/1	Thrassou Th.	December 1969
4457 4461	Syrgatis River, Lefkara Dam. Foundation Investiga- tions, Report No. F/9) Marcoullis Chr.	December 1969



Vasilikos River Representative Basin. V — shaped Weir at the Coastal Flow-Gauging Station.



Evaporation Control Experiment — Yermasoyia Dam Application of an Evaporation retardant from a boat. The difference in appearance between the treated and non-treated water surface is very clearly illustrated.

II. DIVISION OF WATER RESOURCES

By

- C.S. Lytras, Asst. Director &
- D. Kypris, Head of Division.

2.1 Introduction

The Division of Water Resources groups together all services required for the collection of hydrological and hydrogeological data regarding ground and surface water, drilling works, control of ground-water, extraction and engineering geology problems as connected with the planning and execution of water works projects.

2.1.1 Mr. C.S. Lytras the Assistant Director acted as Head of the Division until - July 1969 when Mr. D. Kypris, Geologist Class I, who had been attached to the Geologic 1 Department as part of this Department's contribution to the Ground Water and Mineral Surveys U.N. Special Fund Project, returned and resumed duties with his parent Department. Mr. N. Toufexis, Assistant Head of the Division acted also as Head of the Surface Water Resources Branch since Mr. Chr. Phanartzis, Hydrologist, has been attached to the Cyprus Water Planning Project. Mr. M. Peppis Geologist, was the Head of the Drilling Branch and Mr. J. Jacovides, Hydrologist, was the Head of the Groundwater Branch. Mr. Chr. Ioannou, Hydrogeologist, continued the work he has started in October 1968 on the hydrogeology of the Southeastern Mesaoria Plain. Mr. C. Xenophontos, Geologist, of the Geological Department and attached to this Department continued his work in dealing with engineering Geology problems and acted as Head of the Engineering Geology Branch.

2.2 Prospecting Drilling

The programme of Prospecting Drilling was carried out with a crew of 10 drilling rigs. The rigs included two heavy duty Ruston Bucyrus 60 R.L. and eight Ruston Bucyrus 22W. Two additional Bucyrus 22W remained on loan with the Geological Survey Department. Three more rigs are still in the hands of the Turks.

During the year, 77 boreholes were drilled for water with an aggregate footage of 17,272 feet with an average depth of 225 feet. A table showing the results of drilling at each village and District is shown on page 36.

A total of 22 boreholes were subjected to lengthy pumping tests ranging from 15 hours to 167 hours continuous duration. The total volume of water pumped was 17 558 300 gallons over a total pumping time of 1241 hours.

2.3 Drilling Costs

During the year the total expenditure for drilling was £31 800. The total footage drilled was 17 272 feet. The total number of boreholes was 77. The average cost of drilling was £413 per borehole or £1.84 per foot of drilling. These costs include wages of drilling crews for drilling, casing and testing the various boreholes. Costs also include long pumping tests with electrosubmersible pumps as well as maintenance of drilling equipment.

					-	-			
	- 66	5 96	0°00T	τ	τ	Phrenaros			
091 68	358 500	9 90	-	_	τ	retkoniko			
0ET 39E	1 22 844	LL	0°00T	T T	T	Whios Andronikos	etargeme¶		
810 887	1382 306	EL tt	54 A		e-12				
279 906	SI8 955 000 088	87	0°09	٤	. ⊆	Kalavasos			
_	-	-		, -	τ	Lefkara			
_		-	25°0	τ	t	noddinbera			
989 L98 575 STI	5 228 458 489 500	19		M. 311		Khirokitia	Larnaca		
192 204	524 558	5.29		ξ	5	11 1998	coeure.I		
12	ei -	0261	ni bətəlqm	oo ed oT	τ	Phterykha	MTITO T GT		
	-	-	-		2	inial siva	Kyrenia		
7			SZ	Ţ	t	Kerolakkos			
-	-	-	-	_	τ	Xeri	1 10 1		
-	-	-	0 °00T	τ	τ	not sometod nodmeN	-11 (97)		
136 833	580 684	5°8t	6,88	8 .	6	Potamia			
390 000	000 095 T	96 85	0°00T	2	2	Philia			
000 801	36 000	8.	@°00T	τ	τ	Paliometocho			
-	_	-	-	-	8	Margo	2 6,		
360 000 360 000 720 000	000 057 000 000 T	5t 30 2 T					/ (F.E.E)		
735, 000	735 000	54	0°00T	t	t	Morphou			
-		-	-	-	ξ.	Laxia			
-	-	-	-	-	τ	Lakatamia	7		
-	-	-	0°00T 0°09	T T	Z ·	Kapouti			
-	-	7	-	-	2	Galata	-		
976 979	001 881	6T	grander -	-	- 345 101	chlaimhtean ar bi	1995 T		
000 075	967 500 211 000	27 97	0°001	٤	8	Thali			
1002 301	000 110	0,	0.005	τ	1	chnuolaM) ain			
			0 01			-mcol soivA	Nicosia		
Average Vield G.P.D.	Total tudtuo gallang	brumbeq Honka	Perce- ntage success- ful	ful mrcess-	Number drilled	Locality	toirtaid		
	Boreholes Drilled for Water in 1969 - Summary of Results								

District	Locality	Number drilled	Number success- ful	Perce- ntage success- ful	Hours Pumped	Total output gallons	
Limassol	Paramali	2	2	100.0	4	-	-
	Erimi	1	-	-	-	-	-
	Episkopi	1	1	100,0	15.5	119 096	184 407
	Kamdou	2	2.	100.0	68 46	681 031 645 980	
	Yermasoyia	1	1	100.0	24	720 000	720 000
Paphos	Kholetria	2	2	100.0	-	-	-
	Kouklia	1	1	100.0	-		-
	Polemi	1	-	-	-	-	-
	Statos	2	-	-	-	-	-
	Theletra	1	-	-	-	-	-

2,4 Some notes on certain prospecting boreholes of special hydrogeological interest

Prospecting boreholes were drilled in various geological formations in order to locate new aquifers or to obtain more information on already known aquifers.

As it is already known the most high yielding aquifers are the river gravel aquifers. Prospecting drilling was carried out this year in many of these aquifers in most of the districts.

The most interesting boreholes drilled in this type of aquifer are given below:-

Borehole Serial No. 3/69 (Grid, Ref. N. 64,630; E. 52,451)

This borehole was drilled in Potamos tou Kambou river just to the north of the village and penetrated 106 feet of gravels and sands of which 100 feet are saturated. The borehole was tested with a piston pump for 8 hours and yielded 5,000 g p,h with no drawdown.

Borehole Serial No. 68/69 (Grid, Ref. N. 22,318; E. 98,897)

This borehole is located in the Vasilikos River. It penetrated 50 feet of gravel and sand of which 22 feet are saturated. During a preliminary test the borehole yielded 6,000 g.p.h with a drawdown of 7 feet. The duration of the test was 8 hours.

Drilling in the Pliocene sediments gave satisfactory results in the area of Philia village,

Borehole Serial No. 17/69 (Grid. Ref. N. 69,488; E. 80,540)

The borehole was drilled about one half a mile to the East of Philia village. The depth of the borehole is 180 feet. The aquifer has a thickness of 162 feet and consists of fine gravel, sands and calcareous sandstones. The saturated thickness is 98 feet. During an 8 hours preliminary pumping test the borehole yielded 5,000 g.p.h. with a drawdown of 8 feet.

More drilling was carried out during 1969 in the Khirokitia aquifer. This aquifer consists of calcareous sandstones, grits and sands of the Pakhna Formation.

Borehole Serial No. 4/69 (Grid. Ref. N. 27,550; E. 02,575)

The total depth of this borehole is 405 feet. It is located near the Khirokitia Reservoir, The thickness of the aguifer is 360 feet of which 200 feet is saturated. This borehole was tested for 167 hours continuously and gave a steady yield of 17,000 g.p.h. The total amount of water extracted was 2,500,000 gallons. The total drawdown was 165 feet,

Drilling on the Kyrenia Range in an effort to locate new aquifers in the various limestone blocks, a borehole was located just to the west of Phteryhka village. Water was struck at various levels and the static water level stood at 80 feet from the surface. By the end of the year the borehole had reached the depth of 700 feet. Drilling should be continued because the borehole was all the way in limestone.

Number and Footage of Boreholes - Number of Boreholes Drilled - 1946-1969

Purpose	1946 1962	1963	1964	1965	1966	1967	1968	1969
Boreholes at Full Cost For Government For W.D.D.	2161 901 854	12 190 11	11 86 14	2 215 16	8 83 7	11 44 -	6 62 2	30 45 2
TOTAL	3916	213	111	233	98	55	70	77
Aggregate Footage Drilled. Average Depth	686 , 615 175	40 , 301	22 , 825 206	27 , 506 118	16 , 980 173	15 , 008 273	18,498 264	17 , 272 225

Boreholes Drilled in 1969

Purpose	No.	Footage Drilled	Percentage successful	Total Tested Yield Gallons	Hours Pumped
Irrigation	13	2,947	86.0	7,099,300	393
Domestic W.S.	19	2,378	16.0	2,047,000	138
Prospecting	43	11,647	56.0	8,412,000	710
Total for water	75				
Observation	2	300			
Technical and Geological		-			
Total	77	17,272			

2.5 Surface Hydrology Work

2.5.1 Meteorological Notes

The rainfall and climatological records of 158 observing stations of the Cyprus Government Mateorological Office have been analysed by the Division of Water Resources and the results on the principal features of the weather during the Hydrological year - 1st October, 1968 to 30th September, 1969 - are given here under:

- (a) The average rainfall over the whole island was 759 mm which is 150.8% of normal (503 mm) this being the mean since 1908-1957. See page 62.
- (b) The rainfall for the year was the highest since regular records started in 1916. See page 64.
- (c) The highest daily rainfall of the year was 236 mm which occurred at Polystipos on 25th December, 1968.
- (d) Snowfall started at the high altitudes of Troodos mountains in the last week of November, 1968. The last snowfall occurred in the first fortnight of April, 1969. Snow cover persisted till end of April, 1969.
- (e) Temperatures were below normal in mid-winter, becoming above normal in February. During Spring they were above normal except in April that was below. Heat wave affected the island in the second fortnight of May, During summer and Autumn the temperatures varied from below to above normal. Hereunder are given the highest (maximum) and lowest (minimum) temperatures and dates recorded during the year at the existing Meteorological stations:

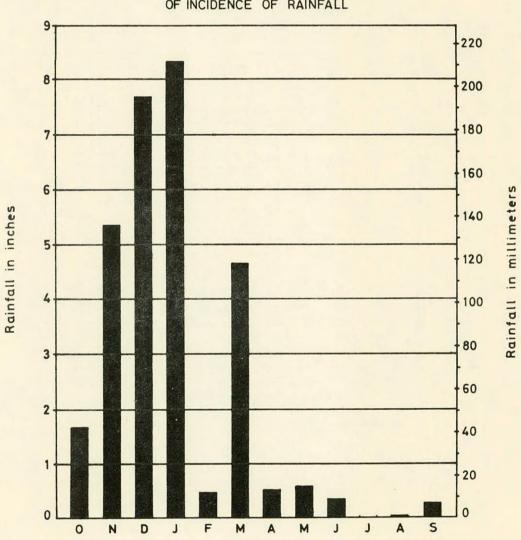
Place	Highest Temperatures and date	Lowest Temperatures and date
Nicosia	41.7 C° (on 3rd June)	-1.7 C ^o (on 30th January)
Limassol	38.9 c° (on 2nd June)	0.0 C ^o (on 29th January)
Larnaca	39.4 C° (on 2nd June)	0.6 C ^o (on 30th January)
Famagusta	38.3 C° (on 23rd May)	-1.1 C° (on 30th & 31st January)
Paphos	32.5 C° (on 24th September)	1.4 C ^o (on 30th January)
Kyrenia	37.2 C° (on 31st May & 1st June)	(on 30th January)

- 63 -INCIDENCE OF RAINFALL

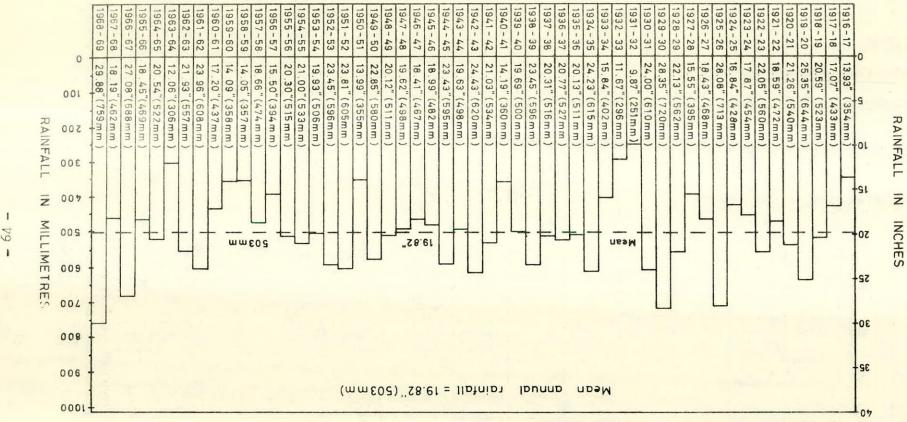
The incidence of rainfall per month as worked out from selected rainfall stations during the hydrological year 1968-1969 is given as under :-

Month		Rainfall	Percentage
	in inches	in millimeters	-10
October	1.68	42	5.53
November	5.35	136	17.92
December	7.71	196	25.82
January	8.28	210	27.67
February	0.46	12	1.58
March	4.64	118	15.55
April	0.50	13	1.71
May	0.59	15	1.98
June	0.35	9	1.19
July	0.00	0	0.00
August	0.04	1	0.13
September	0.28	7	0.92
Totals	29.88	759	100%
		-	

GRAPHICAL PRESENTATION OF INCIDENCE OF RAINFALL



6961-9161 **FROM** RAINFALL OF CYPRUS AVERAGE JAUNNA



YEAR HYDROLOGICAL

Place	Highest Temperatures	Lowest Temperatures
	and date	and date
Akradhes	37.8 c°	-1 1 C°
(on 1st & 2nd June)	(on 30th January)
Panayia Bridge (37 8 c ^o on 2nd & 3rd June)	-4.4 c° (on 30th January)
Morphou (on 1st June)	(on 30th January)
Halefga (on 3rd June)	-2 8 c° (on 29th & 30th January)
	37.2 C° on 3rd & 6th June)	-3.9 c° (on 29th & 30th January)
	on 3rd June)	-8.3 C° (on 30th January)
Prodhromos (33.0 C° on 1st September)	-7.2 C° (on 29th January)
Stavros tis Psokas	on 3rd June)	-4.4 C° (on 30th January)
Kornos (on 3rd June)	-6.2 C° (on 29th January)
Platania (on 3rd June)	-3 9 C° (on 30th January)
Phassouri (on 3rd June)	(on 30th January)

2.5.2 Flood Discharges

During the hydrological year 1968/69 floods of exceptional magnitudes were reported in most rivers the majority occurring in December and March The most noteworthy are those at Dhiarizos, Yermasoyia and Serrakhis at Morphou on the 26th December, 1968, and the highest flood flow was 300, 290 and 260 cubic meters per second respectively.

The table on next page summarizes some of the larger floods and rainfall measured in the catchment or in adjacent catchments on the day of the flood or on the previous days.

Floods of less importance have been ignored.

Gauging	River &	Location		ak Flow		Rainfall	
Station No.	Area (km²)	1000001011	m ³ /s	Date	mn	Place ·	Date
1-1-3-95	Khapotami 37.8	Kiasoura	54	26,12,68	51 89	Omodhos	24.12.68 25.12.68
1-1-7-95	Khapotami 110.9	Kouklia	120	26,12,68	51 89	- 11	24.12.68 25.12.68
-1-2-6-9 5	Dhiarizos 130.0	Philousa	1 50	26,12,68	60 74 25	Kaninaria "	24.12.68 25.12.68 26.12.68
1-2-7-90	Dhiarizos 263.7	Kouklia	300	26,12,68	60 74	97	24.12.68 25.12.68
1-4-4-50	Ezouza 81,3	Kannaviou	49	26,12,68	25 52 84	Ayia F.S.	26.12.68 24.12.68 25.12.68
	4		25	22.3.69	38 38	99	21.3.69
1-4-9-80	Ezouza 211.3	Akhelia	127	26.12.68	52 84	79 28	24.12.68 25.12.68
1-6-2-80	Mavrokolymbos	Potima	86 14.5	22,3.69	38 38 62	Stroumbi	21.3.69 22.3.69 24.12.68
1-6-4-60	39.9 Xeros	Peyia	15	25,12.68	72 25	" Mavrokolymb os	25.12.68 24.12.68
	15.8				25	Dam "	25,12,68
2-2-3-95	Khrysokhou 67.3	Skoulli	38	27.11.68	63 56	Stroumbi	26.11.68 27.11.68
2-2-6-90	Stavros-tis	Evretou	51 145	26,12,68	62 72 40	" " Stavros-tis	24.12.68 25 12.68 24.12.68
	Psokas 93.0		38	22, 3.69	70 24	Psokas "	25,12,68 21, 3,69
2-7-2-75	Pyrgos 38,6	Phileyia	37	26, 12, 68	54 14 40	97 97 77	22. 3.69 23.12.68 24.12.68
2-8-3-10	Limnitis 48.7	Limnitis Saw Mill	46	26 12,68	69 14 11	Kambos	25,12.68 26.12.68 23.12.68
2-9-4-90	Kambos	Potamo s	11.5	20. 3.69	28 89 27 64	99 99 99	24, 12, 68 25, 12, 68 26, 12, 68
	52.6	tou Kambou		20. 3.09	13	79	19. 3.69 20. 3.69
3-2-1-85	Marathasa 26.1	Upstream of Kalo- panayiotis Dam	21	26。2,68	79	Pedhoulas	24.12.68
			25	20. 3.69	127 74 24	99 99	25.12.68 19. 3.69 20. 3.69
3-2-2-90	Marathasa 56.9	Upstream of Lefka	26	<mark>26,12,68</mark>	79	17	24 12.68
		Dam			127	**	25, 12, 68

Gauging Station No. River & Area (km²) Location m³/s Peak Flow mm Rainfall 342-4-95 Narathase 85.2 Karavostasi 15 26.12.68 79 Pedhoulas 25.12.68 25.12.68 25.12.68 10.4 10.4 Plantania F.S 16.1 25.12.68 10.4 Plantania F.S 16.1 10.4 Plantania F.S 16.8 Pendayia 49 26.12.68 10.4 Plantania Plantania Plantania Plantania F.S 16.1 10.4 Plantania Planta
No. (km²) m³/s Date mm Place Date 34-2-4-95 Marathasa Karavostasi 15 26.12.68 79 Pedhoulas 24.12.68 85.2 3-3-1-70 Ayios Kakopetria 26 26.12.68 104 Plantania F.S 16.1 3-3-3-95 Karyotis 63.2 Evrykhou 47 26.12.68 104 1 24.12.68 108 1 25.12.68 3-3-5-95 Karyotis Pendayia 49 26.12.68 104 1 24.12.68 25.12.68 104 1 24.12.68 108 109 109 109 109 109 109 109 109 109 109
3-3-1-70 Ayios Kakopetria 26 26.12.68 104 Plantania 24.12.66 24.12.66
3-3-1-70 Ayios Nicolaos 16.1
3-3-3-95 Karyotis Evrykhou 47 26.12.68 104 168 1025.12.68 25.12.68 168 104 168 109 25.12.68 109 109 109 109 109 109 109 109 109 109
3-3-5-95 Karyotis Pendayia 20 20. 3.69 91 " 19. 3.69 24.12.68 94.0
3-3-5-95 Karyotis 94.0 Pendayia 49 26.12.68 104 " 24.12.68 25.12.68 3-4-2-90 Atsas 33.1 Evrykhou 15.5 26.12.68 104 " 19. 3.68 25.12.68 104 " 24.12.68 25.12.68 104 " 24.12.68 25.12.68 108 " 25.12.68 108 " 25.12.68 108 " 25.12.68 108 " 25.12.68 108 " 25.12.68 108 " 25.12.68 108 118 " 26.11.68 27.11.68
3-4-2-90 Atsas Evrykhou 15.5 26.12.68 104 " 24.12.68 25.12.68 33.1
81,6 97 26,12,68 107 " 27,11,68 25 20, 3,69 67 " 26,12,68 118 " 27,11,68 25,12,68 19,3,69
97 26 12 68 107 " 25.12.68 33 " 26.12.68 25 20. 3.69 67 " 19. 3.69
25 20. 3.69 67 " 19. 3.69
3-7-1-50 Periste- Panayia 200 26.12.68 64 Alona 24.12.68 rona F.S.
78.5 3-7-3-90 Akaki Malounda 240 26.12.68 85 Palekhori 25.12.68
3-7-7-85 Skylloura Ayios 27 8. 1.69 8 Sysklipos 7 1.69
76.1 76 11 8. 1.69 95 20. 3.69 112 11 19. 3.69
3-7-8-60 Ovgos Kyra 72 20. 3.69 112 " 20. 3.69
3-7-9-50 Serakhis Morphou Dam 260 26,12.68 23 7 20.3.69 24.12.68 Spillway
457.6 133 20. 3.69 25 " 25.12.68 18. 3.69
6-1-1-80 Ayios Konbia 21 26 12.68 95 Makheras 2.12.68
0nourrios 1:5 26 19.3.69 53 Mandra tou Kambiou 25.12.68
6-1-1-85 Pedhieos Kambia 58 26.12.68 95 Makheras 24.12.68
29.5 Monastry 25.12.68 19. 3.69 53 Mandra tou 18. 3.69 Kambiou
6-5-3-15 Yialias Nisou 43 26 12,68 22 Perakhaio 24.12.68
93.3 6-5-2-95 Alykos Ayios 14.5 19. 3.69 50 " 25.12.68 19. 3.69 19. 3.69 19. 3.69
6-5-3-95 Yialias Pyroi 90 26.12.68 22 " 24.12.68 25.12.68
125 19. 3.69 50 11 19. 3.69

Gauging	River &	Tacaki		eak Flow		Rainfall		
Station No.	Area (km²)	Location	m ³ /s	Date	mm	Place	Date	
8-4-3-40	Tremithios	Ayia Anna	39	26,12,68	41 86	Kornos F.S	24.12.68 25.12.68	
t e e e e e e e e e e e e e e e e e e e			24	20. 1.69	. 38 18	99	19. 1.69	
		\$	21	19. 3.69	23 43	99	18. 3.69 19. 3.69	
8-4-5-40	Tremithios 150.6	Kiti Dam Spillway	25	20. 1.69	38 .18	17	19. 1.69 20. 1.69	
8-5-1-90	Pousis	Mazotos	14	22. 1.69	30	Monastry	21. 1.69	
8-7-3-60	58.8 Mylou 31.8	Kornos	-31	26.12.68	18 41 86	Kornos F.S	22, 1,69 24,12.68 25,12,68	
8-7-4-80	Syrgatis	Skarinou	66 92	18, 6,69 26,12,68	22 41	Lefkara Pano	18. 6.69 24.12.68	
	181,1	. 3	68	20. 1.69	90 58 22	99	25.12.68 19. 1.69 20. 1.69	
			29	19, 3,69	38	99	18. 3.69 19. 3.69	
8-8-2-50	Maroni 30,3	Vavla	49 25	18, 6,69 26,1 2 ,68	22 76 89	Kornos F.S Ora P.S.	18. 6.69 24.12.68 25.12.68	
	50, 5		21	19. 3.69	38	Dhrys Kato	18. 3.69 19. 3.69	
8-8-3-30	Maroni	Khiro- kitia	25	26,12.68	76	Ora P.S.	24.12.68	
	53.6		22	19. 3.69	89 38 27	Dhrys Kato	25.12.68 18. 3.69 19. 3.69	
8-9-7-20	Vasilikos	Kalavasos Mines	75	26.12.68		Kellakia	24.12.68	
8-9-7-50	106.6 Vasilikos 135.7	Kalavasos	80	26,12,68	98 53 98	99	25.12.68 24.12.68 25.12.68	
9-2-3-85	Yermasyia 109.8		72	26,12.68 12. 1,69	165 70	Arakapas	25.12.68 12. 1.69	
9-2-4-90	Akrounda 27.2	Downstream of Akroun- da Dam		26,12,68	165	99	25.12.68	
9-4-3-90	Garyllis (Mersina)	Upstream of Pole-	16	26,12.68	98	Kalokho- rio	24.12.68	
9-6-7-75	4.6 Zygos	midhia Dar Khalassa	28	27,11,68	104 46	(L'ssol) " Ay, Theo-	25.12.68 26,11.68	
	124.1		137	26,12,68	92° 72	dhoros "	27.11.68 24.12.68	
9-6-9-05	Kouris & Kryos	Khalassa	34	28.11.68	180 82	Amiandos Pano	25,12,68	
	169.9		250	26.12.68	154 104 190	99 99 99	27.11.68 24.12.68 25.12.68	
			72	12. 1.69	56 27	79 78	11. 1.69	
9-8-1-95	Evdhimou 35.4	Evdhimou	26 16	30. 3.69 26.12.68	85 122 54	Pakhna 11	19. 3.69 25.12.68 26.12.68	

2.5.1.2 Automatic

Water Level Recorders in operation

At the end of the hydrological year the following automatic water level recorders were in operation:-

Gauging Station No.	Stream	Location	Co-ordinates
1-1-3-95	Khapotami	Kissousa	VD 805513
1-1-7-95	Khapotami	Kouklia	VD 627383
1-2-6-95	Dhiarizos	Philousa	VD 754575
1-2-7-90	Dhiarizos	Kouklia	VD 601411
1-4-4-50	Ezouza	Kannaviou	VD 610633
1-4-9-80	Ezouza	Akhelia	VD 524444
1-6-2-80	Mavrokolymbos	Potima	VD 446567
1-6-4-60	Xeros	Peyia	VD 437580
1-8-2-80	Avgas	Toxeftra (Akamas)	VD 394644
2-2-3-95	Khrysokhou	Skoulli	VD 497709
2-2-6-90	Stavros-tis-Psokas	Evretou	VD 520705
2-3-8-95	Yialia	Kato Yialia	VD 549848
2-4-2-95	Xeros	Ayia Marina	VD 560870
2-4-7-60	Livadhi	Paleambela	VD 602906 VD 717857
2-7-2-75	Pyrgos	Phileyia Limnitis Saw Mill	VD 737822
2-8-3-10	Limnitis	Potamos-tou-Kambou	VD 826892
2-9-4-90	Kambos	Karavostasi	VD 852889
3-1-3-95	Xeros Marathasa	The state of the s	
3-2-1-00		Upstream of Kalopa- nayiotis Dam	VD 842733
3-2-1-95	Marathasa	Kalopanayiotis Dam	VD 841739
3-2-2-90	Marathasa	Upstream of Lefka	VD 852795
3-2-4-95	Marathasa	Karavostasi	VD 863895
3-3-1-70	Ayios Nicolaos	Kakopetria	VD 900707
3-3-2-60	Platania	Kakopetria	VD 927698
3-3-3-95	Karyotis	Evrykhou	VD 906773
3-3-5-95	Karyotis	Pendayia	VD 883902
3-4-2-90	Atsas	Evrykhou	VD 931810
3-5-3-90	Asinou	Nikitari	VD 997820
3-5-4-40	Elea	Vizakia	WD 018806
3-5-7-80	Elea	Ghasiveran	VD 914914
3-7-1-50	Peristerona	Panayia Forest Station	WD 075754
3-7-3-90	Akaki	Malounda	WD 163783
3-7-5-70	Merika	Paleometokho	WD 175874
3-7-5-85	Kokkinotrimithia	Kokkinotrimithia	WD 1509.06
3-7-7-85	Skylloura	Ayios Vasilios	WD 156964
3-7-8-60	Ovgos	Kyra	WD 050964
3-7-9-50	Serakhis	Morphou Dam	WD 007948
3-8-6-50	Aloupos	Aloupos Chiftlik	VE 980018
4-2-3-70	Panagra	N'sia-Kyrenia Road	WE 077119
4-4-2-50	Boghaz	Kyrenia Road Forest	WE 296077
4-7-1-75	Boghaz	Akanthou	WE 636142
4-5-5-90	Alakati	Platymatis	WE 455105
5-2-3-85	Melini	Ayia Trias	XE 125337
5-3-4-85	Laris	Rizokarpaso	XE 218405
5-9-4-90	Kharangas	Boghaz (F/sta)	WE 883100
6-1-1-85	Pedhieos	Kambia	WD 224741
6-1-1-80	Ayios Onoufrios	Kambia	WD 225735
6-1-5-50	Vathis	Athalassa	WD 345867
6-5-3-15	Yialias	Nisou	WE 359756
6-5-2-95	Alikos	Ayios Sozomenos	WD 413808

	-		-
Gauging Station No.	Stream	Location	Co-Ordinates
6-5-3-95	Yialias	Pyroi	WD 446824
7-1-7-50	Kolopannes	Kalopsidha	WD 746842
7-1-2-80	Ayios Yeorgios	Akhna Polic Station	WD 750814
7-1-3-80	Avgorou	Avgorou	WD 765800
7-1-4-50	Phrenaros	Phrenaros	WD 804800
7-1-6-80	Ayios Loucas	Ayios Loucas Lake	WD 827871
7-1-6-85	Ayios Loucas		WD 834865
1-1-0-0)	Lake	Ayios Loucas Lake	WD 034005
7-2-3-50	Liopetri	Upstream of Liopetri	WD 806732
		Dam	
7-2-7-05	Paralimni Lake	Paralimni	WD 892801
	Outflow		
8-2-1-90	Aradhippou	N'sia-L'ca road	WD 517683
8-2-2-90	Aradhippou	Panayia Yematousa	WD 516689
8-4-3-40	Tremithios	Ayia Anna	WD 442668
8-4-5-40	Tremithios	Kiti Dam	WD 510590
8-5-1-90	Bouzis	Mazotos	WD 472518
8-6-3-50	Mavraris	Alaminos	WD 398519
	(Xeropotamos)		
8-7-3-60	Mylou	Kornos	WD 332613
8-7-4-80	Syrkatis	Skarinou Station	WD 343535
8-8-2-50	Maroni	Vavla	WD 261558
8-8-3-30	Maroni	Khirokitia	WD 317503
8-9-7-20	Vasilikos	Kalavasos Mine	WD 256503
8-9-7-50	Vasilikos	Kalavasos	WD 257472
9-2-3-85	Yermasoyia	Phinikaria	WD 09 3 475
1-2-5-07	IGIMEBOJIA	Irrigation Weir	(1) C) 341.)
9-2-4-90	Akrounda	Downstream of	
7-2-4-70	TAL OUTGA	Akrounda Dam	WD 070477
9-2-5-95	Vormagorria	Yermasoyia Police	WD 081397
7-2-7-97	Yermasoyia	Station	MD 001331
9-4-3-80	Garyllis	Upstream of	VD 977450
1 7 3 00		Polemidhia Dam	12 711470
9-4-3-90	Garyllis(Mer-	Upstream of	VD 990435
1 7 7 70	sina Trib.)	Polemidhia Dam	12 775457
9-4-4-50	Garyllis	Polemidhia (Down-	WD 009396
7 7 70	dor's rrip	stream of Dam)	WD 007370
9-6-4-95	Kouris	Khalassa	VD 920470
9-6-9-05	Kouris & Kryos	Khalassa	VD 921466
9-6-7-75	Zyghos	Khalassa	VD 941471
9-6-9-89	Erimi Irrigation	Erimi	VD 924372
7	Channel		716471
9-8-1-95	Evdhimou	Evdhiomou	VD 780397
			1900)
Personal Manual Control State And State Control	-	to the first of the property to the state of	

2.5.1.3 Stream (River) Discharges

The discharges which could be measured during the year at the Gauging stations described in previous paragraph are as follows:-

Gauging Station No.	Catchment	Rainfal during 1968-69 10°cu.m	Discharge during 1968-69 10 ⁶ cu.m	Meximun dischargo in a day 10 ⁶ cu.m	Peak discharge m ³ /S
1-1-3-95	Khapetami - Kissousa	48.6	20.7	2.16	54
1-1-7-95	Khapotami - Kouklia	134.4	61.5	4.17	120 -
1-2-6-95	Dhiarizos - Philousa	163.7	70.0	5.00	150
1-2-7-90	Dhiarizos - Kouklia	314.6	133.0	8,00	300
1-4-4-50	Ezouza - Kannaviou	92.6	30.0	2,16	49
1-4-9-80	Ezouza - Akhelia	217.6	64.0	5,18	127
1-6-2-80	Mavrokolymbos-Potima	42,9	6.0	0.38	. 14.5
1-6-4-60	Xeros - Peyia	16,4	2.0	0.11	15.0
2-2-3-95	Khrysokhou - Skoulli	68.5	19.0.	0.91	51
2-2-6-90	Stavros-tis-Psoka- Evretou	99.6	39,0	7.20	145
2-3-8-95	Yialia-Kato Yialia	19.4	3.2	0.13	2.2
2-4-7-60	Livadhi-Paleambela	39.1	7.7	0.73	21
2-7-2-75	Pyrgos-Phileyia	41.5	21.0	1.56	37
2-8-3-10	Limnitis-Limnitis	.53.9	25.7	1.94	. 46
2-9-4-90	Kambos-Potamos tou Kambou	42.8	4.1	0.35	11.5
3-2-1-85	Marathasa-Upstream of Kalopanayiotis	34.9	17.5.	1.21	25
3-2-2-90	Dam Marathasa-Upstream	64.8	21.8	1 01	26
	of Lefka Dam	04.0	21.0	1.21	20
3-2-4-95	Marathasa-Karavosta- si	81.5	12.0	0.49	15
3-3-1-70	Ayios Nicolaos- Kakopetria	24.6	22,8	0,72	- 26;
3-3-2-60	Platania-Kakopet- ria	14.6.	6.7	0.16	6,0
3-3-3-95	Karyotis-Evrykhou'	77.7	36,0	1.47	47
3-3-5-95	Karyotis-Pendayia	96,6	30.0	2.25	49
3-4-2-90	Atsas-Evrykhou	29.5	8.7	0.66	15.5
3-5-3-90	Asinou-Nikitari	14.9	3.1	0.41	.7.4
3-5-4-40	Eloa-Vizakia	77.2	27.0	2.76	97
3-7-1-50	Peristerona-Panayia Forest Station	80.9	38,9	7.20	200
3-7-3-90	Akaki-Malounda	85.9	45.0	7.78	240
3-7-5-85	Kokkinotrimithia- Kokkinotrimitha	13,2	0.24	0.19	12
3-7-7-85	Skylloura-Ayios Vasilios	54.7	10,1	1.47	95
3-7-8-60	Ovgos-Kyra	122,2	6,60	1.58	72
3-7-9-50	Serakhis-Morphou				
	Dam Spillway	321.7	51.0	7.78	260
3-8-6-50	Aloupos-Aloupos Chiftlik	45.7	2.8	0.32	12.5
4-4-2-50	Boghaz-Kyrenia Road Forest	5,2	0.74	0.06	5.4
4-7-1-75	Boghaz-Akantou	7.9	0.41	0.02	2.5
4-5-5-90	Alakati-Platymatis	11.9	0.79	0.04	8.9
5-2-3-85	Molini-Ayia Trias	2.8	0.78	0.11	6.2
6-1-1-85	Pedhicos-Kambia	28.9	13.0	1.81	58.0
6-1-1-80	Ayios Onoufrios- Kambia	14.3	8,60	0.99	26
	LOUID LO				

	and adjustice on the other party and				
Gauging		Rainfall	Discharge	Maximum	Peak
Station	Catelment	during	during	discharge	discharge
No.		1968-69	1968-69	in a day	m^3/s
		10 ⁶ cu.m	10°cu.m	10 ⁶ cu.m	
6-1-5-50	Vathis-Athalassa	15.6	0.61	0.07	8.7
6-5-3-15	Yialias-Nisou	68.5	28.4	2.94	120
6-5-2-95	Alikos-Ayios	47.5	4.53	0.23	14.5
6-5-3-95	Sozomenos Yialias-Pyroi	135.7	29.4	3.11	125
7-1-2-80	Ayios Yeorghios-Akhna				
	Police Station	21,0	0.36	0.10	1.6
7-1-3-80	Avgorou-Avgorou	12.2	0.003	0.001	0.02
7-1-4-50	Phrenaros-Phrenaros	5.9	0.017	0.003	0.39
7-1-6-80	Ayios Louka—Ayios Loukas Lake	#	0.043	0.008	0.16
7-2-3-50	Liopetri Upstream of Liopetri Dam	5.4	0.73	0,20	11.
7-2-7-05	Paralimni Lake Out Flow—Paralimni	12.2	2,88	0.11	1.55
8-2-1-90	Aradhippou-N'sia L'ca Road	16.8	0.80	0.06	2.9.
8-2-2-90	Aradhippou—Panayia Yematousa	9.5	0.83	0.05	9.4
8-4-3-40	Tremithios-Ayia Anna	51.7	13.7	1.08	39
8-4-5-40	Tremithios-Kiti Dam	85.8	8, 27	0.65	25
8-5-1-90	Spillway Pouzis-Mazotos				
8-6-3-50	Mavrakis-Alaminos	34.8 17.9	2.21	0.33	14 8.1
8-7-3-60	Mylou-Kornos	22.9	7,70	0.83	66
8-7-4-80	Syrgatis-Skarinou				
	Station	141.8	29.3	2.25	92
8-8-2-50	Maroni-Vavla	28,5	10.6	1.04	25
8-8-3-30	Maroni-Khirokitia	46.3	11.1	0.86	25
8-9-7-20	Vasilikos-Kalavasos Mines	95.0	30.8	1.99	75
8-9-7-50	Vasilikos-Kalavasos	115.8	36.3	2.38	80
9-2-3-85	Yermasoyia-Phini- karia	107.4	50.5	7.72	- 290
9-2-4-90	Akrounda Downstream of Akrounda Dam	23.7	7.95	0.77	32
9-2-5-95	Yermasoyia-Yermasc- yia Police Station	162.5	14.6	0,82	18:
9-4-3-90	Garyllis (Mersina) Upstream of Pole- midhia Dam	3,7	0.35	0.10	16
9-6-9-05	Kouris&Kryos-Khalassa	210,2	110.0	8.64	250
9-6-7-75	Zyghos-Khalassa	138.9	62.0	4.75	137
9-8-1-95	Evdhimou-Evdhimou	36,6	5.75	0.29	16
				-	L

2.5.1.4 Spring Discharges

The majority of the observed springs are gauged on a routine basis at different frequencies, while a small number of springs are gauged only for a temporary period after the request of another interested Departmental division.

During the Hydrological year 2508 spring discharges were measured, averaging to 209 measurements every month. The output of 237 springs is being measured regularly, 179 of these every month, 11 every two months, 13 every three months, 12 every four months, 22 every six months; In addition 60 springs were measured for a certain period during the year.

Due to the above normal precipitation during the current hydrological year all over Cyprus, there was a considerable increase of flow of all springs throughout the year; most springs reached their maximum flow ever known.

On the Troodos mountains all springs maintained a high output throughout the year, some of them exceeding the maximum ever measured. On the southern slopes of Troodos range, Trozina Spring, on Pakhna formation, reached its maximum, 330 1/s, which is the maximum discharge ever measured in any other spring in Cyprus.

On the Kyrenia range almost all springs exceeded the maximum ever previously known; Kephalovrysos (Lapithos) 125 1/s, Kephalovrysos (Karavas) 82 1/s, Kephalovrysos (Kythrea) 240 1/s, - this is the maximum since 1945 - Ayios Nicolaos (Dhavlos) 15.5 1/s.

For the purpose of continuous observations water level recorders were installed on Kephalovrysos springs at Karavas and Kythrea; Kythrea spring indicated a steady increase of flow after rainfall, while Karavas spring experienced an immediate response just after rainfall, the high flow receding back to normal after a short period.

In the central Mesaoria Plain the flow of chains of wells followed the same behaviour which was observed in most springs on the Kyrenia and Troodos mountains.

2.5.1.5 Chemical Analyses

During the year 6084 samples of water were sent to the Government Analyst for partial chemical analyses. Of these 744 samples were taken from springs, wells or boreholes which are used or proposed as water supply sources. The remaining 5340 samples derived from springs, observation boreholes and from other miscellaneous sources. In addition 600 samples taken from boreholes and rivers were sent to the Analyst of the Agricultural Department for full analysis including Boron.

Also 789 samples of water taken from observation boreholes in the hydrological survey areas were analysed by the water Resources Division for chloride content.

2.5 1.6 Bacteriological Analyses

Water Supply	Number of samples	Number of unsatisfactory	semples
Nicosia Famagusta Limassol Larnaca Paphos Kyrenia	505 194 65 196 20 26	89 36 10 9	
Totals	1006	144	

At Nicosia most of the unsatisfactory samples came from private boreholes which supply water to Nicosia water Board. All chlorinated samples at all reservoirs were satisfactory.

The unsatisfactory samples at Limassol, Famagusta and Larnaca were usually of unchlorinated water. All chlorinated samples at the main reservoirs were satisfactory.

2.5.1.7 Suspended Sediment analysis

In view of the future construction of large dams in Cyprus and the problem arising from reservoir sedimentation a sediment aampling program was initiated. Though not very intensive the program provided for sampling during routine visits to the flow gauging stations, and additional sampling during floods in as many rivers as possible.

During the year approximately 270 samples of river water were taken for suspended sediment analysis. Emphasis was given to the rivers in the Paphos area where several samples of flood water were taken and the suspended sediment content was determined. These formed the basis of the report on sediment transport prepared by Ingledow and Associates Ltd.

2.5.1.8 New stream gauging sites

During the year under review 4 new stream gauging sites were completed and automatic water level recorders were installed,

- (i) Vasilikos River near the coast: Construction of a broad crested weir V shaped (slope 1:20) 40 ft, wide.
- (ii) Pedhieos River near Mia Milia: Stabilization of the river bed under the old bridge on Nicosia Mia Milia road by V shaped structure.
- (iii) Ovgos River on Ovgos Dam: Installation of a water level recorder on Ovgos Dam spillway.
- (iv) Tremithos River upstream of Kiti Dam: Installation of a water level recorder on the new bridge on Larnaca Limassol main road using the stabilized river bed under the bridge.


2.5.1.9 Repairs and improvements to the existing stream gauging stations

- (i) Serakhis & Ovgos River near Morphou: The banks of this station were eroded by the floods of December 1968; whilst under repair in March 1969 a second high flood occurred, so the station suffered serious damages and became completely useless.
- (ii) Ayios Onoufrios River near Kambia: Repairs to the banks inich were eroded by the floods of March 1969.


- (iii) Peristerona River near Panayia F.S.: Repairs to the apron which was eroded by the floods.
 - (iv) Akaki River near Malounda: Improvements to the lower section of the flow gauging station and repairs to the apron which suffered serious damages by the floods.
- (v) Ayios Nicolaos River near Kakopetria: Alterations to the lower section of the station, replacing the 4' x 6" notch by a V (slope 1:10) 20 ft wide, and repairs to the apron eroded by the floods.
- (vi) Dhiarizos River near Kouklia: Alterations to the lower section of the station, replacing the 2' x 6" notch by a V (slope 1:20) 40 ft. wide, and repairs to the apron which was undermined by the floods:
- (vii) Karyotis River near Pendayis: Removal of the gravels accumulated along the station.
- (viii) Karyotis River near Evrykhou: Repairs to the sill and apron which sufferred serious damages by the floods.
- (ix) Limnitis River near Limnitis Saw Mill: Repairs and improvements to the lower section of the station.
- (x) Vasilikos River near Kalavasos: Alterations to the lower section of the station replacing the 2' x 6" notch by a V (slope 1:20)40 ft wide, and repairs to the apron which was undermined by the floods.

2.5.1.10 Cost of Hydrological Observations & Reserch

		Approved Estimated Cost	Actual Expenditure
a)	Hydrological observations & Research	€ 17 500	15. 317
ъ)	Construction & Maintenance of Measuring weirs	€ 8.330	7.227
	Total	£25 830	22 544



Drilling for water in the limestone of Kyrenia range.



Milikouri Irrigation
Construction of Subsurface Weir.

2.6. Ground Hydrology Work

The Hydrological Surveys of all the water bearing systems of the island which were started at a small scale before 1960 and since then they were progressively amounting in scale, have, by 1969, been completed.

Through the Hydrological Surveys all wells, boreholes, springs and chains-of-wells have been registered and plotted on maps. A dense net-work of observation boreholes has also been levelled.

The only extension of the Hydrological Survey areas made during the year under review was that of Ayios Amvrosios, Kalogrea and Akanthou where all the wells have been registered and plotted.

The same type of survey also covered the small but important aquifer of Tsakkistra-Kambos villages.

On page 78, it is shown the areas covered by the Hydrological surveys.

The Hydrological Survey: areas are covered by a dense network of selected observation wells in which the water level is being measured twice each year, during the dry season (November) and the wet season (March) so that approximate minimum and maximum elevations of the water-table are determined.

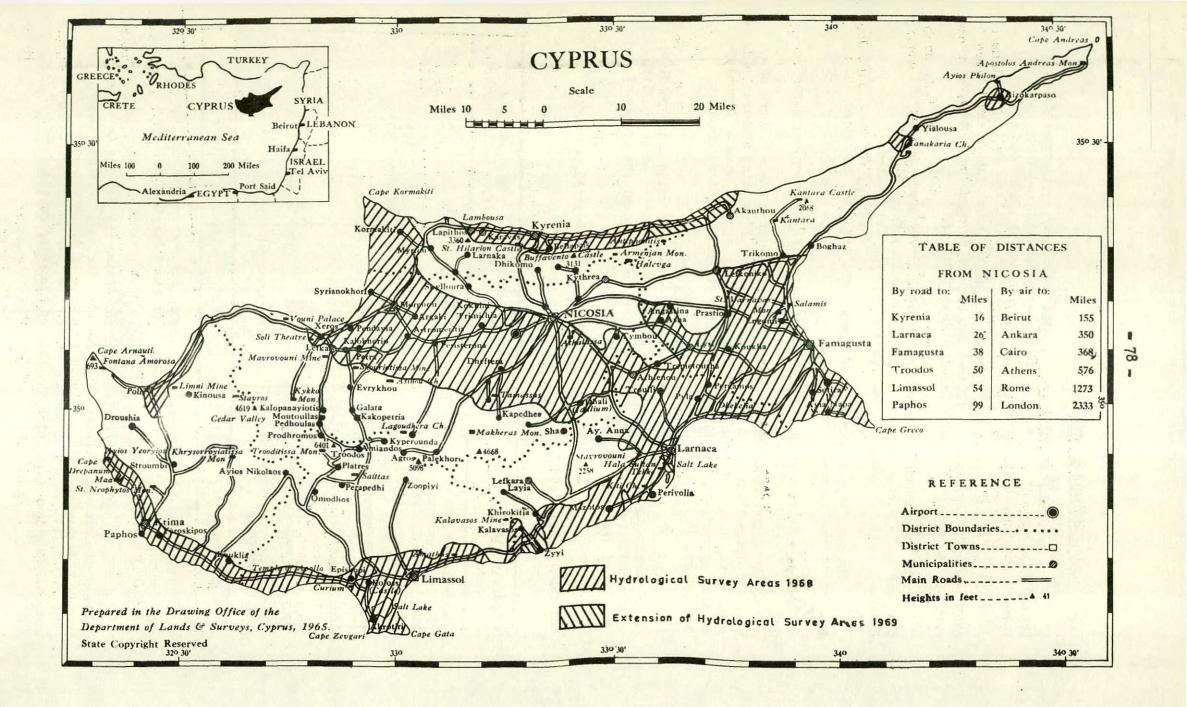
Out of a large portion of the above network of wells and boreholes, water samples are taken twice each year for determination of the quality of the water in the dry and wet season for evaluation of the trends of quality of the water resources of each aquifer.

Analytically the observation network is distributed, throughout the island, as follows:

Hydrological Area	Water levels from wells/boreholes	Water samples from wells/boreholes
Western Mesaoria	516	201
Central Mesaoria	569	170
S.E. Mesaoria (F/sta)	771	282
S.E. Mesaoria (L'ca)	376	165
Kyrenia Region	260	90
Akrotiri-Phassouri	224	144
Yermasoyia-Moni-Pyrgos	153	45
Zygi-Maroni-Kalavassos Ayios Theodhoros	110	30
S. W. Paphos	303	82
Polis Khrysochou Region	92	60
Lapathos-Ay. Andronikos- Rizokarpaso	108	31
Total	3482	1300

From the above observations, Ground water elevation contour maps and isosalinity contour maps have been prepared for each aquifer for March and November 1969.

The annual questionnaire was also carried out for the determination of the groundwater extraction for the year under review. This questionnaire was greatly assisted this year by the water-meter readings. The reliability of the estimation of the groundwater extraction is continuously increasing with the help of the water meters.



In general the groundwater extraction was by proportion decreased last year due to the exceptionally wet year. The irrigation period was shorter than the usual.

The effects of the decreased extraction and the exceptionally heavy rainfalls are indicated on the following table which shows a list of representative boreholes with their respective water levels of 1968 and 1969.

Selected observation boreholes where the general groundwater situation is shown.

		April 10 mary	Water-1	evel a.m.	l.s. in	meters		r level
Serial BH No.	Hydr. No.	Village	1 9	6 8	19	6 9		ecrease
			March	Novem.	March	Novem.	March 68-69	Novem 68-69
168/50 44/62 150/54 1/55 113/56 209/56 15/62 18/62 27/62 50/53 50/56 49/54 20/63 22/63 51/51 76/56 79/56 246/57 70/51 12/63 88/54 51/63 13/63 107/61	309 1695 15 61 76 117 875 228 285 558 192 134 1516 1518 774 972 975 D438 D 66 806	Morphou " Syrianochori " " " K. Varosha Ay. Memmon Ay. Loukas Dherynia Liopetri Makrasyka Paralimni " Phrenaros " " Xylophagou Ormidhia Cherkes Chiflic Kolossi Limassol Zakaki Yermasoyia	+25.34 +18.90 + 0.74 + 1.12 - 1.89 - 1.64 - 5.57 - 1.98 - 3.29 - 0.32 + 4.28 +36.05 +19.33 + 5.69 +10.89 + 3.82 + 8.04 +15.28 +46.37 + 1.03	+21.23 +10.49 - 0.07 - 3.71 - 3.77 - 4.06 - 6.24 - 3.13 - 4.80 - 1.09 + 3.63 +36.47 +19.33 + 5.57 + 9.89 + 1.18 + 7.96 +15.25 +46.90 + 0.47 + 1.16 + 0.23 - 0.54 + 1.93	+27.25 + 0.56 - 1.58 - 2.33 - 2.36 - 5.64 - 2.18 - 3.41 + 3.68 +20.37 + 6.91 	+22.32 +17.07 + 0.51 - 1.91 - 2.53 - 3.23 - 4.77 - 1.05 - 3.25 + 0.24 + 3.04 +36.92 +21.17 + 6.10 +10.25 - 0.40 + 8.25 +15.25 +47.38 + 1.05 + 2.09 + 0.08 +17.67	+1.91 -0.18 -0.46 -0.44 -0.72 -0.07 -0.20 -0.12 -0.60 +1.04 +1.22 -0.56 +0.47 -0.56	+1.09 +6.58 + 0.58 + 1.40 + 1.24 + 0.83 + 1.47 + 2.08 + 1.55 + 1.33 - 0.59 + 0.45 + 1.84 + 0.53 + 0.36 - 1.58 + 0.29 + 0.0 + 0.48 + 0.58 + 0.58 + 0.58 + 0.58 + 0.62 + 15.74

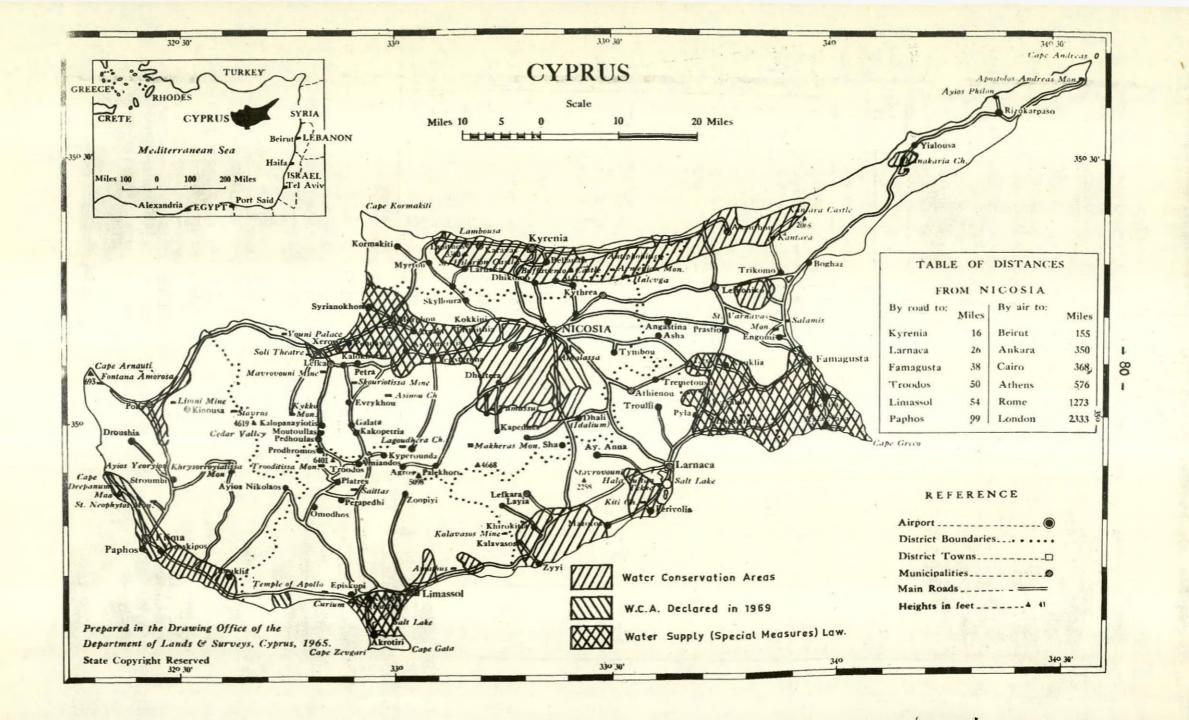
2.6.1 Control and Conservation of Groundwater

2.6.1.1 a) Water Conservation Areas (Wells Law cap. 351)

An area is declared as a Water Conservation Area when its water resources are being overexploited or the pumping trends are such that will affect the quantity or quality of the water of that area.

On page 80, it is shown the areas which have been declared as "Water Conservation Areas" under the Well's Law Cap. 351.

Applications for well permits falling within a water conservation area are being sent by the District Officers to the Water Development Department for technical advice and recommendation. These recommendations which are based on the knowledge of the existing water situation of each aquifer, the development in the area and the existence of other wells or boreholes, chairs-of-wells and springs as well as any other Government water-works, are mandatory to the District Officer.



2.6.1.2 b) Water Supply (special measures) Law, 32/64

The major aquifers of South-Eastern Mesaoria, Western-Mesaoria and Akrotiri aquifer, which were declared as water conservation areas in the past, have been covered by the water supply (Special Measures) Law in the last two years, whose purpose is to further and more efficiently protect and control the water resources (see page 80).

- (i) The District Officer, with the concurrence of the Director of Water Development can withdraw any permit for any well or can apply any modifications on the extraction of water as required.
- (ii) On the permits which are renewed yearly, conditions are imposed regarding the quantity of water to be extracted, the method of extraction the area to be irrigated, the measurement of extracted water, the conveyance of water and the utilization of water.

Analytically the number of applications received for permits of drilling of new boreholes and cleaning and enlarging of existing boreholes are as follows:

Falling within	No. of app	lications
Water supply (Special Measures) Law, areas Water conservation areas Non-conservation areas	Name of the state	2096 1016 818
Total		3930

2.6.1.3 c) Water-meters

The implementation of the water supply (Special Measures)
Law started by reconsidering the conditions of the operation
of wells and boreholes and the installation of water meters.

Analytically the following water-meters have been installed:

Region	Water-neters installed by 1968	Water neters installed in 1969	Total
Western Mesaoria South-Eastern Mesaoria Akrotiri-Peninsula	181 365 322	217 103 33	398 468 355
Tot.al		Control of the second s	1221

2.7 Special Hydrological studies

2.7.1.1 Evaporation control experiment

An experiment on evaporation control was undertaken as part of the Department's activities in Hydrological Research, with the objective of testing the effect of monolayers in reducing evaporation from open reservoirs in Cyprus

The Yermasoyia dam was chosen as suitable for this purpose, having a relatively large surface area and at the same time offering possibilities for accurate hydrological measurements. A temporary meteorological station was also set up next to the dam for providing control meteorological data.

During the experiment an evaporation retardant under the name Alfol WV 10 was used, 400 kg of which were donated to the Cyprus Government by the Federal Republic of Germany.

The experiment was conducted for two consecutive periods of about 5 days each, at the end of July 1969. The water surface in the dam was covered with Alfol WV 10 only during the second period. During both periods several accurate hydrological and meteorological measurements were taken which were used to work out a water balance for every period leading to conclusions on the quantity of water saved during the second period.

From the above experiment it was concluded that evaporation losses during the Summer months can be reduced by approximately 30%. In the present case, for the period studied, evaporation was reduced by 2.5 mm/day corresponding to about 2700 m³ of water. The cost of the water saved was estimated to be of the order of 5 mils per m³.

More details concerning the experimental procedure and the data collected as well as the method of calculation can be found in Report No. H/3 under registration No 4353 of the Department's Library.

2.8 Engineering Geology

The work carried out by the Engineering Geology Branch was in essence a continuation of the work started in 1968. This has as its mainstay the geologic study of proposed sites for dam-construction and can be sub-divided into at least three phases.

In the first phase combined visits, by the engineers and geologist in charge, are made to various river basins where all possible sites for dam-construction are examined. Short geologic reports of a resonnaissance type are submitted and upon consideration of these the most promising sites are selected for further geologic study. At least twenty such visits were made and an equivalent number of reports submitted for streams in various parts of the island.

Geologic mapping of the dam-site and reservoir areas constitutes the second phase of the investigation. This detailed work is carried out on large-scale base maps prepared by the Department and has as its aim the recording of all the geologic features - stratigraphy, lithology, structure, state of bedrock, hydrology - that are likely to affect the stability and watertightness of the proposed structure. All the above data together with the geologic maps prepared, are compiled into a detailed report in which recommendations are made for further subsurface investigations so that more information is obtained on features not apparent at surface. During the year under review six such a ports were prepared by C. Xenophontos, Geologist as follows:-


- 1. Reconnaissance Geological Investigations of Kambos (Upstream)
 Dam-Site and Reservoir Areas.
- 2. Reconnaissance Geological Investigations of Phlevas Dam-Site and Reservoir Areas.
- 3. Reconnaissance Geological Investigations of the Katouris proposed Dam-Site and Reservoir Areas.
- 4. Reconnaissance Geological Investigations of the Phlasou Dam-Site and Reservoir Areas.
- 5. Geological Reconnaissance of Sarama Dam-Site-Stavros tis Psokas River - Polis Area
- 6. Geological Reconnaissance of Evretou Dam-Site-Stavros tis Psokas River Polis Area.

Sub-surface investigations in the form of boreholes adits and trenches constitute the third phase, after which a final geologic report, embracing all the available data, is prepared. One such report was submitted in 1968, entitled,


Famagusta Water Supply, Khirokitia Project Phrenaros Reservoir. Geological and Foundation Investigations.

In addition to the above, the investigations for the Palekhori Dam - Kambi Site - were completed and the report is now under preparation. Within the above field, advice was given to the Canadian Contractors, in the form of borehole logging and borehole siting, in the Paphos Feasibility Study Area.

In the field of General Geology work was carried out as and when requested by the other Branches and the findings were incorporated in short reports or memoranda to the people concerned.



One of the Overburden Drills used in foundation investigations



Large shear box test machine used for finding the shear strengh of cohesionless soils and crushed rock.

DIVISION OF PLANNING

By

C.C. Artemis

3.1. General Investigations

These include :-

(a) Material investigations

(b) Detailed geologic map of dam and reservoir sites

(c) Foundation investigations

(d) Laboratory testing

(e) Interpretation of results for design

(f) Reports

Schemes investigated in 1969 were as follows :-

3.1.1 Investigations of Damsites, Reservoirs and Diversion works

1. Asprokremmos dam additional investigations for the C. W. P. P.

Additional investigations at Asprokremmos proposed damsite were started in 1969 and will continue in 1970.

Three percussion and/or diamond rotary boreholes were started. Falling or constant head (Gravity, open ended) permeability tests were carried out in the percussion holes and the usual pressure tests in the rotary drill holes. Samples of the silts and gravels encountered by the percussion holes were recovered and tested for gradation. The materials report on the original investigations at Asprokremmos was prepared in 1969.

3.1.2 Dhiarrizos Diversion to Asprokremmos investigations for the C.W.P.P

Four percussion and/or diamond rotary boreholes were drilled. Permeability tests were carried out in two of the boreholes.

3.1.3 Morokambos dam investigations for the C.W.P.P

These investigations were carried out in 1968. The materials report was completed in 1969.

3.1.4 Kapsala dam investigations for the C.W.P.P.

Investigations started in July, 1968 and were completed by the end of April, 1969.

- Material investigations were carried out and the following were (a) found within a reasonable distance from the proposed damsite.
 - (1) Core material

 - (ii) Filter material (iii) Concrete material
 - (iv) Rip-rap
- Detailed geologic maps of the dam and reservoir sites were prepared.

- (c) After a study of the geologic maps 10 boreholes were drilled and permeability tests carried out. Two tunnel entrances were also excavated.
- (d) Samples of materials were tested
- (e) Reports for materials and foundations investigations will be completed in 1970.

3.1.5 Hoglakovounos dam - Slide area investigations for the C.W.P.P.

- (a) Access roads of a total length of 4 miles were constructed.
- (b) Detailed geologic maps of the dam and reservoir sites were prepared by the Geological Survey Department.
- (c) A major slide area located upstream of the proposed damsite was investigated by drilling 3 boreholes of a total length of 678 ft.
- (d) A report on the findings was prepared.

3,1.6 Nikoklia Dam investigations for the C.W.P.P.

- (a) One percussion hole and 6 No. observation boreholes were drilled with an overburden machine, and a pumping test was then carried out by the Geological Survey Department
- (b) Perforated pipes were established in all boreholes.

3.1.7 Karavas Dam investigations

- (a) Material investigations were carried out and the following were found
 - (i) Core material
 - (ii) Random material
 - (iii) Rip-rap

All the possible locations of borrow areas for filter and concrete materials have been thoroughly inspected in the whole area but the results are negative.

the side of

- (b) Detailed geologic maps of the dam and reservoir sites were prepared.
- (c) After a study of the geologic maps 4 No. boreholes were drilled and permeability tests performed. In addition, 4 No. test pits and one trench were excavated and percolation tests were carried out in the test pits.
- (d) Samples of materials were tested
- (e) A report on the material and foundation investigations was prepared.

3.1.8 Lefkara Dam investigations

Investigations at Lefkara proposed damsite started in 1968 and were completed in 1969

- (a) Access roads of 14,000 ft. total length were constructed in 1968.
- (b) Detailed geologic maps of the dam and reservoir sites were prepared by the Geological Survey Department in 1968.
- (c) After a study of the geologic maps 6 No. boreholes of a total length of 865 ft, were drilled and permeability tests carried out. Perforated pipes were established in all boreholes.

- (d) A shallow trench and two galleries were excavated.
- (e) Materials investigations were carried out and samples were tested. Suitable materials were found within reasonable distance from the damsite.
- (f) The foundations report was prepared.
- (g) The materials report will be completed in 1970.

3.1.9 Kambi Dam investigations

- (a) Arcess roads of about 1 mile total length were constructed.
- (b) Detailed geologic maps of the dam and reservoir sites were prepared.
- (c) 5 No. boreholes were drilled and permeability tests were carried out.
- (d) Perforated pipes were established in all boreholes.
- (e) Two test pits were excavated.
- (f) A report on the foundation investigations will be completed in 1970.

3,1.10 Kyperounda earth reservoir

- (a) Materials investigations were carried out and samples were tested.

 The following materials were found in close proximity to the site.
 - (i) Clay Blanket material
 - (ii) Random material
- (b) 5 No, test pits were excavated at the reservoir site.
- (c) The report on the foundations and materials investigations will be completed in 1970.

3.1.11 Foundation Investigations for structures other than Dams.

- Famagusta Water Supply Khirokitia Project Filtration Plant and Collection Tank
- (a) 16 No, test pits were excavated.
- (b) Representative samples were taken from the test pits and tested in the Laboratory.
- (c) One borehole of 45 ft. depth was drilled.

3.1.12 Famagusta Water Supply - Khirokitia Project

Phrenaros Reservoir

- (a) 8 No. test pits were excavated (total depth 71 ft) and representative samples were tested in the Laboratory.
- (b) Three rotary drill holes with continuous core recovery were drilled totalling 174 ft in length.
- (c) A geological and foundations report was prepared

3.1.13 Investigations for Other Departments

Requests by other government departments and private firms for site investigations were continuously received throughout the year, most of them, however, had to be turned down because of the lack of extra equipment and personnel.

1. Ministry of Labour and Social Insurance, Foundation Investigations at the Hotel and Catering Institute site

After a request from the Ministry of Labour and Social Insurance the Field Investigations Branch undertook and completed the foundation investigation of the Hotel and Catering Institute site.

- (a) 15 No boreholes were drilled with a total depth of 700 ft.
- (b) Two test pits were excavated
- (c) Samples from the drill holes as well as from the test pits were tested in the Laboratory.
- (d) The report on the investigations will be completed early in 1970.

3.2 Dam Foundations

3.2.1 Kalopanayiotis Dan

Readings continued to be taken on the surface monuments established on the left side of the reservoir (looking downstream) to determine horizontal and vertical displacements. The stabilization werks carried out in 1968 appear to have been successful and the magnitude of the movements has been decreasing as predicted.

3.2.2 Polemidhia Dam - Grouting

After completion of the test grouting carried out by the Department in 1968 a final report was prepared with an estimated cost of £100 000 to cover the expenses of all the remaining grouting works required to stop the leakages. Copies of this report were sent to Messrs Sandeman, Kennard and Partners, U.K. and Energoproject, Yugoslavia, consultants who were asked for their views. After their arrival here the matter was discussed with members of the Department and the following course of action was decided:

- (a) To aim at reducing the leakages to a minimum acceptable value instead of stopping them altogether, so as to avoid unnecessary expense.
- (b) To reduce the originally proposed number of holes
- (c) To use more sand and clay and less cement and bentonite in the grout mixture.
- (d) To start the grout curtain at a greater depth.
- (e) To d vide the grouting programme into two phases.

After considering all the above a revised estimate was prepared.

The 1st phase of the works comprised only the treatment of extension Zone V on the east abutment with one row of holes at 8 ft. intervals. The aim of this phase should be to block up the larger cavities and reduce leakage to the minimum possible. This phase should be completed before the filling of the reservoir for the 1970 irrigation period. The estimated cost of the 1st phase was £28 000.

The 2nd phase of the works should be based on the actual results of the 1st phase. If by executing the 1st phase, the excess seepages were to be reduced sufficiently the 2nd phase would not be required; if not then the 2nd phase would be required and should include the additional extension of the curtain to zone VI and the execution of a second row of holes on zones V and IV The estimated cost for the 2nd phase was £26 500.

After the approval of funds the first phase of the works commenced on the 11th August and continued until the end of the year, when about 80% of the work was completed. The remaining 20% will be completed early in 1970.

It is hoped that after the completion of the 1st phase, all the existing activities in zone V will be filled with grout, thus decreasing the excessive seepage considerably.

3.2.3 Kalopanayiotis Dam-Tunnel Grouting

The tunnel of this dam was grouted during construction by Foundation Engineering and Paraskevaides Ltd., joint venture in 1965 but there were still leakages at the rate of 20,000 g.p.d.

The Department undertook the regrouting of this tunnel and the work was executed during the period between 24.3.69 and 31.5.69 with the result of reducing the leakages to about 400 g.p.d.

The treatment consisted of contact grouting between the rock and the concrete lining, and two rings (fan grouting) at the zone of intersection of the tunnel and the clay core.

3.4 Laboratory Branch

The high capacity triaxial machine acquired in 1966 has given a lot of trouble. There were mistakes in the positioning of valves in the plumbing system, leakages etc. The plumbing system is now in order after one of the valves, which was incorrectly connected, was removed and relocated in the system.

A new loading piston and bushing have been ordered so that the leake- e ges can be rectified.

A series of drained tests in which consolidation was carried out against a back pressure were performed on core material for Lefkara Dam in order to determine the effective shear strength parameters of the soil. These sophisticated tests were performed for the first time in Cyprus. In addition, a series of tests to check the operation of the machine and determine any faults were carried out. One major fault was discovered in the variable speed loading mechanism, viz. At low speeds necessary for drained tests and consolidated undrained tests with pore pressure measurement on cohesive soils it was found that the rate of strain imposed on the samples was not constant as it should be. To determine the cause of this malfunction a number of 24 hr. tests using a recording voltmeter were performed in collaboration with the Public Works Department in order to find out whether flactuation in the mains voltage was the cause. These tests showed that the root of the trouble lay elsewhere and actually was mechanical. We are now in consultation with the manufacturers and it is hoped that the machine will eventually be repaired and fully commissioned in 1970. This machine will greatly increase the range of tests that can be carried out in the Laboratory and will in fact fill a long felt gap in determining effective shear strength parameters which are so vital in the design and stability analysis of earth and rockfill dams and their foundations.

During 1969 the following testing facilities were available in the Water Development Department Soils and Concrete Laboratories:

Soils Laboratory 3.4.1

High capacity triaxial machine for up to 4 inc. diameter samples,

Norwegian pore pressure apparatus

Triaxial apparatus for $l^{\frac{1}{2}}$ in. diameter specimens. Shear box test apparatus for 6 x 6 cm, specimens.

Consolidation test apparatus

Unconfined compression test apparatus

Falling and Constant Head Permeameters for horizontal and vertical permeability.

(8) Hydrometers and pippette apparatus

(9) Sets of B.S. Sieves for soil gradation

(10)Sand replacement apparatus

Core cutters (11)

(12)Standard and Modified Proctor Compaction apparatus

(13)Liquid Limit apparatus

(14)Rapid moisture content determination apparatus.

(15)Ovens and moisture content tins

(16)Torsion dial balance

(17)Proctor penetrometers

Item No. (16) was acquired in 1969. In addition a large shear box machine with a wide range of testing speeds has been ordered and is expected early in 1970.

3.4.2 B. Concrete Laboratory

For tests on coarse and fine aggregates, cement and concrete.

(1) Concrete compression testing machines (capacity 250 and 100 tons.)

Sample splitter for aggregates

Sets of B.S. Sieves for aggregate gradation

Aggregate crushing strength apparatus

(2) (3) (4) (5) Silt content, moisture content and specific gravity determination apparatus.

Organic impurities determination apparatus.

- Vicat apparatus for testing false set of cement
- Vicat needle for testing initial and final set of cement (9)

Le Chatelier apparatus for testing soundness of cement (10) Moulds of different sizes for concrete cubes.

- (11)Slump Test and compacting factor apparatus
- (12)Air meter for determination of air content of concrete.

(13)Ovens for moisture content determination

- (14)Double burner hot plate
- (15)Water Distillation apparatus

(16)Curing facilities

Item Nos. (2) and (14) were acquired in 1969.


The enclosed tables show the number and type of tests carried out in the W.D.D. Laboratories for different jobs in 1969.

	FOI Sc No	R W.	RUCT. D.D. ne & er of					me &		FOR		D.D	Il		STIC	ne 8		ımbe		C.W.	P.F			F	DEP	OTHI ARTI	ER (WEN) Nun ts	GOVT TS mber	P.F&	:I ^M			
TESTS	MORPHOU DAM	SYNGRASIS DAM	VRYSOULLES RECHARGE DAW	POLEMIDHIA DAM	MASSARI DAM	LEFKARA DAM	KYPEROUNDA RESERVOIR	KARAVAS DAM	KHIROKITIA RESERVOIR	RAISING OF MORPHOU	FRENAROS RESERVOIR	AYIA VARVARA STAVROVOUNI	ASPROKREMMOS DAM	KAPSALA DAM	NIKOKLIA DAM	HOGLAKOVOUNOS DAM	MOROKAMBOS DAM	KAMBOS DAM	DAM TIS AGAPIS	SARAWA DAM	KALAVASSOS DAM	SYMBOULAS DAM	MONI DAM	P, W, D,	MINISTRY OF LABOUR & SOCIAL INSURANCE	MINISTRY OF EDUCATION	DEPT. OF ANTIQUITIES	ELECTRICITY AUTHORITY OF CYPRUS	HELLENIC MINING COMPANY	INDIVIDUALS	MISCELLANEOUS	TOTAL OF EACH KIND OF TEST	
i Atterberg Limits ii Moisture content iii Standard Proctor iv Sand Replacement v Core Cutters vi Hydrometer vii Permeability viii Triaxial Test ix Shear Box Test x Consolidation xi Silt Content xii Specific Gravity mii Acid Test xiv Insity Density xv Relative Density	2 17	2 1	8 84	3 3 2	4 4 2 27 9	49 27 18 6	20 26 30 23 30 3 1	25 31 24	3 36 27 4	6 13 6 7	4 18 4 4 4 4 4 5	1 1 1 1 3	8	14 16 17 17	283	2	6	3	1 1 1 1 1 1 1 1 1 1 1 1 1 1 1 1 1 1 1 1	2 2 2 2	3 3 3 3 3	1	2	27 4 30 9	5 4 5 8 2 5 3	3	5 12 3 5 2	31	3 2 3 3	4	242	182 390 156 19 84 223 142 152 27 16 249 228 39 18	
Total	19	5	92	11	48	327	133	145	89	51	85	7	20	81	31	4	6	9	5	10	15	5	10	100	32	3	34	35	14	12	491	192	9

Note:

^{*} P.F. & I.: INVESTIGATIONS FOR PRIVATE FIRMS & INDIVIDUALS

Co. A. B. S. C. C. C. B. B. B. C. C. C. B. C.		F	OR INV	ESTIGATIO	NS				FOR	CONSTRU	CTION			
		Sc	cheme and	number o	f tests				Scheme	and num	ber of to	ests		
	C.W.P.P	C.W.P.P.	C.W.P.P.	C.W.P.P.	C.W.P.P.	W.D.D.	W.D.D.	W.D.D.	W.D.D.	W.D.D.	W.D.D.	W.D.D.	W.D.D.	
TESTS	KAPSALA DAW	NIKOKLIA DAM	ASPROKREMMOS DAM	KALAMOU DAM	KHIROKITIA DAM	TENDERS FOR CONCRETE AG.	LEFKARA DAM	KHIROKITIA RESERVOIR	PHRENAROS RESERVOIR	MORPHOU DAM	KOKKINOTRIMITHIA CHANNEL CONSTRUCTION	MISCELLANEOUS	TEST FOR PRIVATE FIRMS	TOTAL OF EACH
Concrete mix design Sieve analysis Specific gravity Water absorption Aggregate Crushing test Los Angeles Abrasion Silt & moisture for sand Organic impuritis Cubes prepared & crushed Slump test Cores crushing strength Acid test Rip - Rap test False set test Irr.channel loading Concrete Air Meter Wet Analysis Fineness Modulus Salinity tests	9 24 33 4 21 19 36 9 6	4 2 7 7 1 2 1 18 4	1 26 3 3 2 1	5 11 12 12 2 4 14 9 20 5	14 28 14 6 5 6 19 19 60 14 4	137 11 11 4 88 88	25 44 23 21 2 42 38 102 25 23	3 106 4 4 5 6 33 33 250 62 10	63 63 140 35	26	95 10 10 25 5 74 74 120	27 14 14 17 4 35 35 78 50 15	227	61 625 128 118 59 31 394 382 1079 155 79 10 4 15 35 58 45 12 25
TOTAL	205	50	59	101	205	339	377	520	426	26	448	332	227	3315



Phrenaros Water Supply
Construction of 30.000 gallons capacity tower tank to satisfy demands for house - to - house water supply of village.



-Profile - levelling- for Lefkara pipeline.

IV. DIVISION OF DESIGN

By

K.C. Hassabis Head of Division

4.1 The Design Division includes three branches

- (i) The Design Branch for dealing with the detailed design work of major projects undertaken by the Department.
- (ii) The Topography Branch which carries out all the surveying work of the Department.
- (iii) The Drawing Office which does most of the drawing work of the Department

4.1.1 Design Branch

The Design branch is manned with qualified Civil Engineers and Irrigation Engineers, and during the year has carried out design work on Dams, Irrigation Networks and Water Supply Projects The most important projects on which work was done during the year included the following:-

4.1.1.1 Famagusta Water Supply Project

The construction of the Main Khirokitia - Phrenaros pipeline of the associated pumping schemes and of Khirokitia Reservoir and which were designed by Water Development Department was carried out mainly during this year, under the overall supervision of the Head of the Design Division. The pipeline was substantially completed and was commissioned on the 30th December 1969. It has an overall length of 63.5 kilometers of Asbestos cement pipes as follows:-

```
500 m.m. dia. (Classes 'B', 'C' & 'D') : 17 440 m. 600 m.m. dia. (Classes 'C' & 'D') : 12 350 m. 650 m.m. dia. (Classes 'B' & 'C' ) : 33 740
```

The main Khirokitia - Phrenaros pipeline is a gravity main and has a maximum carrying capacity of 5.0 Million Gallons per day (22700 m³/day or 945 m³/hr) up to the Larnaca connection, where a maximum of 1.0 Million Gallons per day (4550 m³/day) may eventually be abstracted for Larnaca Water Supply. Beyond this point the maximum capacity of the main is 4.0 Million Gallons per day (18200 m³/day or 758 m³/hr).

4.1.1.2 Khirokitia Reservoir

This is an underground concrete reservoir with a capacity of 450 000 gallons (2 050 cu.m.). The floor elevation of the reservoir is at 650 000 ft (198 meters) A.M S.L.

Attached to the reservoir, is a chlorination house, for the sterilization of the water from the Boreholes and the Treatment plant. The latter will be built at the same site as the above structures and will include settling tanks and rapid gravity sand filters, to treat the water from the proposed Lefkara Dam.

Construction of the reservoir and chlorination house commenced in April 1969 and is expected to be completed early in 1970.

4.1.1.3 Pumping Scheme

These, four schemes will normally provide about 1.0 million gallons per day (190 m /hr,) of water from Boreholes in the Khirokitia - Psematismenos-Vassilikos area to the Reservoir at Khirokitia from where it will be conveyed to Famagusta.

(i) Vasilikos Pumping Scheme

This scheme involves the utilization of Boreholes in the Lower Vasilikos River basin, from which it is expected to pump 40,000 gallons per hour (182 cu m/hr) in the winter months and 20 000 gallons per hour (91 cu m/hr) in the summer months.

From the boreholes the water will be conveyed to a 100,000 gallon (450 cu, m) capacity collecting tank and from these it will be pumped through a 12" steel rising main 24,400 ft. long to Khirokitia

Although originally it was intended to utilize three boreholes lying about 7,000 ft, downstream of the Vassilikos River bridge on the Nicosia-Limassol road, a number of technical reasons nesessitated the drilling of new boreholes upstream of the bridge. This scheme will now include the following:

Two boreholes Nos. 69/69 & 71/69, and the construction of a river cut-off upstream of which water will be collected into a sump well from which it will be pumped to the collecting tank. This change will delay the commissioning of this scheme until 1971

The laying of the 12" pumping main has commenced in June 1969 and will be completed in June 1970.

Borehole Data

BH No. 68/69

Ground elevation: 147.30 ft (44.80 m) A.M.S.L.

Depth of borehole: 58.00 ft (17.38 m) below ground level

Suction: 54.00 ft (16.50 m) " "

: 5" dia. Rising main

: 10" dia Casing Design Yield : 20,000 (91 m³/hr).

BH No. 71/69

Ground elevation: 134.86 ft (41.20 m) A.M.S.L.

Depth of borehole: 138.00 ft (42.08 m) below ground level

Suction: 65.6 ft (20.00 m) " " "

: 517 Rising main dia.

: 10" dia. Casing

: 14,000 gp.hr. (64 m³/hr) Design yield

4.1.1.5 Psematismenos Pumping Scheme

In this scheme borehole No. 16/67 which is expected to yield 15,000 g.p.hr. (68 m/hr), is utilized.

The pumping main is 5287 ft. of 8" dia, steel pipes and 3976 ft. of 10" dia steel pipes, and delivers the water to Khirokitia Reservoir. The main has been installed in 1969. It is expected that this scheme will be put into operation in May 1970.

BH No. 16/67 data Ground elevation

434.12 ft. A. M. S. L.

ft. below ground level Suction 435

: 5" dia. Rising main

Designed yield: 15,000 g.p.hr (68 m³/hr)

Pumping installation

Pleuger 10 stage electrosubmersible pump

Type : P8 3-10a + VT8 - 70A

Motor output : 90 H.P.

Pumping capacity: 15,000 g.p.h. (68 m³/hr)

Pumping Head 700 ft. (214 m)

Cost of pumping /&

Motor : £ 1778.-

4.1.1.6 Khirokitia Pumping Scheme

This includes :

Two boreholes just downstream of the Khirokitia River bridge, of which one borehole will be as standby. The yield is expected to be 20000 g.p.h.

Water is pumped through a 10" dia. steel main which joins the Psematismenos Main, to Khirokitia Reservoir.

The pumping installation on borehole 5/68 and the pumping main have been completed at the end of 1969. This borehole has been operating since the end of December 1969. The installation on the other borehole No.6/70 will be completed early in 1970.

BH No. 5/68 data Ground elevation : 498.68 ft. A.M.S.L.

Suction : 250 ft. below ground level

Rising main : 5"

Pumping head : 425 ft.

Pumping installation

Pleuger 10 stage electrosubmersible pump

Type : Q82 - 10 + VT 8 - 70A, 90 HP.

Pumping capacity : 30 000 g.p.h. (136 m³/hr)

Cost of pump & ..

Motor : £ 1,185.500

BH No. 6/70 data

Ground elevation : 493.85 ft. A.M.S.L.
Suction : 250 ft. below ground level

Rising main : 5" dia.
Pumping head : 425 ft.

Pumping installation

Pleuger 10 stage electrosubmersible pump

Type : Q82 - 10 + VT 8 - 70A, 90 HP. Pumping capacity : 30 000 g.p.h. (136 m³/hr).

Cost of pump &

Motor : £ 1,185.500

4.1.1.7 Khiroktta New Pumping Scheme

This scheme utilizes two boreholes which may yield the following quantities:

BH No. 11/69 : 8,000 g.p.h. (36 cu.m/nr) and BH No. 4/69 : 15,000 g.p.h. (68 cu.m/hr) Water will be pumped through a combined main 2 200 ft of 4" dia galvanised pipes and 2 500 ft. of 6" dia steel pipes to Khirokitia Reservir Construction of this scheme is planned for early 1970 as soon as limit acquisition formalities are completed.

BH No. 11/69

Ground elevation : 789.70 ft. A.M.S.L.

Suction : 400 ft. below ground level

Rising main : 4" dia.

Pumping head: 450 ft, (137 m)

Pumping installation

pleuger 17 stages electrosubmersible pump

Type : Q3 - 17 + V8 - 55Pumping capacity : $8000 \text{ g.p.h.} (36 \text{ m}^3/\text{hr})$

Motor output : 27 HP

Cost of Pump &

Motor : £ 930 000

BH No. 4/69

Ground elevation : 690.60 ft A.M.S.L.

Suction : 350 ft. below ground level

Rising main : 5" dia.
Pumping head : 430 ft.

Pumping installation

RITZ - 9 stages electrosubmersible pump

Type : 6610/9 - freeflow (semi-axial)

Motor output : 50 HP

Pumping capacity: 15 000 g.p.h. (68 m³/hr)

Pumping head : 430 ft,

Cost of Pump &

Motor : £ 1017

4.1.1.8 Phrenaros Reservoir and Phrenaros - Famagusta Pipeline

These were designed by the Department on behalf of the Famagusta Water Board. They form in fact a part of the new Famagusta Water Supply Project. Phrenaros Reservoir is situated at the end of the trunk main from Khirokitia, and is the starting point of the main to Famagusta-Stavros reservoirs. This is a concrete underground reservoir having a capacity of 1 000 000 gallons (4 550 cu.m.). The floor elevation of the reservoir is at 247 00ft(76.3 m) A.M.S.L.

Facilities will be provided for chlorinating the water before it enters the reservoir.

Construction work commenced on the 16.6.1969, and it is expected that it will be completed in July 1970. The work is done by W.D.D.

4.1.1.9 The Phrenaros - Famagusta Pipeline

It is of Asbostos Coment pipes and has an overall length of 30 750 ft. (9 380 meters), as follows:

500 m.m. Class "B" 9 000 ft. (33 50 m) 500 m.m. Class "C" 10 750 ft. (2 740 m) 600 m.m. Class "B" 11 000 ft. (3 280 m)

The excavation of the trenches for the pipeline was undertaken by a contractor while the pipelaying is done by W.D.D. Work on the excavation commenced on the 3rd November 1969, pipelaying commenced on the 16/2/70.

It is expected that the pipeline will be ready for use by the beginning of June 1970.

The pipes for this part of the line were obtained from Eternit, Lebanon (500 m.m. Classes "B" & "C") and from Siegwart, Egypt (600 m.m. Class "B").

4.2 Palekhori Kambi Dam Project

Detailed design work on the proposed dam and distribution system were done during the year. The dam will be of the mass concrete gravity type. It will have a maximum height of 107 ft. (32.6 m) from river bed level to the crest of the dam, and 100 ft. (30.5 m) to spillway crest level. The capacity of the dam will be 132 Million gallons (600 000 m³).

4.2.1 Massari Dam Project

This project consists of :

(a) The dam

(b) Conveyor pipeline from the dam to the existing irrigation canals of Massari, Vathys (Katokopia-Argaki), and Kyra.

(c) Recharge basins to be constructed in the river bed of Serrakhis between the Massari and Morphou Dams. The scheme will be constructed in two phases. In the first phase the dam and the pipeline will be constructed and in the second phase the recharge basins. The main purpose of the project is to make it possible to recharge larger amounts of water in the aquifer of the Morphou area which is at present overpumped.

4.2.2 Kiti Distribution System

Design work was done on extensions of the Listribution system.

4.2.3 Argaka Magounda Project

Design work was done on the distribution system

4.2.4 Yermasoyia Project

Work continued during the year on the design of the distribution system.

4.3 Drawing section

The Drawing Branch was headed by Mr. S.C. Pitsillides. The staff of this Branch numbered 31 i.e. 24 daily paid Technical Assistants, 3 draughtsmen scale 8, 2 Foremen scale 5 & 7, one hourly paid regular employee and the Head of the Branch also on daily wages.

The table, at the end of this section gives the utilization of the staff of the Drawing Branch in 1969.

4.3.1 Drawing Work

In addition to normal Departmental work the Drawing Branch was engaged in the execution of all drawing work needed for the Cyprus Water Planning Project as well as the work needed for the Sub-contractors T. Ingledow and Associates to whom 2 daily paid Technical Assistants were loaned.

Work done for the Department can be listed as follows giving also the time spent in each category of drawings and maps.

4.3.1.1 Existing & Proposed Dams

1.	Agros	9.	Karavas
2.	Argaka Magounda	10.	Kouklia
3.	Athalassa	11.	Massari
4.	Kafizes	12.	Mavrokolymbos
5.	Kalavasos mines	13.	Morphou
6.	Kalopanayiotis	14.	Polemidhia
7.	Kambi (Palekhori)	15.	Tremithios Kiti
8.	Kendou	16,	Yermasoyia

- 17. Treatise on Dams & Preparation of Drawings for book on large Dams in Cyprus being prepared by Director. (2482 hours).
- 18. Dams in Cyprus and progress in Dam construction, graphs charts and I.C.O.L.D. register of Dams Form.
- 19. Leakage and other observations of Dams.
 Total time spent: 3 941 hours.

4.3.1.2 Irrigation Distribution Systems for Dams

1.	Argaka Magounda	8	Mia Milea
2.	Ayia Marina	9.	Palekhori (380 hours)
3.	Kalopanayiotis	10.	Polemidhia
4.	Kouklia	11.	Pomos
5.	Kourris, Garyllis, Yermasoyia	12.	Tremithios (Kiti)
6.	Liopetri	13.	Yermasoyia Polemidhia
7.	Mavrokolymbos	14.	Yermasoyia (800 hours)

Total time spent: 2.016 hours.

4.3.1.3 Routine Irrigation Works

1,	Agridhia	18.	Typerounda
2.	Akaki	19.	Kyra
3.	Akaki Meniko	20.	Lefka
4	Argaki	21.	Maroni
5.	Athienou	22.	Messaoria (South Eastern)
6	Ayios Amvrosios	23.	Morphou Teratsias
7.	Dhali	24.	Morphou Aquifer New Project
			(855 hours)
8. :	Ergates	25.	Palekhori
9.	Galini	26.	Peristerona
10.	Kalavasos	27.	Prastio (Morphou)
11.	Kalokhorio (Kapouti)	28.	Psomolophou
12.	Kalopsidha	29.	Pyrgos (Tyllirias)
13.	Kapouti	30.	Syrianokhori
14.	Karavostasi	31.	Yenagra
15.	Katokopia	32.	Yenagra - Marathovouno
	Klirou	33.	Zodhia Kato
17.	Kouklia		

Total time spent: 3,219 hours

4.3.1.4 Domestic Water Supply Schemes

1.	Akaki	10.	Kantara
2.	Akourdalia	11.	Karakoumi
3.	Arodhes Pano	12.	Karavostasi
4.	Ayios Amvrosios	13.	Katydhata
5.	Ayios Andronikos	14.	Klepini
6.	Famagusta (1784 hours)	15.	Kondemenos
7.	Kallepia Regional Scheme	16.	Korphi
8.	Kalogrea	17.	Kyrenia
9.	Kannavia	18.	Larnaca

	19, 20, 21,	Linou Mesakhorio Morphou	32, 33.	Sina Oros States-Ayios Photios
	22.	Motidhes Nicosia (Syrianokhori Morphou	34. 35.	Strongylos Souskiou
	24。 25。	pipeline) Nikitas Paleambela	36.	Tembria Regional Scheme Tembria
	26.	Paleometokho	38.	Thermia
	27.	Piyenia	39.	Vatyli
	28,	Polemidhia Kato	40.	Vatyli Regional
	29.	Pomos Potami	41	Scheme
	30. 31.	Potamos-tis-Yermasoyias	41.	Vyzakia Vyzakia Regional
	54.		43.	Scheme Yialousa
			44.	Ypsonas
	- 1	Total time spent: 3,900 hours		
4.3.1.5	Recha	rge Schemes		,
	1.	Akhna	6.	Massari
	2,	Ayia Napa	7.	Syngrassi
	3.	Ayios Epiktitos	8.	Thermia Vasilia
	4.	Famagusta Kazaphani	9.	vasiiia
		Total time spent: 770 hours		
4.3.1.6	Antif	lood Schemes		
	1.	Episkopio	4.	Kythrea
	2.	Gastria	5.	Limassol (Ayia phylaxis)
	3.	Komitis	6.	Yermasoyia
		Total time spent: 303 hours		
4.3.1.7	River	Training		
	1.	Kelokedhara	3.	Pera
	2.	Nikoklia	4.	Syrianokhori
		Total time spent: 176 hours		
4.3.1.8	Hydro	logical		
	1.	Estimation of floods in Cyprus (e	raphs	1)
	2.	Rainfall 1968-69 charts		
	3.	Flood discharge curves Surface water resources map		E 4
	5.	Hydrological catchment areas		41.
	6.	Hydrological year book 1967-1968	drawi	ng (435 hours)
	7.	Rainfall duration graphs		
	8,	Major Watersheds in Cyprus		
		Total time spent: 670 hours		
4.3.1.9	Gene	ral		
	1.	Limassol industrial estate catchm	nent	
	· 2.	Cast iron specials detail Process camera room plan		
		ALC .		

- 4. Construction division expenditure curve
- 5. Cyprus Power System graphs
- 6, All projects map
- 7. Monthly returns
- 8 Limassol Regional Office sign post
- 9. Expenditure graphs
- 10. Dam Posters

Total time spent: 268 hours

4.3.1.10 Reports

1. Instructions manual No. S/6. Preliminary estimating data (Drawing).

2. Instructions manual No. S/7, Maintenance of dams

- 3. Kalopanayiotis dam completion report. (Time spent: 328 hrs).
- 4. Translation of summary of Director's book "Water Resources of Cyprus etc."

5. F.A.O. Experts reports

- 6. Kythrea Floods of 2-3rd December 1968 No. H/2. (Preparation of drawings).
- 7. Yermasoyia dam. Calibration of gates report. (137 hours).

8, Argaka Magounda Distribution System report

9. Lefkara dam planning report

10. Massari dam design report No. D/1. (146 hours)

11. Yermasoyia dam as built report

- 12, Yermasoyia dam evaporation control experiment
- 13. Yermasoyia dam distribution system report

Total time spent: 953 hours

4.3.1.11 Progress, Programs & Organization

- 1. Departmental program for 1969
- 2. Departmental Organization charts
- 3. Dam programs
- 4. Expenditure progress charts in D's Office

Total time spent: 542 hours

4.3.1.12 Odd Jobs

1. Albums, photos, key plans, photo captions & sets of maps

Total time spent: 56 hours

4.3.1.13 Auxiliary Services

- 1. Library
- 2. Plan registry
- 3. Drawing materials store
- 4. Registry work

Total time spent: 2 022 hours

4.3.1.14 Jobs for other Departments

- 1. Cyprus map for medical services
- 2. Public information office posters
- 3. Staff record card for forest department

Total time spent: 198 hours

4 3 1 15 Initial training of staff

Total time spent : 297 hours

Leave etc

1	Leave with pay	719	hours
2	Leave without pay	963	hours
3	Sick leave	411	hours
4	D.C.	99	hours

Total time spent : 2 192 hours

4.3.1 16 Summary

	Time spent in hours
Existing & Proposed Doms	3 941 = 24 3 man months
Irrigation distribution system	2 016 = 12.3 " "
for dams Routine irrigation works	3 219 = 19 7 " "
Domestic water supply schemes	3 900 = 24 0 11 11
Discharge schemes	770 = 4.7 11
Antiflood schemes	303 = 1.9 11
River training works	176 = 1 1 " "
Hydrological	670 = 4.1 "
General	268 = 1.6 " "
Reports	953 = 58 " "
Progress programs & organization	. 542 = 3 3 " "
Odd Jobs	56 = 0.5 " "
Auxiliary Services	2.022 = 12.3 " "
Jobs for other Departments	198 = 1 2 " "
Initial training of staff	297 = 18 "
Leave etc	2 192 = 13 4 " "
Total	21 523 = 132 " "

For the work required by the Cyprus Water Planning Project 10 Technical Assistants daily paid were engaged throughout the year and for the work required by the Sub-contractors 2 Technical Assistants daily paid were engaged as from the 23rd March 1969 The work done for the C W P P can be listed as follows:

Dam Reconnaissance

1	Akapnou	20.	Kapsala
2	Alethriko	21.	Kambos
3	Asprokremmos	22.	Karyotis (Phlasou)
4.	Atsas	23.	Katouris
5	Ay Mamas	24.	Khirokitia
6	Ay Theodoros (Soleas)	25	Kourris
7-	Ay Therapon	26	Krystalla
8	Dhelikipos	27	Knodhara
9	Dhiarizos	28	Kyra
10.	Dhoros	29	Lania
11	Dhypotamos	30	Lazaridhes
12.	Ezuza high dams	31	Lefkara
13	Evdhimou	32	Limnitis
14	Evretou	33.	Lymbia
15	Farkonias	34	Moni
16	Hoglakovounos	35	Nikoklia
17	Kalamou	36	Panayia-tis-Agapis
18	Kalavasos	37	Potamos-tou-Kambou
19	Kambos	38	Phlevas

- Psevdhas 39
- 40, Sarama
- 41. Vasilikos
- 42. Vyzakia
- 43. Xeros
- Zalatsia 44.
- 45 Volume charts for earth dams
- 46 Generalized draft storage valves for dams
- 47 Cost estimates for dams
- 48 Evaporation in dam reservoirs Area-capacity figures for computer

Total time spent : 4 410 hours

4.3.1 17 Land Use Section

- Agricultural production graphs 1
- 2 Growing period for main annual crops
- 3 South west Paphos aerial photos
- Reconnaissance irrigated land use map of Cyprus
- 56 Limassol watersheds map
- Irrigation requirements curves
- Annual irrigation expenses
- 8 Present land use maps
- Eastern Mesaoria land use
- 10 Irrigated land use areas maps

Total time spent: 532 hours

4.3.1.18 Hydrological

- Precipitation graphs 1
- 2 Average flow for maximum storage volume
- 3. Flow charts
- Area classification map
- Runoff sources map
- Monthly soil moisture graphs
- Draft hydrological section report
- 8 Meteorological map
- Flood discharge curves

Total time spent : 237 hours

4 3 1 19 Engineering Section

- Schedule of jobs
- Dam core volume curves
- Kourris flow calcs
- Flow discharge curves

Total time spent : 150 hours

4.3.1.20 Economics Section

Domestic water supply projections conversion of co-ordinates of sources

Total time spent : 199 hours

4 3 1 21 Work for Sub-contractors T Ingledow and Associates

1. Two draughtsmen were loaned to the Sub-contractors as from 23rd March 1969.

Total time spent for Sub-contractors : 2 940 hours

4.3.1.22 General

- Furrow irrigation
- Akrotiri Limassol area development (592 hours)
- Tylliria Morphou area map
- 4. Base maps 1:25,000 for all Cyprus (494 hours)
- Small map of Cyprus
- 6. Monthly returns
- Yermsoyia, Polemidhia & Mavrokolymbos irrigation schemes.

Total time spent : 1, 402 hours

4.3.1.23 Watershed Surveys

1.	Aradhipou river
2.	Dhiarizos river
3.	Evdhimou river

- 4. Elea (Koutraphas) river
- 5. Kambos river 6. Katouris river
- 7. Khapotami river 8, Khirokitia river
- 9. Kourris Garyllis rivers
- 10. Magounda river
- 11. Myrmikoph river Paramali river 12.
- Pendaskinos river 13.
- Pomos river 14.
- 15. Pyrgos (Limezeol) river

- 16. Pyrgos (Tylliria) River
- 17. Serrakhis river (3689 hours)
- 18. Tremithios river
- 19. Vasilikos river 20.
- Yialias river 21, Xoros river
- 22. Pedhicos river
- 23. Alaminos river
- 24. Ambelikou river
- 25. Ayia Marina river
- 26. Limnitis
- 27. 28. Mavrokolymbos
- Pendakomo
- 29. Pouzis
- 30. Key map of watershed surveys progress for 1968 annual report

Total time spent : 6,688 hours

4.3.1.24 Regions

1. Region 1. Addition of borehole to 1: 10,000 maps (for Contractors)

Time spent

: 49 hours

- 2. Region 2.
- Co-ordinates for Region 1
- Regions map 4.
- 5. Reservoir analysis region 1 dams
- 6. Larnaca region soil map
- 7. Region 6&7 soil & land suitability map
- 8. Region 1. Land tunure map
- Regions 1,2 & 3 final report drawings

Total time spent : 1,183 hours

4.3.1.25 Odd jobs

Typical titles, file titles report covers forms etc.

Total time spent : 48 hours

4.3.1.26 Training of staff

Total time spent : 897 hours

				ŢŢ.
82°T°E°	ming	Lieu		The state of
		Total time apent	6811	8.8
,	۰.4	D°C° Tesae	130	26
	.£	Sick leave & maternity		44
	I.	Leave with pay	97	arnou
TS.I.E.1	resz	ofe etc		

. 11	8.8	155	11	19,825	LetoT
4.8	88	0.7	=	681.I	Leave etc
4.8	84	9.5	=	168	Trata lo gainisaT
5.5	14	6.0	=	84	adoj bb0
8.5	88	E.T.	=	1,183	Regions
33	88	O'TT		889 9	Watershed surveys
- 88	44	9°8		I 405	General
11	84	18°0	=	5 940	Mork for Sub-contractors
	45	E.I.	=	66T	Economica section
18	41	O°T	=	OST	Engineering section
8.5	11	S°I	=	237	Hydrological
11	45	3.2		232	Land Use Section
antnom	uem	S.Ts	11	ott t	Dam reconnaissance
-	-	-	-	mprospring.	

me spent in hours

The total work carried out by the Drawing Branch is:

Work for Department : 21 523 = 132 " "

Work for C. W. P. P. : 19 825 = 122 " "

Grand Total : 41 348 = 253 " "

Destailed quarterly reports on the work of the Drawing Branch are issued and can be found in File No. 70/68.

The above time spent on various jobs does not include any time spent by the Head of the Drawing Branch, the 2 Technical Assistants on loan to the U.N. Ground Water & Minerals Project and the 2 Foremen and one hourly paid regular employee working on map reproduction. Also the work of the Storeman (T.A.) of drawing instruments and surveying instruments is not included

Training of staff is given to recruits to the Drawing Branch who underg basic training in Engineering lettering, drawing and in work, map reading scaling etc. This is necessarily non-productive training.

After the initial training recruits continue to be trained by doing actual work and producing. In sxuel fact since 1963 when the Drawing Office was established in the Department 57 employees have received training of whom 22 have left the Department to work elsewhere e.g. CYTh or other Departments of the Government or have gone abroad due to the very low pay offered and of the uncertainty in the daily paid post.

noitoed noitemroful Labindos & Ymardid A.

During 1969 40 new books at a total cost of £83 100 mils were purchased by the Department and subscription was continued on 12 Technical Periodicals at a total cost of £39 825 mils. In addition 31 reports were prepared by Officers of the Department (listed in an appendix of this report) and numerous other books and periodicals were received free of charge.

The Library continued to issue monthly or bimonthly reports of material received and of articles from Periodicals of special interest.

4.5 Reproduction Section

Plan reproduction cintinued during 1969 with the automatic continuous process dyeline paper printing machine with the old machine as stand-by. Some 3 700 orders were issued to the Reproduction Section and 35 000 prints were made of various sizes and of all types. This has been a trying year for the plan reproduction staff because of increased demand for prints by the Department, the C.W.P.P. and the Sub-contractors T. Ingledow and Associates. The Sub-contractors were charged for the prints they received @ 150 mils for large Drawings and @ 75 mils for small drawings.

With the increased demand on the reproduction section it is now evident that the printing room is not large enough to allow for efficiency. Also room must be found so that the old machine can operate at times of peak pressure for printing work and a new trimming machine must be provided.

4.5.1. General Remarks

In general the Drawing Branch during 1969 worked with increased efficiency and with maximum production improving greatly on the quality of the drawings and maps produced.

4.6 Topography Branch

This Branch has carried out the Survey Work required by the Design and Planning Divisions of the Department and the Cyprus Water Planning Project. These Surveys mainly consisted of Contour Surveys of Dam-Sites and Reservoirs as well as cross-sectioning and profile-levelling for Distribution Systems.

Another assignment of this Branch is the observation of control markers on completed Dams for detecting Horizontal and Vertical movements.

The staff during this year was as follows:

No.	Post
2 5 7	Inspectors of Work T/Assistants - Monthly paid T/Assistants - Daily paid


During 1969 this Branch has conducted Surveys for the following Projects:

No.	Project	Type of Survey	Remarks
1	Kythrea floods	Cross-Section and	Site plan
2	F/gusta Water	contour survey Profile levelling	Including site
	Supply		plans for perma- nent structures
3	Yermasoyia Floods	Contour Survey	Site plan
4	Morphou dam	Cross-sectioning	For raising existing
5	Ayios Minas R.	Contour Survey	Dam site and Reservoir
6	Kambos R.	Contour Survey	Dam site and Reservoir
7	Mia Milea	Profile-levelling	Conveyor pipeline
8	Katouris R,	Contour Survey	Dam-site and
1	4		Reservoir
9	Pyrgos R.	Contour Survey	Dam-site and
1			Reservoir
10	Dhelikipos R.	Contour Survey	Extension of
- 1	77.1.	D 013 333:	Dam-site
11	Kiti Sklidros	Profile-levelling	Distr. System Diversion weir
12	1	Contour Survey	Dam-site and
13	Karyiotis R.	Contour Survey	Reservoir
14	Kouris R.	Contour Survey	Dam-site
15	Xeros R.	Contour Survey	Dam-site
16	Lefkara	Contour Survey	Borrow areas
17	Ovgos	Contour Survey	Sedimentation
11	Ovgos	odnodi sarvoj	purposes
18	Nikoklia	Contour Survey	Spillway area
19	Moni	Contour Survey	Dam -site and
1			Reservoir
20	Kalamou	Contour Survey	Dam-site and
			Reservoir
21	Lazaridhes	Contour Survey	Dam-site and
-			Reservoir

No.	Project	Type of Survey	Remarks
22 23 24 25 26 27 28 29 30 31 32	Pyrgos Linassol Morphou pipeline Mavrokolymbos Mavrokolymbos Hoghlagovounos Ovgos (Philia) Asprokremmos Pittargeur Dhiarizos Handria Control Markers	Contour Survey Profile-levelling Profile-levelling Cross-sectioning Contour Survey Observations	Dar-site and Reservoir Greater Nicosia Scheme Conveyor pipeline Spillway area Sliding area Dam-site and Reservoir Reservoir Upper Dam-Site Souskiou Diversion Reservoir Detection of movement of Constructed Dams



View of extensive silting of reservoir. Broken metal structures were fished out by crane.



Proposed Dam on Xeropotamos River in Paphos View of trenches & galleries part in site.

V. DIVISION OF CONSTRUCTION

By

H.P Karakannas Head of Division

5.1 This Division embraces all the constructional activities of the Department, in the field of Domestic Water Supplies, Irrigation Works, the administration of Civil Engineering contracts for projects executed by contractors, all other civil engineering departmental contracts, the use of constructional plant, and the Departmental Workshop.

The permanent staff of the Construction Division during 1969 consisted of :

1 No. Engineer Hydrologist (Head)

1 No. Mechanical Engineer

2 Nos. Senior Inspectors of Works

7 Nos. Inspectors of Works

3 Nos. Chief Foremen

10 Nos. Assistant Chief Foremen

88 Nos. Monthly paid and weekly paid Foremen

370 Nos. Weekly Regular Artisans

482 Total

In addition to the above permanent force of the staff of the Division, Executive Engineer Mr. C. Andreou was attached to the Division with regard to the laying of the conveyor pipeline of the Famagusta Town new Mater Supply Scheme. Other Executive Engineers were also working with this Division on Specific Schemes.

The Development Programme for 1969 for Domestic Water Supply and Small Irrigation Schemes and Restoration of Flood Damages, included 198 schomes of an estimated cost of £810,928, as shown hereunder:

a) Domestic Water Supply Schemes - £ 470 075 b) Small Irrigation Schemes - £ 300 691

c) Restoration of Domestic Water Supply and Irrigation Schemes damaged by floods

- £ 40 162

Over and above the above development projects, the Division has taken active part in the New Water Supply Scheme for Famagusta Town as regards labour and supervision, civil engineering machinery and contracts. It has also undertaken part of the Major Irrigation Projects such as the finishing works at Yermasoyia Dam, falling outside the contract with Cybarco, the Distribution Scheme of Mavrokolymbos, Polemidhia and Kiti Dams, and the Recharge and other works in the Morphou area.

The total expenditure that incurred on the construction of schemes during 1969 (not including Major Irrigation Works) was £512 025. This amount includes carry over schemes and new schemes. Out of this amount £ 251 805 was spent on 42 Domestic Water Supply Scheme £ 208,371/on 72 Small Irrigation Works and £36,849 on the Restoration of 60 Domestic Water Supply and Irrigation Schemes which were damaged by floods. An additional amount of about £ 15 000 has also been spent on schemes undertaken for other Government Departments and on Domestic Water Supply Schemes for which funds were deposited by the logal Authorities.

5.1.1 Labour Force

For the execution of a project, the labour force consists of the regular employees of the Department, and casuals recruited from the area where the works are executed. During 1969 the number of regular employees engaged was 458 and an average number of 1400 casual workers were employed through the Labour Exchange.

5 1.2 Constructional Plant

Government machinery was used primarily for the construction of projects. As, however, the number of Departmental heavy machinery is limited, it was found necessary to engage machinery from private owners through tenders. In total the Division had 90 tenders of a value of £ 79 913.

5.1.3 Materials

Materials and piping used for the projects were requisitoned from the Government Central Stores. Building materials, such as sand, gravel, aggregate, etc, were purchased through tenders. In all, the Division had 81 tenders on such materials valued at £29 288. Cement was purchased through a general Government tender covering all Departments, from the two local cement factories. For all the constructional works a quantity of 5 195 tons of cement, valued at £ 34 969 was used.

During 1969, for all Domestic Water Supply and Irrigation Schemes executed, a total length of 271 727 meters of galvanized iron, Victaulic, and Asbestos Cement pipes were laid. A list showing in detail all the pipes used during the year is shown on next page:

Nominal size in inches	<u>‡</u> 19	<u>3</u> 81	1"	14.99	1 <u>1</u> 17	249	2 <u>1</u> 11	3"	429	Total longth in motors
Length of pipes laid in meters	25 244	317	22 470	34 003	30 376	34 229	13 106	19 830	24 408	203 983

(b) Steel victaulic pipes laid during 1969

Nominal size in inches	611	811	Total length laid in moters
Length laid in meters	881	1,718	2 599

(c) Asbestos - Comont Pressure Pipes

 Nominal size in inches	211	3"	411	611	811	. 10"	12"	15"	Total length laid in meters
Longth laid in motors	780	22 536	13 332	16 512	8,140	2 310	635	900	65 145

Materials and machinery used during 1969 through contract - Lobour force used during 1969

Description	Quantity	Exponditure	Regular artisans skilled	Casual artisans skilled	Casual labourers unskilled	Total No.	Expenditure on wages total in 1969 £
Cement Gravel	5195 tons	34 969	Average	Aver per	age day		
Sand Aggregate	70209 cù.neters	29 288	370	480	600	1450	. 545 266
Heavy Machinery Excavation of	68458 hours	76 335 3 578	and the				
Total		144 170			ha se canada a na sa		

5 1,4 Domestic Water Supply Schemes

The Programme of Works for 1969 included 52 schemes, out of which 28 were completed during the year, 14 schemes were put in hand but could not be completed by the end of the year, and were carried over for completion in 1970, and 10 schemes could not be put in hand during the year and were carried over for 1970. These ten schemes could not be put in hand for various administrative and other difficulties such as:

- a) Funds were frozen for three schemes and so the work could not be proceeded with,
- b) For five schemes, namely Vatyli, Strongylos Arsos, Trometoushia and Meloushia, drilling and test-pumping the boreholes had not been completed until, late in the year,
- c) For two schemes, namely Mathikoloni and States the work could not be started as decision had been taken on resiting these two villages.

5.1.5 Domestic water supply schemes completed in 1969

By the completion of the 28 Water Supply Schemes a population of 24 124 persons has been served, and 5 460 house connections have been installed. In all cases where a house-to-house service distribution system was implemented ½ inch in diameter water meters were used. For the 28 schemes that have been completed, 30 Nos. reinforced cement concrete circular storage tanks of a total capacity of 906 000 gallons were constructed, and 12 new pumping plants with their pumphouses were installed.

The 28 Domestic Water Supply Schemes that were completed during 1969 are shown in the list that follows:

Domestic water supply schemes completed during 1969 Nicosia & Kyrenia District

Ser,	Village	Population 1960 census	Estimated cost £	Type of scheme	Nature of Work
1 2 3 4 5 6 7 8 9 10 11 12 13 14	Ayia Kebir Kythrea lower villages Neokhorio Trackhoni Palekythro Voni Exometochi Karo Pyrgos Lythrodontas Pendayia Ayios Epiktitos Klepini Bellapais Kazaphani Dhikomo Pano & Kato Lymbia Palekhori (Orinis)	1 387 578 1 113 479 852 1 049 1 448 1 105 1 192 233 725 1 063	8 670 3 149 5 095 9 725 4 820 5 859 15 531 2 686 4 073 5 102 7 019 8 504 11 600 5 200	Pumping Gravity "" "" Pumping "" "" "" Gravity Pumping	* * * * * H H H H H H H H H H H H H H H

Domestic Water Supply Schemes Completed During 1969

Ser. No	Village	Population 1960 census	Estimated cost £	Type of Scheme	Nature of work
	Fimagusta District				
2 3	Ayios Khariton-Vitsadha Psillatos Phlamoudhi Angastina	976 299 778	800	Pumping Gravity	+ * H
4 5	Mousoulita Patriki	219 581	6,800 1 330 7 310	&Pumping -do- Gravity	
6	Phrenaros Pyrga	1 439 449	4 000 3 900	&Pumping Pumping Gravity &Pumping	
8	Yenagra	578	4 350	-do-	
1	Limassol District	340	2 260	Pumping	≭ H
1	Larnaca District Kornos	859	470	Pumping	+
	Paphos District				
1	Arminou	250	3 100	Gravity &Pumping	# H
2	Tsadha	907	4.000	Gravity	+ H
	Totals	24 124	136 732		

Legend:- *New Scheme + Improvements to existing scheme H House-to-house

Some of the most important Domestic Water Supply Schemes that were completed during 1969 are the schemes for Ayia Kebir, the five Kythrea Lower Villages, Ayios Epiktitos and Klepini, Bellapaise and Kazaphani and Dhikomo Pano and Kato. A short account for each of these schemes is given hereunder

5.1.5.1 Ayia Kebir Water Supply Scheme

The scheme for Ayia Kebir which is a Turkish village, was combined with Troulli and Avdellero and was executed some years ago. At the time of the execution of this scheme neither Avdellero nor Ayia Kebir were interested, and so the scheme was operating for Troulli village only. The share in the cost of the combined headworks for Ayia Kebir and Avdellero villages was borne by Government, so that the other two villages may eventually, if they changed their mind, be supplied with domestic water. The scheme for Ayia Kebir estimated at £ 9 700 was put in hand very late in 1968 after a request from the village.

The scheme involved the laying of an asbestos cement main pipeline of 3 inch in diameter 27 300 feet in length between the distribution box near Troulli, and the new 20 000 gallons capacity R.C.C. circular tank. In the village a house-to-house service system was implemented and 150 water meters were installed.

5.1.5.2 Kythrea Lower Villages Water Supply Scheme

The seven Kythrea Lower villages, namely, Neochorion,
Trachoni, Palekythro, Voni, Exometokhi, Bey Keuy and Epikho were
deriving their Domestic Water Supply from Kephalovryso Spring in
accordance with "The Kephalovryso Water Supply Improvement Law, Cap.
343". Until 1961 these seven villages were served through the same
pipeline with Kythrea, but in view of the fact that a number of
householders from Kythrea had made unauthorized connections on to
that pipeline, the water for the seven Lower Villages was not sufficient.
In 1961 an independent 3 inch in diameter pipeline at a cost of £15 000
was laid between Kephalovryso spring and seven villages. The distribution systems of all these villages were very old and unserviceable and
the inhabitants encountered great hardships in obtaining their water
supply.

In 1968 a new scheme estimated at £51 000 - was prepared for the five Greek villages. The work was put in hand in July 1968 and was completed by the end of 1969. The scheme involved the construction of separate storage tanks for each village and the installation of completely new distribution systems. For Neochorion, Palekythro and Exometochi elevated storage tanks of capacity 30 000 gallons were constructed, in Voni an elevated storage tank of capacity 20 000 gallons was constructed and for Trakhoni a ground level storage tank of capacity 20 000 gallons was constructed.

In all five villages a house-to-house service scheme was implemented, using asbestos – cement presure mains, and 1050 water meters of $\frac{1}{2}$ inch in diameter were installed in all houses.

5.1.5.3 Ayios Epiktitos- Klepini Water Supply Scheme

Before the implementation of this scheme both villages had no piped water supply and had to obtain their water supply from wells situated in the village area whose water was on most occasions contaminated. In summer months especially in years of drought, Government had to supply both villages with water by means of a tanker.

The scheme which was split into two phases was estimated at £32,000. Phase I of the scheme estimated at £25 000 had as source of supply borehole No. B 30 which was drilled by the German Water Mission and was not vertical but had an inclination of 15° and was also of a small diameter, having a casing of only 4 inches in diameter. This first phase included the installation of a small pumping unit of 1000 gallons per hour on borehole B.30, the laying of a 2" b galvanized iron pipeline to the village, the construction of one 60 000 gallons capacity R.C.C. circular storage tank for Ayios Epiktitos, and the installation of a house-to-house service within Ayios Epiktitos. For Klepini this first phase included the laying of a main pipeline between the borehole and the village, the construction of a 10 000 gallons capacity R.C.C circular tank and the installation of a houseto-house distribution system. 320 Nos. water meters were installed in both villages. This part of the Scheme was completed in 1967, but as the quantity of water available was not adequate, prospecting drilling was carried out in order to provide additional water for both villages. In 1967 a successful, borehole No. E.B. 10 was drilled and phase II of the Scheme, estimated at £7 000 was approved for 1968. This scheme was put in hand during 1968 and was completed by late 1969.

This part of the scheme included the installation of a pumping unit of a yield 8 000 gallons per hour on the second borehole, the provision of electricity at the site of both boreholes, the construction of a 60 000 gallons capacity R.C.C. circular storage tank near the second borehole, and the laying of new mains between the balancing tank near the new borehole and the two villages.

In both cases the operation of the pumping units is effected by automatically controlled float switches and thus a considerable amount of momey can be saved by not using a permanent pump attendant.

5.1.5.4 Bellapaise - Kazaphani Water Supply Scheme

This scheme estimated at £22.000 was put in hand in April 1968 and was completed in June 1969. The source of supply is borehole No. B.20, which was drilled by the German Water Mission, and which was supplying Bellapaise with water since 1966. The scheme included the construction of one 30.000 gallons capacity balancing tank near the borehole, common to both villages, the construction of one storage tank of capacity 10 000 gallons for Bellapaise, the laying of a 2 inch in diameter main between the borehole and Kazaphani, the construction of two storage tanks of capacity 30 000 gallons each, and the installation of a new house-to-house distribution system for Kazaphani. Bellapaise had an old distribution system with break-pressure boxes which was modified by the construction of the additional storage tank referred to above, for a number of houses in the highest quarter of the village and the replacement of the break - pressure boxes with water meters.

In the case of Kazaphani two service storage tanks of 30 000 gallons, were constructed to serve the high quarter and the low quarter of the village and thus reduce the pressure in the distribution mains.

In both villages about 450 water meters were installed.

5.1.5.5 Phikomo Pano and Kato Water Supply Schemes

The scheme for these large villages in the Kyrenia District, estimated at £19 000 was put in hand in August 1968 and was completed in September 1969. Though both villages had as source of their supply a very good borehole situated on the northern outskirts of Pano Dhikomo, yet both the villages faced a shortage of water as a result of the old existing distribution system with public street fountains and the uncontrolled use of water.

The new scheme included the provision of electricity at the site of the borehole, the replacement of the old mechanically driven turbine pump with a new modern electrosubmersible pump, the installation of an automatic system of pumping, the construction of two additional storage tanks of capacity 30.000 gallons for each village, and the installation of a house-to-house service scheme. In all, 700 water meters were installed in both villages.

5.2 Domestic Water Supply Schemes put in hand in 1969 but not completed carried over for completion in 1970

As it was mentioned above 14 Nos Domestic Water Supply Schemes which were included in the 1969 Construction Programme, were put in hand, but could not be completed by December, 1969. The amount approved for these 14 schemes was £277 773 and an amount of 129 894 was spent for the execution of part of the schemes, and the balance of £147 879 was carried over for 1970 for the completion of all the schemes.

A list showing the 14 Domestic Water Supply Schemes that were put in hand during 1969 but could not be completed by the end of the year and were carried over for completion in 1970 is given on nxxt page: Domestic Water Supply Schemes put in hand during 1969 but not completed and carried over for completion in 1970

Ser. No.	Village.	Amount approved for 1969 &	Amount carried over for 1970 £
	Nicosia & Kyrenia Dist	rict	And the state of t
1 2	Kalokhorio (Klirou) Vasilia Regional Scheme i, Vasilia) ii, Agridhaki (iii, Sisklipos)	5 172	4 850
	iv. Ayios Ermolaos (v. Ayia Marina (Skyl.)) vi. Asomatos (vii. Panagra) viii. Orga (ix. Liveras)	69 229	16 201
3 4 5	Morphou Nikitari Dhiorios	111 000 5 400 1 533	93 313 2 229 643
	Famagusta District		
1	Eastern Mesaoria Dry villages	5 939	1.525
3 4 5	Asha Aphania Komi Kebir Marathovounos	19 500 6 680 12 600 9 900	2 726 437 5 4 9 3 542
	Limassol District	The second second	
1 2 3	Pano Kividhes Zoopiyi) Louvaras (1 920 7 616) 11 284 (1 131 16 817
1	Paphos District Papaloucas scheme i. Phiti		
	ii. Lassa iii. Ayios Dhemetrianos) iv. Kathikas v. Polemi vi. Psathi	10 000	2 062
	Total	277 773	147. 879

5.3 Domestic Water Supply Schemes approved for execution in 1969 but not put in hand during the year and carried over for 1970

Out of the 52 Domestic Water Supply Schemes which were included in the 1969 Development Programme 10 schemes could not be put in hand for various administrative and technical reasons.

These schemes of an estimated cost of £55,570 were carried over for construction in 1970 and are shown in the list hereunder:

Domestic Water Supply Schemes approved for execution in 1969 but not in hand during the year and carried over for 1970

Ser. No.	Village	Estimated cost £	Remarks
1, 2, 3, 4, 5, 6, 7, 8, 9,	Ayia Anna (L'ca) Aredhiou Vatyli) (Strongylos) Mathikoloni Arsos) Tremetoushia (Meloushia) Galataria Statos	1,600 6,700 24,624) (4,252) 2,600 4,696) 4,770(1,908) 820 3,600	Funds were frozen Funds were frozen Pending the completion of drilling of new boreholes Pending the construction of roads of new village. Combined scheme with Vatyli and Strongylos. Pending the drilling of new boreholes Funds were frozen Pending resiting of old village
	Total	55 , 570	

5.4. Small Irrigation Works

The Construction Programme for 1969 included 86 Small Irrigation Schemes of an estimated cost of £300,691. Out of these 86 Schemes, 52 schemes of an estimated cost of £141,864 were completed during 1969, 20 schemes of an estimated cost of £108,420 were put in hand during 1969 but were not completed by the end of the year and were carried over for completion in 1970, and 14 schemes of an estimated cost of £50,407 could not be put in hand during 1969 for various administrative and technical reasons, and were carried over for execution in 1970.

The Small Irrigation Works undertaken by this Division and included in the Construction programme are usually classified in four categories, namely:

5.4.1 Liming of Canals in the Western Mesaoria

As it was stated in previous reports this project was inaugurated in 1966, and its chief aim is to replace all earthern irrigation channels in the Morphou area by reinforced cement concrete channels, or prefabricated channels and thus effect the maximum possible economy in water lossed between the boreholes and the citrus plantations. By the implementation of this scheme it is estimated that an economy of 20 per cent of water is effected every year an appreciable amount is allocated on this project which is considered of vital importance, especially during the past few years when the whole Morphou aquifer is continuously depleting. The Construction programme for 1969 included 16 such schemes of an estimated cost of £104,658, out of which 9 schemes estimated at £58,558 were completed during 1969, two schemes estimated at £10,000 were put in hand during 1969 but were not completed and were carried over for completion in 1970 and 5 schemes estimated at £26,100 were not put in hand during the year and were carried over for execution in 1970.

5 4.2 Recharge Works

The Construction programme for 1969 included seven such schemes of an estimated cost of £36 669. Out of the seven schemes 4 of an estimated cost of £13 469 were completed during 1969, one scheme of an estimated cost of £19 000 was put in hand during the year but was not completed and was carried over for completion in 1970, and two schemes of an estimated cost of £4 200 were not put in hand in 1969 and were carried over for execution in 1970.

5.4.3 Pumping Schemes

The construction programme for 1969 included 12 pumping schemes of an estimated cost of £60 203. Out of these schemes 5 schemes of an estimated cost of £22 533 were completed during 1969, four schemes of an estimated cost of £23 170 were put in hand during the year but were not completed and were carried over for completion in 1970 and three schemes of an estimated cost of £14 500 could not be put in hand during 1969 and were carried over for execution in 1970.

5.4.4 Minor Irrigation Schemes

The construction programme for 1969 included 51 such schemes of an estimated cost of £99 161. Out of these schemes 34 schemes of an estimated cost of £47 304 were completed during 1969, 13 schemes of an estimated cost of £46 250 were put in hand during 1969 but were not completed and were carried over for completion in 1970, and 4 schemes of an estimated cost of £5 607 could not be put in hand during 1969 and were carried over for execution in 1970.

5.5 Small Irrigation Works completed during 1969

As it was stated above in all 52 Small Irrigation Schemes of an estimated cost of £141.864 were completed during 1969. These 52 schemes include works of all four categories and are shown in the lists that follow:

Small Irrigation Works completed during 1969

A. Lining of canals in Western Mesaoria completed during 1969

Ser, No.	Name of Scheme	Amount approved for 1969	R.C.channels completed in feet	Prefabricated chamnels com- pleted in feet	Total R.C.& Pref.channels completed in feet
1.	Katokopia(1968			5	
	scheme)	1 525	6 200	-	6 200
2.	Morphou-Ovgos				
	(1968 scheme)	2 323	. 200	6.800	7.000
3.	Peristerona-Astro-				
	meritis	4.710	4 000	-	4.000
4.	Argaki	5.000	6,020	-	6,020
5.	Astromeritis	5 000	5 742	412	6,154
6.	Katokopia	5.000	5 333	600	5,933
1 7.	Morphou-Teratsia	15 000	17 680	-	17.680
8.	Syrianokhori	15 000	9 000	10 000	19.000
9.	Zodhia - Pano	5 000	4.020	2.910	6,930
	Total	58 558	58 195	20,722	78 917

B. Recharge Schemes completed during 1969

Ser, No	Name of Schemo	Amount Approved for 1969	Remarks
1. 2. 3.	Ayios Epiktitos Akanthou Akhyritou-Vrysoulles Xylotymbou	1,232 1,566 5,171 5,500	Construction of 6 Small Recharge Dams (original est cost £4,000) Construction of 6 Small Recharge Dams (original est cost £7,000) Construction of one Recharge Dam (original est cost £8,000) Construction of 5 Recharge Dams (original est cost £5,500)
	Totals	£13,469	

C. Pumping Schemes completed during 1969

Ser No	Name of Scheme	Amount Approved for 1969	Ar of land i Perennial	rrigated	Remarks
1:	Kyra	5,083	300	200	Revote from 1968. Original est £10,600
2.	Phylia	5,200	78	60	New scheme approved for 1969
3.	Ayios Theodoros (L'ca)	6,250	63	28	Revote from 1968. Est.cost £6,250
4.	Khirokitia	1,600	120		Revote from 1968, Est.cost £3,400
5.	Tripimeni	4,400	70	- -	New scheme approved for 1969
	Totals	£22 , 533	631	288	

D. Minor Irrigation Scheme completed during 1969

Ser No.	Name of Scheme	Amount Approved	Nature of Works	Area of lan in don	
IVO.	and the second s	for 1969		Perennial	Seasonal
1.	Evrykhou	368	Lining of canals	821	679
2.	Galata	973	Distr canals	304	256
1 3.	Kakopetria	8,006	Lining of canals	100	160
14.	Karavas-Platanos	750	Spring&Distr.pipes	29	-
5.	Milikouri	452	Sub-surface weir	25	-
16	Petra	552	Liming of canals	322	678
17.	Pharmakas-Dexa-				
1	meni tou Kami-	340	Distribution pipes	17	-
	niou				
8.	Sina Oros-Galata	3,130	Distr.pipes&canals	345	70
9.	Tembria	1,298	Lining of canals	242	558
10.	Elea Chiftlik-				
	Kyrenia	2,600	Distribution pipes	40	12
11.	Galini	6,000	Lining of canals	312	-
12.	Karavas-Mezere	600	Distr pipes	15	45
13	Karavas-Motidhes	1,100	Distr pipes & channels	31/2	4
14.	Agros-Dihalo-		Irr tank &		
140	rotsos	930	Distr pipes	10	
	10000	230	DIEG. Libes	10	-
1	C/F	£27 , 099	-	2,585½	2,462

15. Agros—K Lambada 16. Agridhi 17. Agridhi Enetiko 18. Agridhi Khoriou 19. Arakapa 20. K. Amian Avgoust 21. K. Amian Kardaki 22. Kalokho 23. Pelondr douridh 24. Pelondr dhia 25. Ayios I Foroyia 27. Agros—F	a ia-Kaouras ia-Pano	Approved for 1969 27 099 900	Natura of Work - Distributon canals	in don Perennial 2.585½ 25	
15. Agros—K Lambada 16. Agridhi 17. Agridhi Erstiko 18. Agridhi Khoriou 19. Arakapa 20. K. Amian Avgoust K. Amian Kardaki 22. Kalokho 23. Pelondr douridh 24. Pelendr dhia 25. Ayios I K. Akkr 26. Ayios I Peroyia 27. Agros—F 28. Agros—F 29. Ayios F Yiannit 30. Khiroki 31. Psevdha 32. Kholetr	Mylos a ia-Kaouras ia-Pano	27 099 900	canals	2. 585½	
Lambada 16. Agridhi 17. Agridhi Erstiko 18. Agridhi Khoriou 19. Arakapa 20. K. Amian Avgoust 21. K. Amian Kardaki 22. Kalokho 23. Pelondr douridh 24. Pelendr dhia 25. Ayios I K. Akkr 26. Ayios I Peroyia 27. Agros-F 28. Agros-F 29. Ayios F Yiannit 30. Khiroki 31. Psevdha 32. Kholetr	Mylos a ia-Kaouras ia-Pano	900	canals		2 462
Lambada 16. Agridhi 17. Agridhi Erstiko 18. Agridhi Khoriou 19. Arakapa 20. K. Amian Avgoust 21. K. Amian Kardaki 22. Kalokho 23. Pelendr douridh 24. Pelendr dhia 25. Ayios I K. Akkr 26. Ayios I Peroyia 27. Agros-F 28. Agros-F 29. Ayios F Yiannit 30. Khiroki 31. Psevdha 32. Kholetr	a ia-Kaouras ia-Pano		canals	25	
Lambada 16. Agridhi 17. Agridhi Erstiko 18. Agridhi Khoriou 19. Arakapa 20. K. Amian Avgoust 21. K. Amian Kardaki 22. Kalokho 23. Pelendr douridh 24. Pelendr dhia 25. Ayios I K. Akkr 26. Ayios I Peroyia 27. Agros-F 28. Agros-F 29. Ayios F Yiannit 30. Khiroki 31. Psevdha 32. Kholetr	ia-Kaouras ia-Pano		canals	25	
17. Agridhi Erriko 18. Agridhi Khoriou 19. Arakapa 20. K. Amian Avgoust 21. K. Amian Kardaki 22. Kalokho 23. Pelondr douridh 24. Pelendr dhia 25. Ayios I K. Akkr 26. Ayios I Peroyia 27. Agros—F 28. Agros—F 29. Ayios F Yiannit 30. Khiroki 31. Psevdha 32. Kholetr	ia-Pano	73			-
17. Agridhi Erriko 18. Agridhi Khoriou 19. Arakapa 20. K. Amian Avgoust 21. K. Amian Kardaki 22. Kalokho 23. Pelondr douridh 24. Pelendr dhia 25. Ayios I K. Akkr 26. Ayios I Peroyia 27. Agros—F 28. Agros—F 29. Ayios F Yiannit 30. Khiroki 31. Psevdha 32. Kholetr	ia-Pano	73			
17. Agridhi Eretiko 18. Agridhi Khoriou 19. Arakapa 20. K. Amian Avgoust K. Amian Kardaki 22. Kalokho 23. Pelondr douridh 24. Pelendr dhia 25. Ayios I K. Akkr 26. Ayios I Peroyia 27. Agros—F 28. Agros—F 29. Ayios F Yiannit 30. Khiroki 31. Psevdha 32. Kholetr			Distr. canals&	17	-
18. Agridhi Khoriou 19. Arakapa 20. K. Amian Avgoust 21. K. Amian Kardaki 22. Kalokho 23. Pelondr douridh 24. Pelendr dhia 25. Ayios I Foroyia Agros—F 28. Agros—F 29. Ayios F Yiannit 30. Khiroki 31. Psevdha 32. Kholetr		1	pipes		
18. Agridhi Khoriou 19. Arakapa 20. K. Amian Avgoust 21. K. Amian Kardaki 22. Kalokho 23. Pelondr douridh 24. Pelondr dhia 25. Ayios I K. Akkr 26. Ayios I Peroyia Agros—F 28. Agros—F 28. Agros—F 29. Ayios F Yiannit 30. Khiroki 31. Psevdha 32. Kholetr	0	1 596	Distr. canals&	- 14	21
18. Agridhi Khoriou 19. Arakapa 20. K. Amian Avgoust 21. K. Amian Kardaki 22. Kalokho 23. Pelondri douridh 24. Pelondri dhia 25. Ayios I K. Akkr 26. Ayios I Peroyia Agros—F 28. Agros—F 29. Ayios F Yiannit 30. Khiroki 31. Psevdha 32. Kholetr			pipes		
Khoriou 19. Arakapa 20. K. Amian Avgoust 21. K. Amian Kardaki 22. Kalokho 23. Pelondr douridh 24. Pelendr dhia 25. Ayios I K. Akkr 26. Ayios I Peroyia 27. Agros—F 28. Agros—F 29. Ayios F Yiannit 30. Khiroki 31. Psevdha 32. Kholetr	ia-Vrysi tou	252	Distr pipes	7	
20. K. Amian Avgoust K. Amian Avgoust K. Amian Kardaki Kalokho Pelendr douridh Pelendr dhia 24. Ayios I K. Akkr 26. Ayios I Peroyia Agros—F					
20. K. Amian Avgoust 21. K. Amian Kardaki 22. Kalokho 23. Pelendr douridh 24. Pelendr dhia 25. Ayios I R. Akkr 26. Ayios I Peroyia 27. Agros—F 28. Agros—F 29. Ayios F Yiannit 30. Khiroki 31. Psevdha 32. Kholetr		1 388	Sub-surface weir	62	18
Avgoust K. Amica Kardaki Kardaki Kalokho Relendr douridh Pelendr dhia Myios I K. Akkr Ayios I Peroyia Agros-F Agros-F Wiannit Khiroki Revdha Kholetr			Irr. tank, & distr.		
Avgoust K. Amica Kardaki Kardaki Kalokho Relendr douridh Pelendr dhia Myios I K. Akkr Ayios I Peroyia Agros-F Agros-F Wiannit Khiroki Revdha Kholetr			pipes		
Avgoust K. Amica Kardaki Kardaki Kalokho Relendr douridh Pelendr dhia Myios I K. Akkr Ayios I Peroyia Agros-F Agros-F Wiannit Khiroki Revdha Kholetr	ndos-Kardama		Distr canals		
21. K. Amican Kardaki 22. Kalokho 23. Pelendr douridh 24. Pelendr dhia 25. Ayios I K. Akkr 26. Ayios I Peroyia Agros-F 28. Agros-F 29. Ayios F Yiannit 30. Khiroki 31. Psevdha 32. Kholetr		420	& pipes	17	13
Kardaki 22. Kalokho 23. Pelendr douridh 24. Pelendr dhia 25. Ayios I R. Akkr 26. Ayios I Peroyia 27. Agros—F 28. Agros—F 29. Ayios F Yiannit 30. Khiroki 31. Psevdha 32. Kholetr	ndos-Appis	1 325	Distr canals.	20	
22. Kalokho 23. Pelondr douridh 24. Pelendr dhia 25. Ayios I K. Akkr 26. Ayios I Peroyia Agros-F 28. Agros-K 29. Ayios F Yiannit 30. Khiroki 31. Psevdha 32. Kholetr		1 32	DISCI, COMICINA	20	2.5
23. Pelondrida dourida Pelendrida Ayios I K. Akkr. 26. Ayios I Peroyia Agros—F. 28. Agros—F. Yiannit 30. Khiroki 31. Psevdha 32. Kholetr	orio	561	Distr, system	44	16
douridh 24. Pelendr dhia 25. Ayios I K. Akkr 26. Ayios I Peroyia 27. Agros-F 28. Agros-F 29. Ayios F Yiannit 30. Khiroki 31. Psevdha 32. Kholetr	ria-Koun-	1-1-309	Distr. canals	45	
24. Pelendr dhia 25. Ayios I K. Akkr 26. Ayios I Peroyia 27. Agros-F 28. Agros-F 29. Ayios F Yiannit 30. Khiroki 31. Psevdha 32. Kholetr		1	DISUL SUCCESSION S	47	* * * * * * *
dhia 25. Ayios I K. Akkr 26. Ayios I Peroyia Agros—F 28. Agros—F 29. Ayios F Yiannit 30. Khiroki 31. Psevdha 32. Kholetr	ria-Pervolou-	1.150	Irr. tank & distr.	8-	4
K. Akkr 26 Ayios I Peroyia 27 Agros-F 28 Agros-K 29 Ayios F Yiannit 30 Khiroki 31 Psevdha 32 Kholetr	1 1 1 1 1 1 1 1 1 1 1 1 1 1 1 1 1 1 1		pipes	1	
K. Akkr 26 Ayios I Peroyia 27 Agros-F 28 Agros-K 29 Ayios F Yiannit 30 Khiroki 31 Psevdha 32 Kholetr	Ioannis Agrou	1 500	Distribution	30	10
Peroyia 27. Agros—F 28. Agros—F 29. Ayios F Yiannit 30. Khiroki 31. Psevdha 32. Kholetr			system		
Peroyia 27. Agros—F 28. Agros—F 29. Ayios F Yiannit 30. Khiroki 31. Psevdha 32. Kholetr	Ioannis Agrou	540	Distribution	16	_
28. Agros-K 29. Ayios F Yiannit 30. Khiroki 31. Psevdha 32. Kholetr		to be the T	system		
28. Agros-K 29. Ayios F Yiannit 30. Khiroki 31. Psevdha 32. Kholetr	Paliotinos	500	Lining of canals &	4	
29. Ayios F Yiannit 30. Khiroki 31. Psevdha 32. Kholetr	4 4 4	1	distr pipes	to the	
Yiannit 30. Khiroki 31. Psevdha 32. Kholetr	K. Erimos	750	Distr canals&pipes	20	
30. Khiroki 31. Psevdha 32. Kholetr		510	Distribution	12	-
31. Psevdha 32. Kholetr	tsin,		system		
31. Psevdha 32. Kholetr	itia	5,400	Distr. system	120	350
32. Kholetr	as	1.050	Distr. system	20.7	55
	ria	143	Lining of canals	-	-
		528	Distr pipes	25	11
34. Gypsos-	-F'sta	1.310	Construction of	-	70 & 730
			R C. channels		·spate
		1			irrigation
				3 071	0.000
Tota		£47 304		2 0771	2.961

5.6 Small Irrigation Works put in hand in 1969 but not completed and carried over for completion in 1970

As it was stated before, 20 such schemes of an estimated cost of £108 420 were put in hand during 1969 but were not completed by the end of the year and were carried over completion in 1970. These 20 schemes include two schemes for lining canals in the Western Mesaoria, one Recharge Scheme, four pumping schemes and 13 Minor Irrigation Schemes and are shown in the lists that follow:

Small Irrigation Works put in hand during 1969 but not completed and carried over for completion in 1970

A. Lining of canals in Western Mesaoria - Schemes started in 1969 but not completed by the end of the year

Ser. No	Name of Scheme	Amount approved for 1969 &	Amount carried over for 1970 £
1.	Morphou - Ovgos Prastio	5 000 15 000	4 452 9 541
	Total	20 000	13 993

B. Recharge schemes put in hand in 1969 but not completed and carried out for 1970

Ser.	Name of Scheme	Amount approved for 1969 &	Amount carried over for 1970 £
1,	Famagusta - Dherynia	19 000	5 765

C. Pumping Schemes put in hand in 1969 but not completed during the year and carried over for completion in 1970

Ser, No.	Name of Scheme	Amount approved for 1969 &	Amount carried over for 1970 &
1. 2. 3. 4.	Potami (original est. cost £10 000) Zyyi - Tokhni Anglissidhes Maroni - Phase I	3 970 8 500 6 400 4 300	2.826 5 338 3 724 2,417
	Total	23 170	14 305

D. Minon Irrigation Schemes put in hand in 1969 but not completed during the year and carried over for completion in 1970

Ser.	Name of Scheme	Amount approved for 1969	Amount carried over for 1970 £-
1, 2, 3, 4, 5, 6, 7, 8, 9, 10, 11, 12, 13,	Pyrgos Tyllirias Galata (Esso) Kalopanayiotis—Troullinos Moutoullas — Katouris Psomolophou K. Amiandos—P. Phylagra K. Amiandos—K. Phylagra Agros — Dihalorotsos Dhierona Ephtagonia Potamiou Prodhromos Arsos	10,000 4,000 3,300 4,500 6,000 1,700 2,600 1,200 300 2,800 2,300 4,350 3,200	1,145 709 1,103 1,188 1,512 1,040 751 1 137 262 610 640 3 374 2 046
	Total	46 250	15 517

5.7 Small Irrigation Works not put in hand during 1969, and carried over for execution in 1970

As it was mentioned before 14 Small Irrigation Schemes could not be put in hand during 1969 for various Administrative reasons which are,

- (a) The delay in the issue of loan funds due to arrears on previous loans
- (b) Pending the completion of acquisition formalities
- (c) Pending the results of drilling new boreholes
- (d) The freezing of funds for some schemes

These 14 schemes of an estimated cost of £50,407 are shown in the list that follows:

Small Irrigation Works approved for execution in 1969 but not put in hand and carried over for execution in 1970

Ser. No.	Name of Scheme	Nature of Work	Estimated cost £
1	Akaki-1968 scheme	Lining of canals	5 550
2	Akaki-1969 scheme	-do-	5 000
3	Peristerona-1968 scheme	-do-	5 550
1	Peristerona-1969 scheme	-do-	5 000
5	Zodhia. Kato-1969 scheme	-do-	5 000
5	Elea Chiftlik-Kyrenia	Recharge Works	3 000
7	Akhna - F'sta	-do-	1 200
8	Kato Koutraphas	Pumping Scheme	7 000
9	Massari	-do-	3 300
10	Angastina	-do-	4 200
11	Ayios Pavlos-Dhima tou khoriou	Minor Irrigation so Scheme	heme 500
12	Trimiklini	-do-	907
13	Agros-Kaoukkaris	-do-	600
14	Kato Akourdhalia	-do-	3 600

€50 407

5.8 Restoration of flood damages

The heavy rainfall over the whole island during the rainfall year 1968-1969, caused considerable damages on a number of Domestic Water Supply and Irrigation Schemes. On some occasions the extend of these flood damages was enormous, and some villages remained without drinking water for some weeks. In the case of Kythrea Town and the 20 villages that derived their water supply from the Kephalovrysos spring, Government had to supply them with water by means of tankers. On other occasions, especially in the Paphos District complete pumping units with their pump-houses were swept away by the flooding river.

To remedy the situation and restore all the flood damages Government allocated an amount of £40 162 for the restoration of 19 Domestic Water Supply Schemes and 41 Irrigation Schemes. In total an amount of £36 849 was spent during 1969 on all 60 Water Supply and Irrigation Schemes. Lists showing the 19 Domestic Water Supply Schemes and the 41 Irrigation Schemes that were restored from the flood damages during 1969 are given on next page:

Restoration of flood damages

A, Domestic water supply schemes damaged and restored during 1969

Ser. No.	Name of Scheme	Amount approved for 1969 £	Remarks
1. 2. 3. 4. 5. 6, 7. 8, 9. 10. 11. 12. 13. 14. 15. 16.	Evrykhou Ayios Georghios Kafkalou Palekhori Peristerona Ergates Ayios Theodhoros (L'ca) Ypsonas-Polemidhia Trimiklini Regional Scheme Ayios Amvrosios (L'ssol) Kissousa Sotira Kividhes Pano & Kato Pakhna Kolossi - Erimi Korphi Kouklia (Paphos) Polis - Prodhromi Nikoklia Kissonerga	700 80 20 80 30 90 800 580 400 500 400 210 300 800 200 300 1 100 100	
	Total	7 590	

B. Irrigation schemes damaged and restored during 1969

Ser No.	Name of Scheme	Approved amount for 1969 2	Remarks
1.	Akaki-Meniko (Riatiko)	250	
2.	Peristerona-Astromeritis	350	
3.	Kato Koutraphas	930	
4.	Tymbou	1 275	
5.	Katydhata	850	
6.	Kythrea	2 000	
7.	Vitsadha-Kiordere-Halaza	150	
8	Limnia-Stylli (Plakos)	200	
9.	Strongylos-Ashia(Toumbes)	1 000	From D. O. Funds
10.	Limnia-Ayios Serghios	250	(22D-5)
	(Kourouklas)		The state of the s
11.	Trimiklini Dam	650	A LEGISLAND OF THE PARTY OF THE
12,	Perapedhi Distribution system	480	The state of the s
13.	Arakapas (Angoulos)	70	THE RESERVE OF THE RE
14.	Ayios Pavlos		TOP STATE OF THE
-	i. Dhomes	300	
	ii. Yiannitzi	90	
15.]	Kapilio	660	
16,	Dhymes		
	1. Kambos	55	
1	ii, Hji Pelendros-		
1	Kardhama	100	
	iii. Livadhi	100	THE PROPERTY OF THE PARTY.
	iv. Kambos-Kardhama	60	
	v. Hji Physsouni— Kardhama	90	

-			-
Ser. No.	Name of Scheme	Amount approved for 1969 £	Remarks
	B/F	9 910	
17:	Ayios Theodhoros-Agrou		
1	i Vasiliki-Pinekas	82	
	ii. Ayios Georghios	40	AND A CHARLES HER CALL
N. Janes	iii. Maroudhes	150	
18	Agridhia	Man his manager and the	BIT IN STATE
	i. Yeradhia	50	The salar outside and
1	ii, Kaminadjia	90	
19.	Agros		The state of the s
131	i. Pano Yitonia	40	
	ii. Kamara-Omiridhes	20	
	iii. Kokkines	75	F FFE
1	iv. Mylos-Lambada	135	to the same of the same
20.	Ayios Therapon	5 170	and the second s
21.	Mathikoloni (Esso Pervolia	since mere l'al	E EMPAREMENT REL
1 00	& Paleomylos)	95	
22.	Mandria (L'ssol) Moniatis	45	21-1
24.	Kato Amiandos-Pelendri	50	
25.	Kilani	1,340 3 010	Say of the party labels and the say of the s
26.	Arsos	240	
27.	Paleomylos-(Hardji)	200	Name of the state
28	Lemythou	240	and the second second
29.	Kato Platres	185	
30.	Prodhromos (Kyparissi)	110	
31.	Tris Elies (Dhrakoudas)	250	No Personal National Control
32.	Ayios Dhemetrios (Kaloyiros)	140	AT THE REAL PROPERTY.
33.	Phini	/130	
34.	Potamitissa		
Li Talis	i. Hassanis	30	
1 1	ii. Arsoulou	45	STEE STEEL STREET STREET
35.	Polemidhia distribution		
		4 000	CT MELITATION IN
36,	Nikoklia Walata	1 650	CONTRACTOR AFRICA
37.	Nata-Kholetria	2,000	
38.	Kelokedhara-Ziripillis	1 100	toly this you
39.	Amargeti-Ziripillis Odhou (L'ca)	1 000	
40.	oution (n.est)	950	
	Total	£32 572	

5.9 Major projects

The activities in this field during 1969, were concentrated on the construction of the Yermasoyia Dam, the extension of the Distribution system of Mavrokolymbos, Kalopanayiotis and Kiti Dams, and the raising of the Morphou Dam.

5.9.1 Yermasoyia Dam

This dam was completed and filled with water at the end of 1968. During 1969, the Department carried out same minor works, such as fencing the reservoir at the north side of the bridge over the radial gates and asphalting the part of the road to Phinikaria over the dam crest.

Several meetings with the contractor Messrs Cybarco were held, for the purpose of settling outstanding claims. Some claims have been settled amicably and other will be dealt with, by arbitration.

5.9.2 Mavrokolymbos Dam

During 1969, this dam was full, and was overflowing during winter and spring. No work was carried out on the dam during the year, except on the distribution system phase II.

The main conveyor pipeline composed of, from 24-8 inch in diameter asbestos-cement pressure pipes 9828 feet in length was laid. Water from the dam was used for irrigation at Kissonerga, Khlorakas and Emba, all through the 1969 irrigation season.

5.9.3 Kalopanayiotis Dam

Some minor works were carried out on the distribution system and some other minor works at the dam.

5.9.4 Polemidhia Dam

Work on grouting in the left abutment of this dam was put in hand in the Autumn of 1969, and continued until and after the end of 1969. An amount of £28 000 was allocated for this work on grouting.

From constructional testings the grouting shows satisfactory results. When the dam is full we will know for certain, whether additional grouting is necessary.

2. Because of the 1968 - 1969 floods part of the main conveyor pipeline from the dam to Zakaki, was damaged at certain points in the riverbed. The parts of the pipeline were repaired, and properly protected.

5.9.5 Morphou Dam

This dam was raised by four feet, for the purpose of increasing the capacity of the spillway. In total 560 cubic metres of concrete was laid also, and 46 000 cubic metres of river aggregate was placed, for the raising of the rest of the dam.

The total expenditure for this work was £12,885.

5.10 Western Mesaoria-recharge works

5.10,1 Protopapas Dam

In the Morphou Serakhis river, one earth dam with a weir consisting of cabions was constructed at a cost of £12,013.

This dam is located in the Serakhis river at the locality known as "Protopapas". It is 15 feet high and has a capacity of 20 million gallons.

For this work the following quantities of materials were used :

i.	River aggregate	32	300	cubic	metres
ii,	Clay	3	080	91	11
iii.	Cabions		937	79	99
in	Earthmoving machinery used	1	859	hour	ng

5.10.2 Repairs to the spreading grounds at "teratsia" locality

Those spreading grounds were completed in 1968. The 1968 - 1969 floods caused some damages to the embadement and the inlet structure of these reservoirs and we had to repair them before the 1969 - 1970 rainy season.

In total the materials used were :

i. River aggregate 15 400 cubic meters ii. Concrete 385 " " iii. Earthmoving machinery used 2 140 " "

The total expenditure on this work was £ 4919

5.11 Workshop

The workshop of the Department forms a branch of the Construction Division, but it carries out work for other Divisions as well, i.e. the Planning the Maintenances and Operation and Water Resources. It is equipped with all facilities for carrying out all kinds of constructional works, that include earth moving equipment, motor transport, carpentry, plumbing fittings, the slotting and perferation of drilling casing and grinding and electro-welding of drilling bits. Installations and maintenances of pumping units for domestic water supplies and irrigation are carried out by the workshop. The dispatching of materials and stores to all sites of work all over the island is also done by the workshop.

The labour force of the workshop during 1969, consisted of an average of 72 regular and 14 casual artisans specialized in all activities of this branch of the Construction Division. 7 regular and 3 casual labourers were employed by the Dispatching Section of the Workshop.

The maintenance of the heavy earth moving equipment and other minor machinery, including the land rovers and drilling rigs, was carried out at a cost of £47 306 and includes replacement of fittings and other accessories.

The total operational hours of the equipment and the mileage covered by the land rovers is as shown below:

(a) Heavy earth moving equipment 74 509 hours (b) Motor vehicles 893.797 miles

The following machinery was condemned during the year by the appropriate condemnation board.

- 1 No, Lorry Reg. No. CH 476
- 3 Nos Air Compressors
- 1 No tractor buldozers
- 1 No tractor traxcavator
- 2 Nos diesel engines
- 3 Nos Portable pumps
- 1 No high pressure and piston pump
- 1 No crane gantry hoisting
- 2 Nos concrete vibratons
- 1 No sand grinder

Total 16

The activity of the workshop was extended to:

	Amount spent
(a) 20 new pumping installations for domestic sup	oplies 8 047
(b) 19 new pumping installations for irrigation	2 748
(c) 137 repairs to pumping installations for domes supplies	2.658
(d) 13 repairs to pumping installations for irrigation	173
(e) Various castings and fittings	20.473
(f) Various corpentry works	6 400
(g) Various masonry works	900
(h) Dispatching of materials and stores	4 512
(j) Improvements to the Workshop buildings	5.035
	· · · · · · · · · · · · · · · · · · ·
	Total £ 50 946

The total mechanical equipment as on 31.1.69 is shown below:

	Mechanical Equipment	No
	Ruston Bucyrus Drilling Rigs 22 W Ruston Bucyrus Drilling Rigs 60 RL	10
	Caterpillar D 8 Caterpillar Traxcavators 955	2 3 2 1 1
	Allis Chalmers Traxcavator Ruston Bucyrus Excavator RB 10	1
	Ruston Bucyrus Excavator RRB 19	1 2
	Excavator Smith 3/4 cu yd	- 2
	Mobile Plant	
	Small Gore Drill Core Drill 200 ft, Depth	1 2
	Grouting Drill Pneumatic 150 ft	1
	Wagon Drill Overburden	1 1 3 2 12
	Concrete grouting machine Compressors	12
	Diesel Alternator	8
	Electrosubmersible test pump Turbine deep-well test pumping units	2
	Pleuger deep-well test pumping units Centrifugal pumping Units	2 2 4
	Portable Works Pumps	30
	Sheepfoot Rollers Vibrating soil Compactors	16
	Vibrating Rollers	3 3 27
	Vibrators Concrete Mixers	27 41
	Cranes	1
	Hoists Lorry mounted portable 3 ton borehole pump	3
	cranes	3
	Thornycroft Tractive unit low loader Dumpers	3 1 2 1 2
	5 ton Diesel Lorry (Austin)	1
	Bedford R.L. Lirry Land Rovers	21
	Austing Gibsy	
	Toyota Land Cruiser Toyota Station Wagon	6
	Cortina Station Wagon	1
	Pumps for Test Pipes Rubber tyred Compaction Rollers	1 6 8 1 1 2 6
4	Sludge Pump Pneumatic	6
	Cutting Machine for Pipes Air Concrete Vibrators	6
	Workshop Plant	
	College Bade Bade Bade Bade Bade Bade Bade Bad	
	Drilling Machine Planning Timber Machine	4
	Bandsaw Timber	1 1 1
	Bar Bender Bar Cutter	1 2
		_

Mechanical Equipment

	No
Electric Welders	7
Forges	1
Compressor Air (Tecalemit)	2
Grinding Machine	3
Hack - saw Electrical	. 2
Wood-cutting Machine	2
Plate Bending Machine	1
Spark Plug testing Machine	1
Battery Charging Unit	1
Hydraulic Press 100 ton capacity	1
Band saw Grinding Machine	1
Pipe Slotting Machine	1 .
Hydraulic Pipe Bending Machine	1
Tractor Track Service Tool	1
Soltering Iron Heater	2
Cast iron, Aluminium of Bronze	
Casting Forge	1
Tube Vulcanizing Machine	1
Tyre Extracting Equipment	1
Paint Spraying Equipment	1
Letter Printing Machine	1



Famagusta Water Supply
Laying of pipeline from Khirokitia to Phrenaros Reservoir.



Casting of Roof Slab on 450,000 gallons capacity underground Reservoir at Khirokitia for Famagusta Water Supply.

5.12 Famagusta Water Supply Project Special Construction Report

By

C. Andreou Resident Engineer

5.12.1 Introduction

The Famagusta Water Supply Project, consists of :

- 1 One main corveyor pipeline 208 367 feet long, which starts at Khirokitia station and terminates at Phrenaros village
- One R.C. Reservoir at Khirokitia having a capacity of 450000 gallons
- One R C. Reservoir at Phrenaros village having a capacity of 1000000 gallons
- 4. One break pressure tank (a float valve chamber of 14 x 10 x 11 feet, and a circular tank having a capacity of 100000 gallons).
- 5. The pumping installations with the following boreholes:
 - (a) Two boreholes at Khirokitia
 - (b) One borehole at the junction of the Nicosia-Limassol road and the road leading to Psematismenos village
 - (c) Three boreholes near Vasilikos river

For the main conveyor pipeline, Asbestos Cement Pipes were used, Steel pipes were used for the pipelines leading from the boreholes to the Khirokitia reservoir.

5.12.1.1 Main Conveyor Pipeline

Excavation-Pipelaying-Testing

(a) Excavation

The whole length of 208367ft(63551 m.) was divided into seven sections. In each section there was one technical assistant who was in charge and was assisted by an assistant chief foreman and by a daily paid technical assistant.

The excavation started late in 1968 at the chainage 103 378 feet, and was completed on the 7th November 1969.

In section one between the chainages 3500 feet and 5000 feet, we had to remove part of a hill along the road which amounted to 40000 cubic meters of earth. This was a laborious task

The width of the excavated trench was 3'-6" and the average depth was about six to seven feet.

A length of 85000 feet (over 40% of the total length of the trench) was excavated by means of air compressors and explosives as the ground was very hard. The explosives used had a total weight of approximately 21 tons.

For the excavation the following equipment was used

Twelve

Thirteen

(9) Dragshovels(12) Diggers(13) Aircompressors

The maximum number of Foremen used for the excevation was twelve (12). The excavation was delayed for nearly two months due to adverse weather conditions, (January-February),

5.12.1.2 Pipelaying and Delivery of Pipes

The first pipes arrived in September 1968 and were delivered on site.

On arrival, the pipes were inspected thoroughly in the Famagusta harbour. The sound pipes were transported immediately to the site, whilst the damaged ones were checked by the Insurance Company Surveyors before being transported

The bottom of the trench was trimmed and leveled properly according to the designed levels. On the bottom of the trench we placed a layer of 4" of sand on top of which the pipes were laid.

The pipes used were of Italian (Eternit) and Yugoslavian (Dalmacija Cement) origin.

Pipes of the following diameter and classes were used .

CLASS	DIA. MM	The second	LENGTH FT.	ORI	GIN
B 12 kg/cm ² C 18 kg/cm ² D 24 kg/cm ² C 18 kg/cm ² D 24 kg/cm ² D 24 kg/cm ² C 18 kg/cm ² C 18 kg/cm ² C 18 kg/cm ²	500 500 500 600 600 650	3	18100 35202 3900 12000 28500 46665 64000	77 77 77	Italy "" " " " " " " " " " " " " " " " " "

208367 Total =

The pipe laying started on the 21st November 1968.

Due to the late delivery of pipes during 1968 and to the adverse weather conditions no pipes were laid during December 1968 and January 1969,

The pipelaying was completed on the 22nd November 1969, This was delayed by over one month in section one due to the excavation mentioned in previous page.

The following length of pipes were delivered by the Suppliers at Famagusta harbour.

OLASS	DIAM. MM	I	LENGTH (ft)	OR	IGIN
12 kg/cm ² B	500	5810	19024	Eternit	Italy
18 kg/cm ² C	500	11210	36736	11	11
24 kg/cm ² D	500	1300	4264	11	11
18 kg/cm ² C	600	3905	12808	11	17
24 kg/cm ² D	600	9005	29536	11	17
12 kg/cm ² B	650	15000	49200	11	11
18 kg/cm ² C	650	20181	66194	Dalmaci	ja Cement
				Jugos	
Notes district and the deduction of the second	Total	66402	217798		

Steel pipes were used at Road and River crossings.

Six foremen were used for pipelaying. The equipment used for the pipelaying was the following:

- (3) Three Lorry cranes
- (3) Three Cranes on chains

The cranes were also used for the unloading of the pipes

5.12.1.3 Testing

The pipeline was usually tested in sections of between 1200 feet and 3000 feet long; in some instances we tested sections over 3000 feet long.

Before any pressure was applied, all bends, tees and valves were anchored properly, and the pipeline was backfilled with the joints left exposed for checking purposes.

The testing pressure applied was 1.5 times the required pressure. For pipes class "B" we applied 128 psi (9,0 kg/cm²) and for class "C" 190 psi (13,5 kg/cm²).

After the completion of every test, the joints were backfilled and a test was carried out for two hours for checking purposes.

The table below shows the number of sections tested and the tests performed.

CLASS	DIA	No of sections	No. of sucessfull Tests	No of Non successfull Tests	Total Number of Tests
В	500	9	9	7	16
C	500	14	14	10	24
D	500	. 1	1	3	4
C	600	5	5	3	8
D	600	13	13	24	37
В	650	17	17	3	20
C	650	23	23	10	33
To t	2 1	82	80	60	7.40

The testing of pipes was completed on the 3rd December 1969. A maximum number of nine Foremen were used for testing the pipeline.

5.12.1.4 Construction of Valve Chambers

The number of concrete valve chambers which were to be constructed originally was 140, but due to the changing of the design this number was increased to 193.

The construction of the Valve chambers commenced in October 1969 and it is still going on. Hundred and fifty two valve chambers were constructed during 1969

Except for the main chambers of the washouts some smaller chambers are constructed at the end of the outflow pipe of each washout which are serving as stilling basins.

The construction of all the chambers will be completed by the end of January 1970. Twenty of the valve chambers were constructed with cement blocks,

5.12.1.5 Pumping Schemes

Pipeline

The works for the excavation and pipelaying started in June 1969. The trench to be excavated has a total length of 31 610 feet long and the total length of the pipeline will be 40 660 feet.

The difference between the trench to be excavated and the pipeline is due to the fact part of the pipeline from Psematismenos and Khirokitia boreholes will be laid in the same trench as the pipeline from Vasilikos river boreholes.

Up to the end of October 1969 we excavated 25 210 feet of trench.

The work could not be completed during 1969 because new boreholes will be drilled in a new area in Vasilikos river.

Up to the end of October 1969 we laid and tested the following length of pipeline.

DIA.	CLASS	LENGTH LAID (ft)	LENGTH TESTED (ft)	REMARKS
1011	Welded	5 287 4 226	5 287 4 226	Completed Completed
12"	Andrew Television	21 146	.8 956-	Laying Completed Not yet
12"	Seamles	3 .386		Completed

In the mean time we started the welding of the copper strip for the cathodic protection and the work of bitumen protection of the joints. This work is still going on.

A total number of twenty three valve chambers must be constructed. Up to the end of the year eight were constructed,

The valve chambers are constructed with cement blocks.

The pumhouses of Khirokitia and Psematismenos boreholes were constructed during the period under review.

The departmental workshop completed during December 1969 the Electrical installations and istalled the submersible pump in one of the two boreholes at Khirokitia river. On the 9th December 1969 the Electricity Authority of Cyprus inspected and connected the above pump.

On the same date the pump was put in Operation and started to extract water.

5.12.2 Reservoirs

Khirokitia Reservoir

The Khirokitia Reservoir is an underground reservoir and is located on the 30th milestone of the main Nicosia-Limassol road, and has a capacity of 450000 gallons (2050 m³).

The walls of the reservoir were constructed of mass concrete. The reservoir is separated in two by means of a partition wall. The excavation for the reservoir commenced on the 19th May 1969 and it was completed on the 19th July 1969.

Five thousand six hundred and seventy four (5674 m³) cubic meters of excavation was carried out.

For the valve chambers and the drainage pipes we excavated 514 m³. The casting of the foundations started on the 24th July 1969 and of the walls on the 19th August 1969; the walls were completed on the 25th October 1969. At the same time the columns and the bottom slabs were cast.

For the construction of the bottom slab the following materials were used.

A 6" thick layer of sea aggregates
A 4" thick layer of lean concrete and an 8" thick slab of reinforced concrete.

For the drainage of the bottom of the reservoir 4" Ø perforated asbestos cement pipes were placed as sub drains and 6" Ø A.C. pipes non perforated as main drains.

The roof slab of the first compartment was cast on the 18th November 1969 we used 90m of concrete. The shuttering and the reinforcement for the roof slab of the second compartment were nearly completed during December 1969.

During December 1969 we commenced and completed the excavation of the chlorination house. We carried out 414 m of excavation.

5,12,2,1 Phrenaros reservoir

This reservoir is located south of Phrenaros village and has a capacity of 1000000 gallons (4540 m³). This reservoir is also separated in two compartments. The execuation started on the 16th June 1969 and up to the end of the year we carried out 8 500 m³ of excavation.

After the excavation of top layer (four feet thick) which was of very hard rock the bottom layer was very soft rock and it has been decided to go deeper in order to find suitable ground for the foundations.

The casting of the foundations started on the 23rd October 1969. For the construction of the foundations the mixture used was 1:4:8.

Up to the end of December 1969, 1920 m³ of concrete was used for the foundations. The north side of the foundations has not yet been completed.

The first casting of the walls took place on the 29th December, 1969. On the above date 42 m of concrete was cast.

5.12.2.2 Break Pressure Tank

The excavation of the Break Pressure Tank, was started and completed in April 1969. Due to alterations to design, the construction of the Break Pressure Tank was delayed by three months.

The Break Pressure Tank consists of one rectangular chamber with a floating valve and an overflow pipe and a circular tank which has a capacity of 100000 gallons

The casting of the chamber was completed in one phase on the 23rd July 1969. The casting of the roof slab is not yet completed due to the fact that the float valve has not been delivered.

The casting of the foundations of the circular tank started in August, 1969. The first lift of the wall was cast on the 29th August, 1969, and the second on the 8th September, 1969. The roof slab of the circular tank was cast on the 2nd and 3rd October 1969.

General

The work on the main conveyor pipeline was completed during 1969 according to the program.

On the 30th December, 1969, His Execlency the Minister of Agriculture and Natural Resources inaugurated the above pipeline.

At this point I would like to express my sincere thanks to all Technical Assistants, Chief Foremen, Asst Chief Foremen and the Foremen who with hard work contributed to the early completion of of the project.

VI. MAINTENANCE AND OPERATION DIVISION

By

K. C. Hassabis Head of Division

6.1 The Division is composed of two branches:

- i, Maintenance and Operation of Major Irrigation Projects and
- ii. Maintenance and Operation of Domestic (Town) Water Supplies

6.1.1 Maintenance of Major Irrigation Projects

Maintenance of these works may be divided into the following functions:

(a) The regular inspection of the works

This is done by the Engineers of the Department each of whom has been assigned with the inspection of a number of dams. They have to inspect regularly each dam project and report on any prublem that needs special attention or repairs.

(b) The keeping of regular observations and records of the behaviour and condition of the various structures

These observations are taken by a special team of the topography section and by officers assigned to each of the most important dams. The results are plotted and reviewed as necessary.

(c) The actual work of maintenance

The unusually high rainfall which occured in the 1968-1969 rainy season and the resulting high run-off and floods have affected in some degree a number of dam projects, created a number of some serious maintenance problems, and in a few cases caused considerable damage.

The most important maintenance and other reconstruction works executed in 1969 are described in some detail below, while at the end of the section a summary table of the maintenance work is given.

The various projects are divided into :

i. Government Projects

These are built, maintained and operated entirely by Government.

ii, Contributory Projects

These projects belong to the Irrigation Divisions, who contribute a proportion of the cost of construction of the project (varying from \frac{1}{2}, \frac{1}{3} to \frac{1}{4} of the cost) the remainder of the cost being borne by Government. Maintenance of such projects is done under the supervision and advice of the Department. In cases of major maintenance work, the Department undertakes the work and Government contributes part of the cost.

i. Government Projects: Maintenance

Argaka-Magounda Expenditure: £ 85.-

No major problems faced. Routine maintenance work carried out.

The tunnel gate is not in working condition. For the repair of the gate it is necessary to empty the dam. Demand for irrigation water late in the year did not allow the emptying of the dam for this work. This will be done in 1970.

Ayia Marine: Expenditure £ 153

Routine maintenance work only

Kiti dam : Expenditure € 2100

A reinforced concrete retaining wall, 100 ft long by 10 ft. high, was built at the end of the spillway to protect private property from erosion caused by the spillway overflow. Cost of the wall was £ 1400. Kiti dam overflowed on the 14th January 1969, and there was considerable overflow for several days.

A 500 ft long drain was constructed at the toe of the embankment on the right hand side of the tunnel outlet in order to facilitate draining of water seeping through the dam foundations from the reservoir.

Other work included painting of the bridge and all metal work, repairing of water meters and filling of existing wells within the reservoir.

Mavrokolymbos : Expenditure £ 227

The maintenance work done during the year involved painting and fencing of the guard house, painting of the metal work above W.L., treatment of the bridge timber, and commencement of temporary remedial works downstream of the spillway, which are to be completed early in February 1970.

On the night of 21st and on the 22nd March 1969 a large flood occurred, causing considerable overflow from the spillway.

The maximum height of overflow observed at 5 00 a.m. of the 22nd March 1969 was 1.46 ft above spillway weir crest level. The relative rainfall records at Marvokolymbos dam were as follows:

18.3.69		0,6211
19.3.69		0.66"
20.3.69	_	0,98"
21.3.69	- /	2.3211
22.3.69		0,6011

As the outlet of the lined spillway is situated about 30 ft. above the river bed level, considerable erosion has taken place between the end of the spillway and the river channel. In order to protect the spillway bucket, the eroded area was filled with rip-rap secured in concrete. However this is only a temporary measure until a proper study and more permanent works are designed. This work commenced late in 1969 and was completed early in 1970.

The remedial works for stabilising the slopes of the reservoir area, which have been executed in 1968 have proved to be guite satisfactory, and no appreciable movement which would reduce the capacity of the reservoir has been recorded, in spite of the heavy rainfall.

Some slides along the main conveyor canal have destroyed part of the canal. This has been temporarily repaired, but more permanent work is necessary

Polemidhia dam : Expenditure

(a) Routine maintenance £ 368

(b) Flood damages repairs £ 3944 £ 4312

The maintenance work included painting of the guard house, bridge rails, treatment of timber, repairs of water meters, purchase of spare parts for water meters and other minor routine maintenace works.

Large floods occured towards the end of December 1968 and during January 1969, which damaged and washed away a number of pipes of the main conveyor pipeline. These were replaced and protective measures to secure them against damage from similar future occurrences were taken

The floods washed away the boulders placed at the end of the lined spillway, which stops short and at a higher level than the river bed. No remedial measures were taken in this respect, since the pools created by the erosion of the soft ground, will act as stilling pools for the absorption of energy in future.

Pomos : Expenditure £ 285

Mainly continue maintenance work was done during the year.

Syngrassi: Expenditure during 1969 £ 420

The dam overflowed following the heavy rainfall of the 1968-1969 winter season.

Transverse cracks appeared on the embankment on both sides of the spillway. These were probably due to movements of the retaining walls of the spillway. The depth of the cracks were about 12 ft on the right hand side and about 8 ft. on the left hand side. The fill was removed and replaced and reconsolidated. Other work included the improvement of the Lapathos recharge inlet system i.e. construction of concrete protective walls, lowering of suction sump, repairing of the pump house etc.

Work started in November 1969 and was completed at the end of January 1970. The total cost was about £ 956 = out which £ 420 were spent in 1969.

ii. Contributory schemes

Trimiklini Dam : Expenditure £ 2100

Government contribution £ 1564 (including £650 from flood damages vote).

Village contribution € 536

The effects of the large floods which occurred in December 1968 and January 1969 were most severe in the case of Trimiklini dam.

This dam had been completely desilted in the first two weeks of December 1969, and the gate was secured in the open position to allow the winter floods which usually carry large amounts of silt to pass unhindered through the tunnel.

However, the floods which occurred later in December, brought large quantities of silt, debris etc., mainly from the wastes of Asbestos Mines. The debris blocked the open tunnel entrance, and silt accumulated to a depth of about 80 ft. In addition the floods washed away the conveyor pipeline joining the dam outlet to the Distribution System Canals

Combined efforts of the Department and the Royal Engineers succesded in opening the tunnel entrance repeatedly; however, the entrance was blocked again very soon and new efforts were necessary to keep the tunnel entrance open, so that desilting of the reservoir would take place by the flowing water.

Meanwhile other arrangements including the installation of a pump and a temporary pipeline were made to ensure irrigation during the summer.

By the end of the year most of the accumulated silt has been removed from the reservoir.

The conveyor pipeline will be replaced in the early part of 1970, while it is expected that permament repairs of the gate will be done at the end of the summer of 1970, following end of the irrigation period.

6.2 Morphou-Serrakhis Dam and Recharge Works

The winter floods washed away part of the recharge basin below the dam and caused some minor damage to the rip-rap of the dam. The recharge works were repaired at a cost of £ 4900; the dam was raised by 4 ft, to allow a larger flood to pass safely through the spillway and the damaged rip-rap has been replaced. The cost for this work on the dam was £12900.

This work is not included in the list given below, because it was executed from other funds.

6.3. Maintenance of other contributory dam projects

The high river flows of the 1968 - 1969 Winter affected to a smaller degree several other projects. These have been repaired during the year.

The table given on next page summarizes expenditure incurred during the year 1969 on maintenance of dam projects.

MAINTENANCE OF DAM PROJECTS - SUMMARY TABLE OF EXPENDITURE

(i) Government Projects

No.	Project	Expenditure	Remarks
1	Argaka—Magounda dam	£ 85	Routine maintenance. Tunnel gate not in operational condition
2	Ayia Marina dam	€ 153	Routine maintenance
3	Kalopanayiotis dam	-	-
4	Kiti dam	€ 2100	Routine maintenance. Construction of retaining wall for erosion control construction of drains, cleaning of canals etc.
5	Mavrokolymbos	€ 227	Routine maintenance work. Com- mencement of temporary remedial spillway works. Temporary re- pairs of canals damaged by slides.
6	Polemidhia	€ 4312	Major repairs to pipeline dama- ged by floods, and routine maintenance. Of the amount spent £368 was from maintenance vote & £ 3944 from floods damages vote
7	Pomos	€ 285	Routine maintenance
8	Yermasoyia	_	
9	Syngrassi	£ 420	Repair to embankment near spil- lway & to recharge intake works. Work continuing
	Sub-total (i)	£ 7582	i,e £ 3638 from maintenance vote and £ 3944 from flood damages vote

(ii) Contributory Projects

No.	Project	Exp	enditure	Remarks	
		Govt.	Contrn	Total	I C II & I K S
1	Agros	€ 380	£ 190	€ 570	Major cleaning of irrigation canals
2	Ayios Georghios Kyrenia	295	147	442	Repairs to two recharge dams
3	Kafizes-Lefka	30	~	- 30	Repairs to dis- tribution main -
4	Kalonkhorio Klirou	99	47	146	Repairs to main gate
5	Lefka-Marathasa	10	-	1.0	Repair of blocked outlet pipe
6	Liopetri	17	8	25	Routine mainten- ance
7	Lythrodonta lower dam	100	50	1	Installation of new gallery gate
8	Pera - Pedhi	65	65	130	Repairs to gate, outlet system, and trashrack
9	Petra Atsas lower dam	-	40		Construction of 8" perforated intake pipe.
10	Petra Atsas upper dam	-	40		Installation of new trashrack
11	Trimiklini dam	* 1564	536	1	Reservoir silted up during floods.
				-	Work on opening blocked gallery entrance and
					desilting. Work continuing. £2914 from main- tenance. Vote £650 from floods damages Vote
	Sub-total (ii)	* 2560	€ 1123	£ 3 683	£1910 maintenance vote £ 650 floods vote
	Total (i) + (ii)	1 0142	£ 1123	£12265	*£5548-maintenace vote £4594-flood damages vote

6.4 Management and Operation of Government Dam Projects

- 6 4 1 Each Government dam projectis managed by a dam Management Committee appointed by the Council of Ministers. Each committee is composed of the District Officer, of the District in which the dam is situated, as Chairman, with representatives of the Department of Agriculture, of the Water Development Department and of the beneficiaries as members.
- 6 4.2 During the year 1969 there was a slight improvement in the utilization of water from the dams for irrigation as compared to the previous year.

The gross income from the sale of water (indicating the relative increase in the water utilization) increased by 38%, over that of 1968. However, this increase in utilization:

- (a) is far below the maximum possible or even the satisfactory level of utilization of dam water and
- (b) it is offset by the sharp increase in the maintenance costs necessary for the repairs of the flood damages to the distribution of Polemidhia Dam (£3944).
- 6 4 3 Comparative figures of total Income and Expenditure are given below for the years 1968 and 1969.

	Year		19	68			190	59	
1	Total Income	£	15	363		£	21	241	
2	Operation Expenses	£	3	507		£	5	911	
3	Maintenance Expenses	£		858		3	7	582	
4	Total Expenses (2)+(3)	£	4	365		£	13	493	10
5	Net Income (1)-(4)	£	10	998	× 1	£	7	748	

6.4.4 There are many reasons for the very low utilization of water the most important of which are indicated in the remarks given below regarding each particular project.

i. Argaka-Magounda dam

No distribution system has yet been constructed, because the question of water rights has not yet been settled. Only limited use of the water from the dam is being made through the existing earthern irrigation canals, for the irrigation of mainly early cucumbers, cow-peas etc. Water was drawn from the dam from 20.669 to 31.10.69.

Gross Income	7	£	577
Operation Expenses	€ 250		
Maintenance "	€ 85		
	and the state of the state of		
Total Expenses		£	335
		Berthaden.	
Net Income		E	242

ii. Ayia Marina

Here the distribution system has been completed, and there is a very satisfactory utilization of the water for Irrigation of both early and ordinary vegetables.

At the beginning of the Irrigation Season (5, 2, 69 - 15, 12, 69) the Dam was full at 300 000 cu.m.

Amount of water sold : 279 700 cu.m.

Gross Income

€ 2 351.000

Operation Expenses 2,780,000 Maintenance " 153,000

Total Expenses

933.000

Net Income

€ 1 418,000

Kalopanayiotis dam iii.

Here the distribution scheme as originally designed has been completed. However due to the fact that improved methods of irrigation (hose-basin) are used in this scheme, it is possible to irrigate additional land to that already covered by the existing system, by extending the Distribution System. This is now under study by the appropriate Departments. Up to the end of 1969, 330 donums were land levelled. In 300 donums improved systems of irrigation were installed. Out of these 250 donums have been planted with deciduous trees, compared with 110 donums in 1968.

During the year 250 donums of deciduous trees were irrigated. the trees are young their water requirements are still low.

Amount of water sold in 1969:

27 000 cu.m.

Gross Income

£ 352,185 mils

Operation Expenses

€ 160

Total

£ 160 000 mils

Net Income

€ 192.185

iv. Kiti dam

Only part of the distribution system has been constructed, due to non availability of the funds required, and thus the area that can be irrigated from the dam is restricted.

There are considerable seepage losses, because the dam foundations lie on pervious strata. Although the water lost in this manner, recharges the downstream aquifer, and indirectly benefits the area it would still be possible to increase appreciably the direct utilization for surface irrigation if the stored water is used over a shorter period (i.e. until the end of June) than now when the irrigation period extends until November.

Further the uncertainty of whether the dam will collect any water, inhibits the beneficiaries from cultivating extensive areas which would depend solely on the supply of water from the dam.

During the year 1969 (irrigation period 7.3.69 - 31.12.69) the following crops were irrigated:

Citrus

125 donums (including 45 donums supplemen-

tary irrigation)

Other trees : Artichokes : 8 donums

175 donums (including 10 donums supplemen-

254 donums (including 12 donums supplemen-

tary irrigation)

tary irrigation)

Potatoes Melons

106 donums

112 donums

Other vegetables:

Total

780 donums

The amount of water sold for irrigation was 242 519 cu. meters. At the beginning of the irrigation season the dam was full at 1 610 000 cu. meters

The following losses were either measured or estimated:

Evaporation losses : 331 000 cu.m. (estimated)

Mescellaneous seepage

Losses at the dam 1 121 000 cu, m. (estimated)

Flow through meneou

Chains of wells : 1.084 000 cu.m. (estimated)

Flow through Bekir

Pasha chain of wells : 1.018 000 cu.m. (estimated)

Losses in irrigation

canals : 48 000 cu m. (estimated)

The water flowing in the Meneou chain of wells is fully utilized for irrigation, while the water lost through the seepages recharges the aquifer and is pumped for irrigation.

The flow in the Bekir Pasha Chain of Wells, is partly due to the natural recharge of the aquifer through which the wells are situated, and only partly due to losses from the reservoir.

Total Expenses £ 3 070,000 mils

Thus over this year the expenditure exceeded the income by £ 645.

The maintenance expenditure was particulary high during 1969 because it was necessary to build a concrete retaining wall at the end of the spillway to prevent erosion of valuable property.

v. Mavrokolymbos dam

Here, it is planned to implement land consolidation. Until this is done, it will not be possible to construct the tertiary stage of the distribution system and this necessarily means that the utilization of water from the dam will be very low for a number of years to come.

By the end of 1969 the following parts of the distribution system were completed:

- (a) Main conveyor (canals up to Kissonerga and pipeline up to khlorakas)
- (b) Secondary main branches (pipes) in Kissonerga and Potima.

The dam was full at the beginning of the irrigation season at 2 180 000 cu m.

About 140 donums of vegetables were irrigated in Kissonerga, in addition to the area irrigated at Potima where water was given from the dam as water rights.

Gross Income € 665, 000

Expenses Operation £ 203, 000
Maintenance £ 227, 000

Total £ 430,000

Net Income £ 235,000

vi, Polemidhia dam

Here the distribution system has been completed in 1968. The floods which occurred early in January 1969 damaged part of the main conveyor. This was repaired at a cost of £ 3944.

Operation of the scheme has proved that since the water from the dam is used mainly for supplementary irrigation, the area served by the distribution system must be extended, in order to utilize all the water stored at the dam.

Provision for this extensiom is made in the study already prepared for the distribution system of Yermasoyia dam which will be combined with the Polemidhia distribution system.

During 1969 work has commenced on carrying out additional grouting works. It is expected that when these works are completed the considerable seepage losses observed up to now would be considerably reduced.

One of the reasons of the relatively low utilization of water, is the fact that the rates for the water at 15 mils/m³for trees and 7 mils/m³ for vegetables are regarded as unreasonably high by the beneficiaries. It is anticipated that if the rate for trees is reduced to 10 mils/m³ the utilization of water would increase considerably

It must be noted however that the actual cost of water is 33 mils/m3

Until 6.4.69 the dam was full at 3400 m³;

The irrigation period was from 12.3.69 until 8.12.69.

The area irrigated from the dam was about 2 000 dons, of citrus trees, vines and some vegetables.

At the end of the year there were 480 000 cu, m. in the reservoir, Losses from the reservoir were:

Seepage (approx.)
from 5.4.69 - 31.12.69 : 3 692 000 m³
Evaporation (estimated) 266 000 m³

vii. Pomos dam

Here only part of the subsidiary distribution system has been constructed, and thus only part of the total area commanded can be irrigated at present. It is hoped that in 1970 funds will be made available for the completion of the subsidiary network.

From 1967 up to the end of 1969, 1990 donums have been levelled by the Department of Agriculture. It is expected that the land to be finally levelled will be 2 300 donums at a cost of £50 000.

At the beginning of the Irrigation period (17.2.69 - 15.12.69) the dam was full at 860 000 cum,

During the year about 960 donums, mainly vegetables were irrigated.

The amount of water utilized was

303.700 cu.m.

Gross Income

Operationn £ 620,000

£2,183.500 mils

Expenses : Operationn
Maintenance

€ 285,000

Total

905.000

Net Income

£1 278.500 mils

viii. Y rmasoyia Dam

There was no utilization of water from this dam, due to the fact that the distribution system had not been constructed. Alternative utilization and design studies have been submitted by the Department. The dam was full and overflowing at the end of 1968. Water was released from the dam during the year as compensation for water rights and for recharging the downstream aquifer.

ix. Syngrassi dam

This dam was built primarily for the recharge of the Lapathos aquifer on which the water supply of several villages depends. The dam was completely full during January, 1969, to 1 150 000 m³.

Water for recharge is pumped from the reservoir through a pipeline into abandoned wells and boreholes,

Recharge pumping commenced on the 7th January and stopped on the 11th April 1969 when the reservoir was empty.

The amount of water recharged was 114 400 cu.m. i.e. about one tenth of the water collected in the dam. The remainder was lost mainly by seepage within the reservoir.

It is estimated that out of the total average rise in the level of the Water Table of 4.25 ft. (1.29 m.) observed, 2.9 ft. (0.88 m) may be attributed to the effect of the artificial recharge, while the remainder 1.3 ft. (0.4 m) to the effects of natural replenishment.

The beneficial effects of the recharge operations during the year under review indicate the desirability of extending the recharge over a larger area of the aquifer.

As there is overextraction from the aquifer while recharge is only possible at infrequent intervals, and in view of the large permeability of the reservoir bed, it is advisable to increase the pumping capacity in order to recharge a larger quantity of water in the shorter possible period of time

The expenses for the year 1969 were :

 Operation
 £ 372,700

 Maintenance
 £ 420,318

 Total
 £ 793,018

Summary Data on Operation of Government Dam Projects

No.	Project	Capacity m ³ x10 ⁶	Stored water m ³ x10 ⁶	Water used m3x10 ⁶	Area irrigated donums	Gross Income &	CONTRACTOR AND ADDRESS AND	penditure Maintenance £	Total €	Net Income £	Remarks
1	2	3	4	5	6.	7	8	9	10	11	12
1	Argaka-Nagounda	1,150	1.150	0.0577	300	577	250	85	335	242	Distribution system not yet constructed
2	Ayia Marina	0.300	0,300	0,2797	820	2351	780	153	933	1418	The state of the s
3	Kalopanayiotis	0,390	0.390	0,0270	250	352	160	-	160	192	
4	Kiti	1,610	1,610	0.2430	780	2425	970	2100	3070	- 645	Distribution system incomplete
5	Mavrokolymbos	2,180	2,180	Not avail- able	140	665	203	227	430	235	Distribution system incomplete
6	Polemidhia	3.400	3.400	1,2704	2000	12687	2555	4312	6867	5320	Charles St. Mar. St. Annaber St. St. Annab
7	Pomos	0.860	0,860	0.3037	960	2184	620	285	905	1279	day.
8	Yermasoyia	13.600	13.600	NIL	NIL	NIL	NIL	NIL	NIL	NIL	No Distribution system First impoundment of water 1968-69 season
9	Syngrassi	1,115	1,115	0.114	NIL	NIL	373	420	793	793	Water used for recharge
	TOTALS				5250	21241	5911	7582	13493	7748	

- 5.5 Domestic Water Supply Branch Management of Domestic Water Supplies under the Provisions of Law cap. 350
- 6.5.1 Substantially the activities of this Branch of the Division of Maintenance and Operation during the year under review, were the same as those in 1968. Conspicuous place, however, is taken by the following facts closely connected with the task of the Branch.
 - i. The establishment of a National Committee for corporate membership to International Water Supply Association.
 - ii. The completion of the laying of the main Conveyor of the New Famagusta Water Supply Scheme.
- 6.5.1.2 At the meeting held in the Office of the Director on 18th December 1969 with the participation of all water Authorities in Cyprus, it was decided that a National Committee is established and an Application is Submitted for 'Corporate Membership to International Water Supply Association. The committee is made up of:

Water Development Dept (Chairman)
Ministry of Interior
Water Board of Nicosia
Water Board of Limassol
Water Board of Famagusta
Water Board of Larnaca.

Mr. George Hamalambous, Supt of Works of the Water Development Department was elected as Secretary to the Committee.

- 6.5.1.3 By the end of the year, the laying of the longest and largest water Conveyor in Cyprus was completed. This applies to the main Conveyor of the New Famagusta Water Supply Scheme 24" and 21" of in diemeter. On the occasion, an inauguration Ceremony took place at Phrenaros area on 30.12.69 during which His Excelency the Minister of Agriculture and Natural Resources and the Director of Water Development. Department delivered their appropriate Speeches:
- 6.5.1.4 This Branch Shedule covered:
 - (a) Administration of the Greater Nicosia Scheme
 - (b) Water Supply to Nicosia Suburbs
 - (c) Water Supply to Government residences and Institutions
 - (d) Technical Advice to Water Boards under the Capacity of an official member.
 - (e) Technical Advice to Appropriate Authority regarding parcellation of land into building sites,

6.5.1.5 Administration of Greater Nicosia Scheme

With a view to facilitate amalgamation of the Greater Nicosia Scheme with that of the Nicosia Water Board, this Department Submitted an alternative proposal, like the one adopted for Famagusta providing the sale of water to the Nicosia Water Board in "bulk" at cost price. In this way, Government will keep ownership of the sources and main Conveyors whilst Water Board will undertake the distribution of water within the "area of supply concerned".

6,5,1,6 Water Supply to Nicosia Suburbs

By this heading the "area of supply" of the Greater Nicosia Scheme is defined. It applies to nine Communities around Nicosia Town Municipal Area with a population of appr. 40 000 persons and the New Industrial Area, near Mia Milia village. The highest daily consumption was 9 900 c.m. Considering, however, that the water supply, of the whole Nicosia town and suburbs is commonly faced by the three existing authorities more details with regard to availability and consumption of water, are given under heading "Nicosia Town and Suburbs Water Supply".

During 1969, the distribution system of Greater Nicosia Scheme was extended by 19 450 ft. of 4" pashestos cement pipes, mainly laid on new parcellations, and 392 new house connections were made. By 31 12 1969 the total number of the consumers within the "Area of Supply" of the Greater Nicosia Scheme reached the figure of 8 839

ii. A statement showing expenditure and revenue of the Greater Nicosia Scheme for the year 1969 is given on Appendix

6.5.1.7 Nicosia Town and Suburbs Water Supply

This heading is inserted in this report for the purpose of giving an overall picture of the whole Nicosia Town Water Supply, which, as aforementioned, is faced commonly, by the three Authorities concerned. Due to the rich rainfall in winter 1968 and thanks to Sykhari Adit where a storage of over 60 000 000 gallons could be accommodated, the demand was net satisfactorily. Nevertheless, it should be stated that during Summer, all sources were put into commission at maximum.

i. The total amount of water conveyed from the various sources reached the figure of 7 683 681 c.m. and was distributed as follows:

Greater Nicosia Scheme "Area of supply" 2 419 418 c.m. Nicosia Water Board "Area of supply" 4 082 295 c.m. Nicosia Water Commission (Town within walls) 674 844 c.m.

- ii. The highest daily consumption was 26 979 c.m. or 5 935 380 gallons which equals to appr. 50 gallons per capita against of a population of 120 000 residing in the three areas as above.
- The proposal of extending the boundaries of the Nicosia Water Board in order to include also the old city, so that the execution of water supply and sewerage works may be co-ordinated, has brought the required supplementation of water supply to the level of urgent necessity; within the limits of time for the implementation of these works a quantity of 5 000 c.m. daily will be required in excess of the normal increase in demand. In this direction, although efforts on a short-term basis are in progress yet, in the writer's view, a new scheme on a long-term basis should be planned immediately.

6.5.1.8 Water Supply to Govt Residences and Institutions

In addition to the water supplied for domestic use, Government houses and Institutions are supplied with water for irrigation by a separate system. The sources of this service consist of a number of wells and boreholes situated within the inhabitated area of Nicosia. The expenditure for such supply is wholly borne by Government During 1969, without any major improvements to the system an unlimited regular supply could be maintained.

6.5.1.9 Technical advice to Water Boards

Under the capacity as an official member to the four existing Water Boards, this Branch represented the Department and participated ganerally in all activities of these Boards, particularly in technical matters.

i Nicosia Water Board :

Its water supply position has been prescribed under heading "Nicosia Town and Suburbs Water Supply".

ii. Limassol Water Board :

A regular supply could be maintained through existing sources which could safely yield 3,5 m.g d. against a maximum daily consumption of 14 702 c.m. for the purpose of better utilization of the existing pipeline, conveying water from the springs the flow of which diminishes during summer, two boreholes were drilled on Kourris river with the object of connecting these to the said pipeline. By this scheme an additional quantity of 320,000 gallons daily is made available.

iii. Famagusta Water Board :

Restrictions were again imposed during summer due to shortage of water. In an effort to avoid this unpleasant happening in 1970 the Water Development Department could succeed, in rather short time the laying of the main conveyor of the new Famagusta Scheme and water at the rate of over 1.0 m.g. daily could be provided at Phrenaros by the end of the year. Regarding the construction of this scheme, it is expected that a full description would be given by the Division Concerned.

iv. Larnaca Water Board:

Existing sources could suffice maximum demand for this town without the operation of the Alethrico borehole. In view of this even the commection of the Anglissidhes borehole was not materialized. The maximum daily demand reached the figure of 5 175 c.m.

Facts about Water Boards of Nicosia, Limassol, Famagusta and Larnaca are given herebelow under respective headings

Revenue and Expenditure Account of Greater Nicosia Scheme for the year 1969

Expenditure		Revenue
(a) Pumping Charges (b) Maintenance charges (c) Collection fees	216 352.111 3 757.150 16 820.232	(a) Sale of water £145 194.430 (b) Connection fees 1 230.000 (c) Usage of pipelines 5 268.103 (d) Other revenue 11 558.273
Total	£36 929, 493	Total £163 250 806
(d) Administration (e) Amortisation	4 000 000 37 590 000	
Grand total	£78 519 .493	Profit for the year 84 731.313

Notes: An approximate amount of £20 000 being value of water supplied to Turks could not be collected due to abnormal situation. This brings the total amount owned by Turks since 1964 to approx. £140 000.

VII. DIVISION OF SMALL PROJECTS PLANNING

BA

P. Pantelides (Supt. of Works)
Head of Division

7.1 Introduction

This Division is dealing with the design and planning of all contributory irrigation and water supply projects which are normally financed by Government through the Development Programme.

The preparation of these schemes call for a wide and varied knowledge of local conditions and practical experience in the solution of technical problems, which are encountered locally and are bound up with traditional methods of the island's water supply and irrigation development.

7. L.T. One Senior Inspector of Works is in charge of the preparation of irrigation schemes, including recharge, river-training and antiflood works, and one Senior Inspector of the rural water supply projects. Four technical teams each consisting of one inspector and one technical assistant are operating from Head Quarters, for field surveys and the collection of data, in four combined districts of the island.

7.1.2 Remuests for the preparation of schemes are sent through the District District Officers and schemes are in return forwarded through District Officers for presentation to the respective Irrigation Divisions or Communal Authorities, Budgetary provisions are planned at sub-ministerial Level by the Planning Bureau of the Ministry of Finance, Budget allocations are not always sufficient to cover all schemes which are ready for implementation at the beginning of the fiscal year and a selective method of priorities is being followed which, nevertheless, leaves an outstanding demand for more work.

MARTEDY priority is given to works with a higher factor of benefits,

For Water Supply Schemes the main criterion is the rate of supply schemes the main criterion is the rate of supply such olds in accordance with optimum consumption and substance in Cyprus have a under rising standards of villages in Cyprus have a piped water supply system distributed either through public fountains or from house-to-house. At the end of 196,0 of the rural poputox villages 360 or 57%, representing 78,6% of the rural poputation had a house-to-house water supply, (see table I on page 155)

Table I - Department of Water Development - Number and percentage of villages with piped water supply 1969

	Satisfactory Piped supply								Unsatisfactory piped supply							No piped supply			Total Total			
		Village -house	es with		Villages with fountains				Villages with house-to-house fountains							vil-	popu- lation					
	No.	%	Popul.	%	No.	%	Popul.	%	No	%	Popul.	%	No.	%	Popul.	%	No.	%	Pop.	%		
Nicosią	106	59.55	133806	84.24	55	30,90	17893	11.26	1	0.56	717	0.45	16	8,99	6439	4.05	14				178	158855
Kyrenia	26	55.32	19870	72.21	12	25, 53	2553	9, 28	1	2.13	3496	12.71	8	17.02	1598	5.80	-	-	-	-	47	27517
Famagusta	61	62.24	59347	74.54	19	19.39	5983	7.52	2	2:04	1893	2.38	16	16.33	12392	15.56		-	-	-	98	79615
Limassol	77	67.54	51098	80,20	30	26.32	7628	11.97	-	-	-	-	7	6.14	4987	7.83	-	-	-	-	-114	63713
Paphos	55	41.67	28397	57.86	77	58.33	20679	42.14	-	-	-	-	-	-	-	-	-	-	-	-	132	49076
Larnaca	29	49.15	26987	69.49	19	32.20	6324	16, 28	2	3.39	2630	6.77	9	15.26	2895	7. 46		7	-	-	59	3 8836
Total	354	56.37	319505	76.51	212	33.76	61060	14.62	6	0.95	8736	2.09	56	8.92	28311	6. 78	-	-	-	-	628	417612

7.2 Minor Irrigation Schemes:

At the end of 1969 a list of minor irrigation schemes which were ready for implementation was proposed by the Water Development Department for inclusion in the 1970 Development Budget. Out of this list a total number of 42 schemes valued at £192 650 was in fact approved by Government and included in the 1970 Development Estimates for implementation.

A list of minor irrigation schemes which were ready in 1969 but not budgeted for implementation is given on Table II, page 157.

A list of schemes which was prepared in a preliminary form in 1969 and forwarded for further investigation to the Agricultural Department through the District Agricultural Officers is given on Table III, page 163.

It should be noted that according to recent procedure laid down by the Director-General Ministry of Agriculture and Natural Resources all proposals for minor irrigation works are examined by the Department of Agriculture with a view to ascertaining the economic feasibility of each particular scheme, and assesing the need for further agricultural extension works for the most profitable use of irrigation water; for this purpose a Committee has been established towards the end of 1969 for co-ordinating the activities of this Division with other Agricultural Services.

Table II - List of Small Irrigation Schemes (ready for construction at the end of 1969 and not included in the 1970 Dev. Estimates)

No.	W.D.D. Ref.	Village	Division or Association	Locality	Nature of Proposed Works	Estimated cost &	Village contribution	Remarks
1	105/1963	Pera-Politiko	Division	Pedicos Riv.	Dive sion Groyne & intake channel for flood irrigation	4,800	1/5	450 don. seasonal Revised 1970
2	36/42	Ergates	Association	Kourtouji	Regrading & Lining of tunnel & general improvements	7 700	48%	190 don. Winter 266 don. Spring 93 don. Perennial Revised 1970
3	127/40/103	Lagoudera	Association	Affita .	Irrigation Tank & Distr. Channels & Pipes	850	44%	10 don, Perennial 3 don, Seasonal Revised 1970
4	42/1948	Apliki	Association	Kalogyros Tourkou	Tank & Pipes	2 900		31 don, Perennial 9 don, Seasonal Revised 1970
5	72/1963	Pendayia	Association	Kalokerinon Ne r on	Lining of canala	9. 900 .		143 don. Perennial 465 don. Seasonal Revised 1970
6	103/44/II	Xyliatos	Division	Ay Kyriakos	Concrete conveyor canal	600	1/5	10 don. Seasonal

C/F € 26 750

Table II (contd)

Ser. No.		Village	Division or Association	Locality	Nature of Proposed Works	Estimated cost	Village Contribution	Remarks
7	41/39	Katokopia	Association	Ktirka	Lining of canals	€26 750 9 200	50%	300 don. Perennial Revised 1970
8	57/41/II	Dhali	Division	Near village	Lining of conals	19 000	-	535 don. Perennial 317 don. Seasonal
9	127/40/98/iv	Kalopanayiotis	Division		Distribution Works	9 720	1/3	133 don. Perennial
10	39/44	Vyzakia	Division	-	Lining of canals	11 200	1/3	140 don. Seasonal
11	63/52	Moniko-Akaki	Division	Afxenti- Riatikon	Lining of canals	21 500	1/4	4 000 don, Winter 500 don, Spring

Total £97 370

List of Small Irrigation Schemes (ready for construction at the end of 1969 and not included in the 1970 Dev. Estimates)
Limassol District

Ser No.	W.D.D. Rof.	Village	Division or Association	Locality	Nature of Proposed Works	Estimated cost	Village contribution	Remarks
1	127/40/49/54 127/40/36	Kyperounda i. Kardama- Solomidhes ii. Frakti- Postani	Association Association	K. Solomidhes Frakti	Excav. of Spring & distr. works	2 700 1 750	50% -	14½ don. perennial 13½ don. seasonal Revised 1969 7 don. perennial 8 don. seasonal Revised 1970
	127/40/49/55	iii, Livadhin- tis-Mossis	Association	Livedhin	Irrig. Tank & Dist Pipes	1 650	44%	22 don. perennial 18 don. seasonal Revised 1970
	127/40/49/22	iv. Klima	Association	Klima	do	1 350	40%	10 don. perennial 5 don. seasonal Revised 1969
	127/40/49/48	v. Appis	Association	Appis	Distribution Works	800		12 don. perennial Revised 1970
	127/40/49/34	vi. P i yi Dhymon	Association	P. Dhymon	Distribution Pipes	1 500	40%	20 don. perennial Rovised 1969
	127/40/49/II	vii, Dhalia	Division	Dhalia	Irrig, Tank & Distr, Pipes	900	1/3	12 don, perennial
	127/40/49/47	viii. Khalospi- tia	Association	Khalospitia	do	1 800	-	15 don. perennial Revised 1970
12 - 1 m	40/49/11	ix. Vassiliko	Association	Vassáliko	Distribution pipes	620	40%	9 don. perennial 5 don. seasonal Revised 1970

159.

Limassol District (contd.)

		the state of the s					
W.D.D. Ref.	Village	Division or Association	Locality	Nature of Fr oposed Works	Estimated cost	Village Contribution	Remarks
127/40/134/2	/2 Pelendria	Association	Nikomitis	Distribution Pipes	B/F 13 070 800	40%	15 don. perennial Revised 1970
-do-	-do-		Sarakinos	do	630	1/3	17 don. perennial Revised 1970
61/42	Silikou	Division	Lavrania	Lining of channels & Gen. improvements	3 460	1/3	73 don. perennial Revised 1970
127/40/23	Omodhos	Division	Pighadi	Irrig. Tank & Distr. Pipes	1.350	1/3	7 don. perennial 8 don. seasonal Revised 1970
127/40/52/111	III Ay Ioannis (Agrou)	Division	Angoulos Dhipotamia	Distribution channels	1 160	1/3	12 don. perennial Revised 1970
-do-	-do-	Association	Kephalovry- sos	Distribution works	1.700	42 %	16 don. perennial 9 don. seasonal Revised 1970
42/43/III	Phini	Division	Dhimma tou Mylou	Distribution works	11 300	1/3	371 don. perennial Revised 1969
-do-	-do-	-do-	Ambelaki	Irrig, tank & Distr, works	5. 000	1/3	28 don. perennial Revised 1969
127/40/165/2	/2 Tris elies	Division	Milarga	Extension Distr.	3 750	1/3	50 don. perennial Revised 1970
-do-	-do-	-do-	Drakondas	do	7 . 200	1/3	180 don. perennial Revised 1969
43 /42 /II	Kiloni	Division	Asomatos Scotini Ay Mavri etc.,	Distribution works	8 650	1/3	150 don. perennial Revised 1970
	-do-	-do-	-dodo-	-dodo- Drakondas 43/42/II Kilani Division Asomatos Scotini Ay Mavri	-do- do- Drakondas Works -do- Drakondas Jordo- 43/42/II Kilani Division Asomatos Scotini Ay Mavri	-dodo- Drakondas Worksdo- 7.200 43/42/II Kilani Division Asomatos Distribution works 8 650 Scotini Ay Mavri	-do-

C/F €58 070

Limassol District (contd,)

Ser.	W.D.D. Ref.	Village	Division or Association	Locality	Nature of Proposed Works	Estimated cost	Village Contribution	Remarks
9	127/40/59/II	Louvaras		Tsoukalas	Irrig. Tank & Distr. pipes	⊡∕ ⊒58 070 800		6 don. perennial 4 don. seasonal Revised 1970
	-do-	-do	Division	Kato per- volia	do	750	1/3	7 don. perennial 5 don. seasonal Revised 1969.
10	1.27/40/22	Dhymes		Hji Pelen- drou	Distribution works	1 300		16 don, perennial Revised 1970
11	45/44/2	Pyrgos	Division	Alavrovrysi	do	5 700	1/4	80 don. seasonal Revised 1970
	-do-	-do-	-do-	Dhimma-tis- Rigenas	āo	4 600	1/4	300 don, seasonal Revised 1970
12	127/40/99	Agros	Division	Pano Taliou	Distribution works	1.560	1/3	11 don. perennial 8 don. seasonal
13	91/45	Moniatils	Division	-	do	5.300	1/3	Revised 1969 134 don. perennial 16 don. seasonal
						Comparison of the Comparison o		Revised 1969

Total £ 78 080

- 161

List of Small Irrigation Schemes (ready for construction at the end of 1969 and not included in the 1970 Dev. Estimates)
Paphos District

W.D.D. Ref.	Village	Division . or Association	Locality	Nature of Proposed Works	Estimated cost	Village contribution	Remarks
20/42 127/40/115/ii	Kritou-Terra	Division Division	Kephalovrysos Kato V ry si	Composite channel & Distr. system Distribution pipes	9.000	1/3	88 don. perennial 162 don. seasonal Revised 1970 4 don. Perennial 11 don. seasonal
65/62	Khoulou	Division	Kartavines	Pumping Scheme Total	4 000	1/3	Revised 1970 30 don. perennial 18 don. seasonal Revised 1970
nagusta Distric	t Marathovou- nos Pyrga	Division	Neochoritika Merradhes	Diversion weir & earth channels	3 000 3 000	1/5	500 don, Winter Revised 1969
	Ref. 20/42 127/40/115/ii 65/62	Ref. Village 20/42 Kritou-Terra 127/40/115/ii Statos 65/62 Khoulou agusta District 143/39/ii Marathovou- nos	W.D.D. Ref. Village or Association 20/42 Kritou-Terra Division 127/40/115/ii Statos Division 65/62 Khoulou Division agusta District 143/39/ii Marathovou- nos Division	Ref. Village or Association 20/42 Kritou-Terra Division Kephalovrysos 127/40/115/ii Statos Division Kato Vrysi 65/62 Khoulou Division Kartavines 143/39/ii Marathovounos Division Neochoritika	Ref. Village or Association Locality Nature of Proposed Works 20/42 Kritou-Terra Division Kephalovrysos Composite channel & Distr. system 127/40/115/ii Statos Division Kato Vrysi Distribution pipes 65/62 Khoulou Division Kartavines Pumping Scheme Total agusta District 143/39/ii Marathovounos Division Neochoritika Diversion weir &	Ref. Village or Association Locality Nature of Proposed Cost & Co	Ref. Village or Association Locality Nature of Proposed Cost Contribution 20/42 Kritou-Terra Division Kephalovrysos Composite channel & 9.000 1/3 127/40/115/ii Statos Division Kato Vrysi Distribution pipes 1 200 1/3 65/62 Khoulou Division Kartavines Pumping Scheme 4 000 1/3 Total 14 000 143/39/ii Marathovounos Pyrga Division Neochoritika Diversion weir & 3 000 1/5 Ref. Nature of Proposed Cost Contribution 1/3

Grand Total = € 192 **4**50

102

Table III - List of Small Irrigation Schemes Submitted to District Agricultural Officers for Study.

No 1	Village A. Nicosia District	Nature of Proposed Works	Remarks
1	A. Nicosia District		
1			- 144
	Kalochorio (Kapouti) "Domadona" Irrig Assoc	Improvement of distr. Works	Existing Irrig Works
2 1	Klirou "Laoura" Irrig. Assoc.	Improvement of distr.	Existing Irrig. Works
3	Akaki "Kamena" Irrig Division	Consolidation of Intake Works	Existing Irrig, Works
4	Dhali "Hji Stavrinos" Irrig. Assoc.	Lining of canals	Existing Irrig. Works
5 1	Exometochi	Pumping Scheme from B/Hs	New scheme
1	Ay, Yeorghios (Soleas) "Petrasis" Irrig. Division	Lining of canals	Existing Irrig. Works
7 1	Karavostasi	Pumping Scheme & Distr. Works	
8 1	Pera	Lining of canals	(Spring & Summer Water)
9 1	Korakou	Lining of canals	Existing Irrig. Works
10 1	Linou	Lining of canals	Existing Irrig Works
11 1	Phlasou	Lining of canals	Existing Irrig, Works
12 1	Lakatamia Irrig Ass.	Lining of canals	Existing Irrig Works
	Limassol District		
1 1	Kyperounda	Storage reservoir & Dist Works	Note: "Kyperounda" Scheme has been pre- pared in connection with a Pilot Project for Development on the Pitsilia area.
7 3	Lower Kourris Irrig. Works	Consolidation of In- take Works & Lining of canals	
I	B. Famagusta District		
1 1	Liopetri	Pumping scheme from dam	Existing dam. (New scheme).
2	Angastina	Pumping scheme from B/H	New scheme
1 1	Famagusta-Dherinia (Irrig.Division)	Pumping scheme and pipelines	Extension of existing Works

-			
No.	Village	Nature of Proposed Works	Remarks
	C. Paphos District	. The same and the same	
1	Mesakhorio "Livadhia"	Storage Tank & Distr. Works	Existing Irrig. Works
2	Pano Panayia "Vrysi"	Improvement of Spring & Distr. Works	Existing Irrig, Works
: 3	Goudhi-Kholi	Pumping scheme from B/Hs	New scheme
4	Polis "Djerapia" Irrig Division	Pumping scheme from 2 B/Hs & Distr. Works	Existing Irrig. Works Existing Irrig. Works
5	Miliou	Distribution Works	Existing Irrig. Works
6	Nata "Dhiala"	Storage tank & Distr. Works	Existing Irrig. Works
	D. Larnaca District		rest grave self-
1	Athienou "Marmarika" or "Makrivounia" Irrig Division	Pumping scheme from B/H	Additional source to Existing Pumping Works
	Athienou "Athanasi Water" Irrig, Assoc.	Pumping scheme from B/H	Additional source to Existing Pumping Works.

7.3 Recharge and River Training

A number of schemes were in the course of preparation during the year under review but unfortunately none of these was ready in time for inclusion in the Development Budget for 1970. Schemes which were ready for submission to District Officers at the end of 1969 are the following:

- 1. Ayios Yeorghios (K/nia)
- 2. Thermia
- 3. Kazaphani
- 4. Vasilia
- 5 Ay Epiktitos
- 6. Karakoumi

Larger Recharge Works dealt with during the year under review are breefly discribed herebelow:

7 3.1 Famagusta - Dherinia Recharge Works

In the winter 1968-69 this project has operated at maximum capacity. A volume of 1000 x 10⁶ gallons of water was impounded in the Fresh Water Lake and Ayios Loukas Lake, and used for recharge and /or surface irrigation in the area of the Division. It has been observed that conditions of salinity which was the main set-back in this project have considerably improved because of better control at the intakes and of natural desalting of the bed of the Fresh Water Lake.

The beneficiaries were as usual very anxious to distribute the water for irrigation as quickly as possible to practically all the citrus included in the Division, but this has not been possible because of the lack of a complete and overall distribution system. It is noteworthy that the scheme was designed originally for recharge purposes only. On the request of the Division Committee an extension scheme for surface irrigation on the higher grounds at Sphaghion - Dherinia and further Northeast of Ay. Loukas Lake has been designed and sent for consideration by the Department of Agriculture.

7.3.2 Morphou Recharge Project

The object of this Project is twofold:

- (a) To provide safety measures against imminent sea-water pollution in the coastal area of Morphou, by reducing local pumpage,
- (b) To save irrigation water by means of water-tight conveyor systems in the whole aquiferous area of Western Messaoria. (Morphou Plain).

The works involved are distinguished in 3 main categories:

- (a) The provision of alternative new boreholes further inland for supply to farms situated in the danger coastal zone,
- (b) The construction of proper and appropriate works for
- artificial recharge,

 (c) To line earth canals used for conveyance of water from boreholes to citrus farms. A provision of £70 000 in the Prastic—Nikitas area and £48 000 in the Morphou (Teratsia) Division was proposed for budgeting at the end of 1969 for continued implementation of the project in 1970. In Co-operation with the Water Use Section of the Department of Agriculture this Division has been occupied during the last months of 1969 in the preparation of a regional master plan postulating pipe distribution network to organised irrigation divisions for efficient irrigation farm practices in the whole of Western Messacria. The preparation of this Project which is planned for staged implementation and financed by loan from the International Bank was continuing at the end of 1969.

7.3.3 Kouklia Reservoir Irrigation & Recharge Scheme

This project comprises the use of part of the water impounded in the Kouklia Reservoir during the winter season for irrigation and artificial recharge by pumping to the areas of Kouklia, Kondea and Kalopsidha, where the aquifer is rapidly depleted from overpumping.

The project is divided into two phases. The first phase, which has been been proposed for implementation in 1970, consists of pumping installations at Kouklia Reservoir, a main conveyor pipeline to Kouklia and Kondea areas and a distribution system within these areas to serve the citrus plantations well as for recharge purposes.

The second phase, proposed for 1971, consists of pumping installations at Kouklia Reservoir, a conveyor pipeline to Kalopsidha area, and a distribution system within the area for surface irrigation of citrus and other plantations.

7.3.4 River Training and Antiflood Works

At the beginning of 1969 the Division has dealt with damages caused by floods to Irrigation and Water Supply systems throughout the island. A total of nearly 100 individual Water Supply and/or Irr. schemes were examined and reports with estimates for repairs were forwarded to District Officers.

A River Training Scheme on the lower Serrachis in the Syrianochori area, estimated at £30,000 was prepared in detail and smaller schemes at Yermasoyi (supplementary River Training Works), Nikoklia of Paphos and Kelokedhara were prepared and submitted.

7.4 Village Domestic Water Supply Schemes

A list of schemes ready for construction at the end of 1969 are shown on Table IV at a total estimated cost of £669,199. Three typical schemes are described in very brief detail here under:

(a) Sina Oros - Tembria - Evrykhou Regional Supplementary Water Supply Scheme

A new source for supplementary supply, "Handares" spring, has been traced in the area of Troodos. The prepared scheme involves the laying of 34,500 ft. of main pipeline, additional storage tanks and house to house distribution system, at a total estimated cost of £37,300.

(b) Vizakia - Potami Supplementary pumping scheme

This is a combined scheme from a new borehole situated in the area of Potami village. The pumping scheme involves also the construction of additional storage tanks and house to house service in both villages. The total estimated cost of the scheme is £26,000.

(c) Ypsonas - Pano and Kato Polemidhia Regional Supplementary Pumping Scheme

The rapid development of these villages necessitated the drilling cf a new borehole, in the Kouris river gravels at a yield of 9,000 g.p.h. in order to meet their increasing domestic water requirements.

The new scheme also involves the construction of additional storage tanks and extentions of the distribution systems covering on the development areas of these villages. The total estimated cost is £60,800.

Table IV - Village Domestic Water Supply Schemes Ready for Construction at the end of 1969 (including schemes approved for execution

		70	in	1970)) .
ALT CORTS	No KTTTOONT C	Diatriot		-/-/	. 0

licosia	& Kyrenia District in 1	1970).	·
Ser. No.	Village	Nature of Scheme	Estimated cost
1	Alona & Platanistassa	Additional Supply	49 000
2 3	Kakopetria	46. 48	19 000
3	Xeri	Supply of Electricity	
		& Motor	1 362
4	Petra	Installation of motor	
	Yes	& additional storage	
	D 11 1	tank	6 025
5	Pedhoulas	Improvement of springs	4,500
6	Yerakies	New St/tank & House to	2,700
7	Simo Omas)	house	
1	Sina Oros)	Additional supply &	27 200
	Tembria (house to house	37 300
8	Evrykhou) Malounda	New St/tank & house	1 600
	Marounda	to house	1 000
9	Ayios Amvrosios)	Supply of Floothicity	2 204
10	Kharcha (Supply of Electricity	2, 204
11	Karakoumi	Add. supply & house to	6.622
		house	0.022
12	Kalogrea	Add. supply & house to	13 200
		house	
13	Gourri	House to house	1.900
14	Pyroi	House to house	2,100
15	Apliki	House to house	1 750
16	Sarandi	Improvement & house	0.500
17	Varishia	to house House to house	2,500
18	Varishia Vroishia	Improvement & house	2 600
TO.	VIOIBIIIA	to house	2 700
19	Pharmakas	Improvement&house	
19	Harmanas	to house	3, 200
20	Ay Marina (Xyl.)	Improvement & house	4
	(-0-0)	to house	6 900
21	Kaliana	Improvement & house	0.75
1		to house	2 700
22	Mammari	Extentions to the	
1		distribution	520
23	Pygenia	Additional supply &	26 000
1		house to house	26,000
24	Potami	Additional supply &	9 500
		house to house	
25	Pahyammos	House to house	3 300
26	Katokopia	Extentions	550
27	Peristeronari	House to house	1 300
28	Xyliatos	House to house	1.900
29	Phylia)	Installation of motor	400
	Massari (Company of the Control of the Contro

Nicosia & Kyrenia District (contd.)

Ser. No.	Village	Nature of Scheme	Estimated cost
			B/F 213 333
30 31 32 33 34	Astromeritis Ay. Epiktitos Palekythro Katydhata Vyzakia Potami	Extentions " " " " House to house Additional supply & house to house	650 300 440 4 100 26,000
35	Kannavia	Improvement & house	3 300
36 37	Karavostassi Motidhes	Improvements New scheme & house to house	3, 200 2, 800
38	Kondemenos	Replacement of the main pipeline & Improvements	a 5, 250
39 40 41	Akaki Kormakitis Karpa shi a	Improvements Improvements Extentions	1 350 1 200 250
42 43	Kythrea Ay Goorghios (Kyr)	19	860 700
44 45 46	Ay Marina (Skyl.) Livera Sha	Improvements New St/tank & house to	470 500
37	Nissou	house Extentions	3 300 850
		Tota	1 278 853

Famagusta District

Ser. No		Nature of Scheme	Estimated cost
1.	Dherinia	Additional supply	1.900
2	Vatili)		
1	Strongylos (
- 1	Arsos)	Additional supply	96 750
1	Tremetoushia(
	Melousha)		
3	Vitsadha	House to house	3,500
4	Trypimeni	Improvements	1 100
4 5 6	Ay. Andronikos	House to house	7.200
6	Yialousa	New storage tanks	2.600
7	Yialousa	Improvements to Moni spring	1,900
8	Kondea	House to house	9 000
9	Korovia regional	Improvements	3,600
1	scheme		
10	Ayios Serghios	Extentions	800
11 }	Rizokarpasso	Improvements	700
12	Engomi	Extentions	2 000
13	Marathovounos	Extentions	910

Total 131 960

Limassol District

Ser.	Village	Nature of Scheme	Estimated cost
1	Potamos tis Yermasoyias	New scheme	34,000
2	Paleomylos	House to house	2 000
3	Anoyira	House to house	5 400
4	Phassoula	House to house	5.300
3 4 5 6	Pyrgos	New storage tank	800
6	Yerovasa-Trozena	Improvements	300
7	Ypsonas)		
	Pano Polemidhia (Additional supply	60.800
	Koto Polemidhia)		
8	Souni-Zanadja	New scheme	4 000
9	Sykopetra	Improvements & house	
1		to house	2 800
10	Pendakomo	Additional supply &	11,900
		house to house	11,,000
11	Prastio (Evdimou)	Improvements & house	3 300
-		to house	
12	Ay, Demetrios	Improvements & house	3 900
1	The	to house	
13	Phini	Improvements & house	5, 000
14	Vouls	to house	
14	Kouka .	Additional supply & house to house	1 100
15	Phinikaria	House to house	1 200
16	Paramytha	House to house	1.500
17	Apsiou	Improvements	300
18	Kilani	Improvements	400
19	Ay Amvrosios	House to house	2 900
20	Ay Constantinos	House to house	1 600
21	Yerasa	House to house	1 600
١ا	and the standard the standard and a standard the standard	M-4-3	-

Total 150 100

Paphos District

Ser No.	Village '	Nature of Scheme	Estimated cost
No. 1 2 3 4 5 6 7 8 9 10 11 12 13	Nata Kallepia) Letymbou (Pitargou) Emba Kritou Terra Tsadha Peristerona Ay. Nicolaos Episkopi Ay. Ioannis Lemona Magounda Akoursos Annadhiou Kilinia	Replacement of the engine Replacement of the main pipeline House to house Timprovements & house to house Improvements & house to house Improvements	410 6 000 8 100 2 300 4 000 2 300 3 200 5 600 2 900 1 800 700 2 200
15	Kedhares Loukrounou	House to house	3 350 350

Paphos District (contd.)

Ser. No.	Village	Nature of Scheme	Estimated cost
17 18 19 20 21 22 23 24 25 26 27 28 29	Pretori Stavrokonnou Dhrymou Trakhypedhoula Skoulli Akhelia Kelokedhara Steni Mesa Khorio Kelokedhara P. Panayia Paliambela Pano Arodhes	Improvements Additional supply House to house House to house House to house House to house Improvements Improvements House to house Water to Police Station Replacement of the main pipeline Improvements House to house	B/F 45 210 720 1 000 4 100 1 800 1 400 1 200 340 100 3 000 170 850 1 440 5 200

Total 66 530

Larnaca District

Ser. No.	Village	Nature of Scheme	Estimated cost
1	Alethriko	Additional supply & house to house	5 106
2	Aradhippou	Improvements	5 400
3	Ora	House to house	1 750
4	Alaminos	House to house	1 200
5	Aradhippou	Extentions	16 500
6	Psevdhas	Additional supply &	
1		house to house	7 100
7	Melini	House to house	3 500
8	Ormidhia	Extentions	1 200
		CALLED THE SECTION OF STREET,	Total 41 756

Total 41.756

Summary

1.	Nicosia & Kyrenia	£ 278,853
2.	Famagusta	€ 131,960
3.	Limassol	€ 150,100
4.	Paphos	€ 66,530
5.	Larnaca	€ 41 756
	Total	£ 669,199

Domestic Water Supply Schemes approved for execution in 1970

Nicosia & Kyrenia	€ 109,713
Famagusta	13,300
Limassol	109,450
Paphos	16,810
Larnaca	13,456